

Village of Hazel Crest Initial Lead Service Line Replacement Plan

REL Project 21-R0380 April 15, 2024



Table of Contents

1.0	Overview1											
	1.1	Introduction	1									
2.0	Backgı	round Information	1									
	2.1	Location	1									
	2.2	Community Water Supply (CWS)	1									
3.0	Lead S	Service Line Inventory (LSLI)	1									
	3.1	Summary	1									
	3.2	Previous Replacements	2									
4.0	Fundin	Funding Considerations										
	4.1	Federal & State Funding Sources	3									
	4.1.1	IEPA State Revolving Fund (SRF)	3									
	4.1.2	Illinois Department of Commerce and Economic Opportunity (DCEO) Grant	3									
	4.1.3	HUD Community Development Block (CDB) Grant	4									
	4.1.4	Congressional Discretionary Funding	4									
	4.1.5	United States Environmental Protection Agency (USEPA) Community Change Grants	4									
	4.2	Revenue-Generating Funding Sources	4									
	4.2.1	Increased Local Sales Tax	4									
	4.2.2	Resident Cost Sharing	5									
	4.2.3	Water Rate Increase	5									
	4.2.4	Increase of Other Tax Sources	5									
	4.3	Potential Funding	5									
	4.4	Financial Plan	5									
5.0	Prioritization											
	5.1	Risk Factors	5									
	5.2	Prioritization Factors by Vermont Department of Environmental Conservation	6									
	5.3	Emergency Work-related Lead Service Line Replacement (EW-LSLR)	7									
6.0	Lead Service Line Replacement (LSLR)											
	6.1	Scope of LSLR	7									
	6.2	Replacement Methods	7									
	6.3	Completed LSLR	9									
7.0	Workfo	orce Development	9									
8.0	Reside	ent Communication and Outreach	10									



Appendices

Appendix 1	Complete Lead Service Line Inventor
Appendix 2	Building Age Map
Appendix 3	Water Rates
Appendix 4	LSLR Details
Appendix 5	Lead Service Line Replacement Outreach Materials



Hazel Crest

1.0 Overview

1.1 Introduction

The Lead Service Line Replacement and Notification Act (Act), State of Illinois Public Act 102-0613, went into effect on January 1, 2022. This Act required that every owner or operator of a community water supply (CWS) that has known or suspected lead service lines (LSLs) create a plan to replace each lead and galvanized service line (if connected downstream of lead piping); submit that initial plan to the Illinois Environmental Protection Agency (Agency) by April 15th, 2024; submit by April 15th of each year after 2024 until 2027 an updated lead service line replacement plan to the Agency; and submit by April 15th, 2027 a final lead service line replacement plan to the Agency. The Act also requires that the plan is posted on the community water supply's website.

The Act also requires that the plan is posted on the community water supply's website. This Plan will be available on the Village's website until April 15, 2025, at which time it will be replaced with an updated Plan.

The Village of Hazel Crest has prepared an initial Lead Service Line Replacement Plan (Plan) in compliance with the Act and its requirements. The Plan includes the name and identification number of the CWS; an inventory of the total service lines, known and suspected LSLs, and LSLs that have been replaced since 2020; a proposed replacement schedule; a cost analysis with financing options; a prioritization plan; community outreach measures; and workforce development measures.

2.0 Background Information

2.1 Location

The Village of Hazel Crest is located in Cook County in northeastern Illinois approximately 25 miles south of downtown Chicago in Cook County, IL. The Village is bounded by Markham to the north, Harvey and East Hazel Crest to the east, Homewood to the south, and Country Club Hills to the west. The Village corporate boundaries encompass an area of approximately 3.42 square miles.

2.2 Community Water Supply (CWS)

The Community Water Supply (CWS) is named Hazel Crest and is IEPA Water System No. IL0311170. The CWS serves a population of 13,098 and has 5,449 service connections as reported to the IEPA and posted to Illinois.gov under the Illinois Drinking Water Watch.

The CWS takes ownership of the service line extending from the water main to the water shut-off valve or Buffalo Box (b-box)/curb stop while the property owner takes ownership of the service line from the water shut-off valve or Buffalo Box (b-box)/curb stop according to the City's Code of Ordinances, listed in Appendix 1.

3.0 Lead Service Line Inventory (LSLI)

3.1 Summary

The definitions of water service line materials in the CWS's inventory adheres to the definitions provided by the Illinois EPA. These definitions are outlined in the table below.

Service Line Material
Copper – No Lead Solder (C)
Galvanized Requiring Replacement (GRR)
Lead (L)
Cast/Ductile Iron (0)
Unknown (U)
Unknown Not Lead (UNL)



The CWS has made ongoing efforts to complete its inventory. These efforts include those listed below: reviewing resident surveys, water meter replacement records, a property's building age, exploratory excavations at targeted locations, visual inspection of interior service lines, and predictive modeling for properties without known material type.

- **Building Age:** For those buildings constructed after 1988, service lines are assumed to be non-lead on both the public and private sides.
- Historical Records: Where available, historical records were used to identify service line material. Historical records
 could include water meter replacement records, water main replacement records, water main tapping cards, water
 meter cards, permit records, and documentation from maintenance and repairs.
- **Visual Identification:** The CWS staff recorded service line material when entering private property.
- Resident-Provided Photos: The CWS distributed a survey in which residents could provide photos of their service line. A sample survey mailer is included in Appendix 6. Trained staff identify the service line material based on the photos and the photo and material are recorded and saved on the CWS GIS.
- Exploratory Excavations: Very few records contain information on the public-side service line material. A contractor excavated in the parkway to determine public-side material at select locations to determine lead density throughout the service area.
- Predictive Modeling: Those addresses for which there are no historical records or survey responses to verify the
 private side of the material and are within the time period in which lead services were installed were included in a
 machine learning predictive model that correlates service line material to building characteristics. Any addresses
 that have a greater than 50% chance of having a lead service is considered suspected lead on the inventory
 spreadsheet.

The current inventory includes:

- The total number of services lines in the CWS for the current year;
- The material composition of each service line in the CWS's distribution system;
- The count of suspected lead service lines identified since the last inventory submission;
- The number of suspected or known lead service lines replaced since the last inventory submission

A copy of the inventory submitted to the Agency that lists the total number of service line connections, total LSLs, and total suspected LSLs is included in Appendix 2. A map of the building ages in the CWS is included in Appendix 3. Buildings built prior to 1970 have a higher probability of having a lead service.

Service Material	# of Services							
	Private	Public						
Lead (L)	2415	28						
Unknown (U)	7	1786						
Galvanized Requiring Replacement (GRR)	13	0						
Not Lead	2145	2766						

3.2 Previous Replacements

The CWS began replacing LSLs in conjunction with companion infrastructure projects in 2023. The CWS currently performing this project, anticipating replacing approximately 520 LSLs.

4.0 Funding Considerations

The funding sources for the Lead Service Line Replacement (LSLR) Program will be considered and evaluated in this section. A proposed funding plan to meet the requirement to complete the LSLR within the seventeen (17) year replacement timeframe will be presented.



Based on an inventory of 2431 LSLs and a replacement cost of \$11,000, the CWS will need \$26,741,000 to fund the LSLR Program. The CWS will likely use a combination of the funding sources described in this section. With a mandated replacement rate of 6%, the CWS will plan to replace 146 LSLs annually at a projected cost of \$1,606,000.

4.1 Federal & State Funding Sources

Other possible funding sources would be periodically evaluated for favorability and affordability. These funding sources could include:

Illinois Environmental Protection Agency (IEPA) State Revolving Fund Loan Program (SRF)

Illinois Department of Commerce and Economic Opportunity (DCEO) Grants

HUD-administered Community Development Block Grant (CDBG)

Congressional Discretionary Funding

United States Environmental Protection Agency (USEPA) Community Change Grants

LeadCare Cook County

Rebuild Illinois Program

4.1.1 IEPA State Revolving Fund (SRF)

The Bipartisan Infrastructure Act reserved \$15 billion in funding for LSLR in the United States over five years. To date, the State of Illinois has received \$337.1 million in the first two years of funding. The amount of funding reserved for LSLR in the State of Illinois for the next three years is unknown. This funding is available as low-interest and forgivable loans allocated through the Illinois EPA SRF loan program.

The IEPA SRF loan program awards loans according to census tract scoring that considers demographic information that will be discussed in more detail in the Prioritization section. A preliminary census tract ranking system was developed with available census data and 2023 inventory information. The ranking may change with updates to the census demographic data or with any changes in the number and density of lead services. This ranking system is developed using the best available knowledge and will be updated annually with new information.

For planning purposes, the CWS will assume that it receives forgivable loans for LSLR in census tracts with a combined score higher than 300 and 0% interest loans for LSLR in census tracts with a combined score higher than 250. However, these estimates are preliminary and will change depending on number of communities that apply and project funding caps. The table below lists the top scoring census tracts with LSLs.

Highest Scoring Census Tract	Score	Rank	LSLs
Census Tract 8277, Cook County, Illinois	225	2375	1479

Current estimates suggest that the SRF loan program will not likely provide a forgivable or 0% interest loan, unless the score threshold is lowered to a score of 200. In this case, the program could provide loans for 1479 LSLRs within the CWS, which accounts for 61% of the CWS's LSLRs. The funding related to these replacements is estimated to be approximately \$16,269,000.

4.1.2 Illinois Department of Commerce and Economic Opportunity (DCEO) Grant

The Office of Community Development supports economic development, community development, and infrastructure improvements in Illinois communities with substantial low-to-moderate-income populations. Various DCEO grants can be used for LSLR funding. The CWS will periodically review available grants.



4.1.3 HUD Community Development Block (CDB) Grant

The Office administers the federally funded Community Development Block Grant (CDBG) program that assists low-income populations. LSLR Programs are eligible for CDBG funding in qualifying areas. The CWS will evaluate their eligibility for CDBG funding.

4.1.4 Congressional Discretionary Funding

Each member of the United States Congress receives an allotment of grant funding to be used at their discretion annually. While no funding has been awarded and it is unlikely that Congressional Discretionary Funding will be a significant source of funding, this source of funding is still an option to fund a portion of a project.

4.1.5 United States Environmental Protection Agency (USEPA) Community Change Grants

The USEPA has recently funded \$2 billion for the Community Change Grants to be used in pollution reduction projects, which would include lead service line replacements. The maximum amount the CWS may receive for lead service line replacements is \$20 million. The below census tracts are eligible for Community Change Grant funding. Those census tracts that are in bold are unlikely to receive IEPA SRF funding and are the suggested project areas for a Community Change grant award.

Census Tract	LSLs
Census Tract 8277, Cook County, Illinois	1479
Census Tract 8255.03, Cook County, Illinois	139

4.2 Revenue-Generating Funding Sources

The local and direct revenue generating methods that are evaluated in the Plan are:

- Increased local sales taxes
- Resident cost sharing
- Water rate increase
- Increase of other taxes

The proposed taxes and fees would be continuous revenue sources set at rates to meet the mandated annual LSLR rate.

4.2.1 Increased Local Sales Tax

Communities, counties, and sports authorities have imposed a modest sales tax increase over a determined period of time to generate revenue from the constituents that benefit from the proposed improvement.

The Village of Hazel Crest municipal Sales Tax generated \$629,801 in FY22. The sales tax rate for retail sales in Hazel Crest is:

Illinois 6.25%
Cook County 1.75%
Hazel Crest 1.00%
Regional Transportation Authority 1.00%
10.00%

Therefore, if the Hazel Crest Municipal Sales Tax were increased 0.25%, an additional \$157,400 (0.25/1 x \$629,801) would be available annually for LSLR. If the tax were increased 0.50% then \$314,900 could be available annually for LSLR. An increase in local sales tax could fund 14 or 28 LSLRs annually, respectively.



4.2.2 Resident Cost Sharing

Resident cost sharing is another revenue-generating method that shares the cost of replacement with those whose properties are affected. A cost sharing program that includes a \$25/month replacement charge on the water bill for twenty years would generate \$300 per LSLR per annum and \$6,000 over the repayment period. This repayment amount covers the approximate cost of the private side of the replacement while remaining affordable for affected water customers.

The CWS will evaluate this method based on affordability and ease of implementation. This method would require the ability to tie the cost sharing to the property title so that it transfers with any change of property ownership. This method is also more feasible when the intent is to cover annual loan repayments versus the total construction cost for that year.

4.2.3 Water Rate Increase

The CWS can consider raising rates to fund the LSLR Program. The rate increase will be evaluated for affordability and for its ability to fund the Program. A rate increase of 5% would generate an additional \$196,600 annually from the \$3.932 million generated in fees in FY22. The current water rates are included in Appendix 4.

4.2.4 Increase of Other Tax Sources

Besides sales and property taxes, the State of Illinois has about twenty-six other revenue sources as taxes, fees, assessments, license fees, lottery, use fees, transfer tax and user fees ranging from Automobile Renting Occupation and Use Tax to Video Gaming Tax and License Fee. The time to enact a tax in any form to fund the LSLR is prohibitive and the likelihood of enactment is very low, based on existing taxes. Additional revenue from State funding or from Federal sources into a State administered fund is not guaranteed.

4.3 Potential Funding

The CWS could use a combination of any of the methods discussed above to generate sufficient funds to cover the replacement costs. However, it is the intent of the CWS to maximize grants and forgivable loan awards to cover LSLR costs.

4.4 Financial Plan

The CWS will consider all funding sources listed above. The financial plan, like the other elements of the Plan, is a living document and can change as the availability of funding changes. Currently, the CWS plans to take advantage of the SRF loan program to fund the next four years of replacements.

The CWS will continue to develop a financial plan for future replacements as more information on the inventory, bidding environment, and funding is gathered.

5.0 Prioritization

Since the number of LSLs in the system exceeds the number of replacements the CWS can afford in a single year, the LSLR Program must include an element of prioritization. The CWS will follow the mandated replacement rate of 6% or 146 LSLs per year for 17 years laid out in the Act. The CWS will prioritize replacement project areas based on risk factors and planned companion infrastructure projects.

5.1 Risk Factors

The population most at risk of exposure to lead and with the highest health risks when exposed is children and seniors in disadvantaged areas. The IEPA SRF loan program incorporates census data for median household income, children under the age of 6, unemployment rate, poverty rate, social security rate, and supplemental security income to prioritize at-risk populations. The CWS will use the IEPA SRF scoring system to prioritize those areas with the most at-risk populations.

The CWS will also prioritize replacements in high-risk facilities such as daycares, schools, parks, hospitals, and nursing homes.



5.2 Prioritization Factors by Vermont Department of Environmental Conservation

When the service area of the CWS with the same level of risk contains more lead services than can be replaced in a year, the CWS will consider companion infrastructure projects such as water main replacements, water meter replacements, and road resurfacing projects when prioritizing each year's project area.

The Vermont Department of Environmental Conservation developed a prioritization rubric as a standard and transparent method for determining replacement order according to the factors discussed. The table below lists the prioritization factors and priority points as recommended by the Vermont Department of Environmental Conservation and then the priority points developed by the CWS to account for the Illinois-specific requirements of the Act and IEPA SRF-funding.

As each LSL is identified and categorized with any possible number of the prioritization factors listed below, the summation of the factors yields a prioritization points Score using the rubric, as a guide to scoring based on the criteria, as shown below.

Priority Points – Vermont Department of Environmental Conservation	CWS /REL Priority Points	Prioritization Factor	LCRR Requirement	
10	8	Known Lead Service Line	Required	
10	80	Populations Most Sensitive to the Effects of Lead • Schools and Day Care Facilities • Homes with children and/or adults who are pregnant or may become pregnant	Required	
10	10	Disadvantaged Communities	Required	
8	8	Known GRR Service Line	Required	
5	2	Populations Most Sensitive to the Effects of Lead • Nursing Homes • Medical Facilities	Not Required	
5	8	Companion Projects (concurrent infrastructure projects)	Not Required	
5	8	Compact Projects (concurrent project in the same area)	Not Required	
3	8	Long Length Lead Pipe Projects (or high lead results)	Not Required	
2	6	Other Factors Listed in ANSI/AWWA C810-17 § II.A. • Service lines physically disturbed by digging, excavation, repair, or other activities • Existing partial lead service line replacements • Consideration of presence of lead goosenecks or pigtails	Not Required	



N/A	20	Funding Eligibility	Not Required
N/A	5	LSL Density	Not Required
1	5	Other Factors Significant to the Water System	Not Required

5.3 Emergency Work-related Lead Service Line Replacement (EW-LSLR)

LSLR instances arising from breaks or leaks on the public side of the service line are completed under this program. Upon notification of a break or leak from the customer, the Water Department dispatches a crew to assess the location and feasibility of repair. Subsequently, an EW-LSLR is initiated to replace the affected lead service. Private-side breaks or leaks are not covered under this program.

6.0 Lead Service Line Replacement (LSLR)

6.1 Scope of LSLR

The work shall consist of the removal and replacement of lead or galvanized iron water services for buildings within the specified service area. The area will be determined based on prioritization, material, building age, and funding limits, but all will be within the corporate boundaries of the CWS. New copper service lines shall be installed for full and partial lead service line replacement. Full lead service line replacement shall be defined as connecting from the water main to inside the building. Partial service line replacement shall be defined as connecting from the curb box (B-box or buffalo box) to the water main. No lead piping will be left in the water system. Partial replacements will only occur where the existing service is partially lead or galvanized. Cross-sectional replacement details are included in Appendix 5.

Replacements will begin in Census Tract 8277. These replacements are expected to last eleven years at the mandated replacement rate but will depend on the maximum amount of annual IEPA SRF funding received.

6.2 Replacement Methods

The methods of installing the new service are described below. To minimize impacts to residential property and to reduce restoration, trenchless methods are preferred.

Open cut: Open cut trenching is the typical method used by plumbers, especially for properties slated for demolition and replacement. It involves digging a trench, which can cause significant exterior disruption to property owners. Interior disturbances depend on whether the basement is finished. Despite its disturbance, open cut trenching is often the most cost-effective option, particularly when restoration costs are minimal. This approach is advised based on individual circumstances.

Trenchless: Trenchless installation of water services is being explored to address concerns such as economic impact, landscape disruption, and social inconveniences associated with traditional open cut methods. Advances in trenchless technologies offer a more efficient alternative in certain situations, minimizing surface disruption and restoration time. These methods are socially appealing as they cause less destruction and require less restoration compared to open cut techniques.

Standard Horizontal Directional Drilling: Standard Horizontal Directional Drilling (HDD) involves using a drill rig on the ground surface to create a tunnel underground. To reach a depth of about 5'6" below the ground surface, the drill rig head must be positioned approximately 30 feet away from the final depth point of the water service. This may require closing the road for safety. While many pipeline and cable contractors employ this method, plumbing contractors often subcontract it out as specialty work.

Pipe pulling: Pipe pulling is the most cost-effective method among trenchless options for installing water services. It involves using the path of the existing pipe, eliminating the need for additional excavation. A new water service pipe is pulled along the existing route, often with a winch or excavator bucket with a cable. The new copper service is connected to the existing lead service in the home, effectively replacing it using the borehole left by the removed lead pipe.



The connection to the water main typically incorporates the use of a tapping sleeve and is done by a licensed plumber. The licensed plumber also connects the new service line to the existing water meter inside the house according to the State of Illinois plumbing code.

Prior to completion of the work, the Contractor shall provide each address that received a new service line with a Point of Use water filter that meets both NSF/ANSI 42 and 53 certifications for lead reduction with a minimum capacity of 0.5 gallons and six months of replacement cartridges or a minimum of 150 gallons of filtration capacity. The filter shall not be a permanent faucet filter. The Contractor shall have the resident provide a signature to acknowledge receipt of the filter on a form provided by the Village. The form shall be turned in with other documentation.

Prior to beginning the work of connecting the new service inside the house, the water supply to the service line and the property owner shall be shut off to avoid release of particulate lead into the property owner's premises. After all connections have been completed, the Contractor shall flush the water from an outside connection (such as a hose bibb or hose leading from the building side of the meter) to remove any particles in the service line. Flush at full velocity for at least 30 minutes. The Contractor shall then advise the property owner to flush the interior premise plumbing in accordance with the instructions provided in the Owner-provided informational material. This work shall be conducted in accordance with AWWA C810-17 – Replacement and Flushing of Lead Service Lines.

The Village will use these standards when performing lead service line replacement:

Item	Condition
Restoration of Interior and Exterior	Meet existing condition or better
2. Parkway/Yard Restoration	Seed
3. Field Locate B-boxes	Location by Village
4. Trench backfill	CA-6
Verify B-box operation at Project Completion – after surface restoration	B-boxes keyed by Village
6. Street Cross Sections	Minimum 6-inch pavement patching
7. Work Hours	Monday to Friday 7 am to 7 pm
	Saturday 8 am to 7 pm
	No Work Sunday or Holidays, except Contractor my Schedule meeting/inspection at buildings on Sunday.
8. Meter Pits	Village will be consulted prior to relocating meter to building interior and abandoning the meter pit. Contingency Pay Item for this work included in contract.
9. B-box	Mueller H10334 Arch Pattern w/Stainless Steel Rod
10. Curb stop	McDonald 76104Q
11. Corp Stop	McDonald 74701BQ or approve equal
12. Saddle for corp stop	Cascade CSC-2 or approved equal
13. Abandon existing Lead Service Line	Close corp stop; remove lead service from main; remove corp and reuse direct tap by placing tapping sleeve and peen end of



lead service. Use abandoned corporation fitting for winter time.

6.3 Completed LSLR

The CWS has not completed any lead service line replacement projects. There is currently an ongoing project to replace lead service lines, but this project is incomplete.

7.0 Workforce Development

In performing projects associated with the Lead Service Line Replacement initiative, the CWS plans to develop the workforce available to perform these projects. These developmental practices include:

Smaller bids: The CWS will break the required replacements into smaller projects within the CWS, so that the bids will be smaller and more attainable for smaller firms.

College engagement: The CWS will engage with local colleges and institutions to train new individuals entering the workforce.

Hiring local: The CWS will include a clause within the scope of work for interior work and inspections to be conducted by local contractors who have an understanding of the community.

Experience contractor teaching: An experienced contractor teaches a smaller contractor how to perform the work.

Diversity in hiring practices are another aspect to workforce development and would include contacting all local MBE and WBE contractor associations during bidding.

The Contractor shall also take the following specific affirmative action to ensure equal employment opportunity:

- Ensure and maintain a working environment free of harassment, intimidation, and coercion at all sites, and in all
 facilities at which the Contractor's employees are assigned to work. The Contractor, where possible, will assign two
 or more women to each construction project. The Contractor shall specifically ensure that all foremen,
 superintendents, and other on-site supervisory personnel are aware of and carry out the Contractor's obligation to
 maintain such a working environment, with specific attention to minority or female individuals working at such sites
 or in such facilities.
- Establish and maintain a current list of minority and female recruitment sources, provide written notification to
 minority and female recruitment sources and to community organizations when the Contractor or its unions have
 employment opportunities available, and maintain a record of the organizations' responses.
- Maintain a current file of the names, addresses and telephone numbers of each minority and female off-the-street
 applicant and minority or female referral from a union, a recruitment source or community organization and of what
 action was taken with respect to each such individual. If such individual was sent to the union hiring hall for referral
 and was not referred back to the Contractor by the union or, if referred, not employed by the Contractor, this shall be
 documented in the file with the reason; therefore, along with whatever additional actions the Contractor may have
 taken.
- Provide immediate written notification to the Director when the union or unions with which the Contractor has a
 collective bargaining agreement has not referred to the Contractor a minority person or woman sent by the
 Contractor, or when the Contractor has other information that the union referral process has impeded the
 Contractor's efforts to meet its obligations.
- Develop on-the-job training opportunities and/or participate in training programs for the area which expressly include
 minorities and women, including upgrading programs and apprenticeship and trainee programs relevant to the
 Contractor's employment needs, especially those programs funded or approved by the Department of Labor.
- Disseminate the Contractor's EEO policy by providing notice of the policy to unions and training programs and requesting their cooperation in assisting the Contractor in meeting its EEO obligations; by including it in any policy



manual and collective bargaining agreement; by publicizing it in the company newspaper, annual report, etc.; by specific review of the policy with all management personnel and with all minority and female employees at least once a year; and by posting the company EEO policy on bulletin boards accessible to all employees at each location where construction work is performed.

- Review, at least annually, the company's EEO policy and affirmative action obligations under these specifications
 with all employees having any responsibility for hiring, assignment, layoff, termination, or other employment
 decisions including specific review of these items with onsite supervisory personnel such as Superintendents,
 General Foremen, etc., prior to the initiation of construction work at any job site. A written record shall be made and
 maintained identifying the time and place of these meetings, persons attending, subject matter discussed, and
 disposition of the subject matter.
- Disseminate the Contractor's EEO policy externally by including it in any advertising in the news media, specifically
 including minority and female news media, and providing written notification to and discussing the Contractor's EEO
 policy with other Contractors and Subcontractors with whom the Contractor does or anticipates doing business.
- Direct its recruitment efforts, both oral and written, to minority, female and community organizations, to schools with
 minority and female students and to minority and female recruitment and training organizations serving the
 Contractor's recruitment area and employment needs. Not later than one month prior to the date for the acceptance
 of applications for apprenticeship or other training by any recruitment source, the Contractor shall send written
 notification to organizations such as the above, describing the openings, screening procedures, and tests to be used
 in the selection process.
- Encourage present minority and female employees to recruit other minority persons and women and, where
 reasonable, provide after school, summer and vacation employment to minority and female youth both on the site
 and in other areas of a contractor's work force.
- Validate all tests and other selection requirements where there is an obligation to do so under 41 CFR Part 60-3.
- Conduct, at least annually, an inventory and evaluation at least of all minority and female personnel for promotional
 opportunities and encourage these employees to seek or to prepare for, through appropriate training, etc., such
 opportunities.
- Ensure that seniority practices, job classifications, work assignments and other personnel practices, do not have a discriminatory effect by continually monitoring all personnel and employment related activities to ensure that the EEO policy and the Contractor's obligations under these specifications are being carried out.
- Ensure that all facilities and company activities are non-segregated except that separate or single-user toilet and necessary changing facilities shall be provided to assure privacy between the sexes.
- Document and maintain a record of all solicitations of offers for subcontracts from minority and female construction contractors and suppliers, including circulation of solicitations to minority and female contractor associations and other business associations.
- Conduct a review, at least annually, of all supervisors' adherence to and performance under the Contractor's EEO
 policies and affirmative action obligations.

8.0 Resident Communication and Outreach

To ensure effective community engagement, the CWS's outreach program for the Lead Service Line Replacement (LSLR) initiative will employ various communication methods aimed at informing and involving homeowners. Central to the program's success is consistent and informative communication across multiple platforms, including meetings, press releases, door-to-door notifications, and social media channels. By leveraging these diverse communication channels, the program aims to raise widespread awareness about the significance of the LSLR program and the options available for homeowners to participate. Early successes of the program will be shared with the community to foster positive feedback and encourage support for the initiative.

To effectively communicate the goals and requirements of the LSLR program, a comprehensive outreach & communication plan is developed, outlining key messaging, target audiences, and preferred communication methods. Emphasis will be placed



on building trust and transparency with homeowners, ensuring they understand the benefits of participating in the program. Notices will be sent to homeowners at least 45 days before the commencement of work, with repeated notifications every two weeks until confirmation of receipt. Special attention will be given to non-English speakers, providing translated notices and instructions for accessing additional resources. As previously mentioned, the Community Outreach and Public Engagement plan will be vast, consistent, and includes:

Stakeholder Identification: The CWS has Identified key stakeholders, including residents, local businesses, community organizations, schools, healthcare providers, and governmental agencies.

Educational Materials: The CWS is developing comprehensive educational materials explaining the importance of lead service line replacement, potential health risks associated with lead exposure, details of the replacement process, and available resources for assistance. The materials currently developed and used for LSLR outreach are added in Appendix 6.

Multi-Channel Communication: The CWS plans to utilize a variety of communication channels to reach different segments of the community, including:

Printed materials such as program brochures, flyers, door hangers and direct mail distributed to households, businesses, and public spaces.

Digital platforms including the village website, email newsletters, and community forums.

Information sessions and workshops held at community centers, schools, and other public venues.

Door-to-door outreach by trained community volunteers or outreach workers to engage directly with residents.

Social Media Channels: The CWS intends to utilize its social media platforms (Facebook) to engage with residents regarding lead exposure concerns. Posts will include links to informative resources on the CWS's website, as well as videos and webinars explaining lead risks and the CWS's efforts to mitigate them. Social media will also be used to announce upcoming project activities, public outreach events, and success metrics such as the percentage of lead pipes replaced.

Language and Accessibility: The CWS will ensure that all materials and communication efforts are available in multiple languages to accommodate the linguistic diversity of the community. Additionally, make information accessible to individuals with disabilities by providing alternative formats such as large print or audio versions.

Personalized Outreach: The CWS will tailor outreach efforts to specific demographics or neighborhoods within the service area, taking into account factors such as income level, age, cultural background, and housing status. Engage community leaders and influencers to help disseminate information and encourage participation.

Community Workshops and Events: The CWS has plans to organize community workshops, town hall meetings, and informational events where residents can learn more about the lead service line replacement program, ask questions, and provide feedback. Offer opportunities for hands-on demonstrations or tours of the replacement process and an avenue for public comment on the LSLR plans.

One-on-One Assistance: The CWS intends to provide personalized assistance and support to residents who may have questions or concerns about the replacement program. Establish a dedicated hotline or helpline staffed by knowledgeable personnel to address inquiries and provide quidance.

Feedback Mechanisms: The CWS plans to implement feedback mechanisms such as surveys, focus groups, or public hearings to gather input from residents throughout the planning and implementation phases of the program. Use this feedback to adjust and improvements as needed.

Collaboration and Partnerships: The CWS plans to collaborate with local organizations, community groups, schools, healthcare providers, and government agencies to amplify outreach efforts and leverage existing networks and resources.

Ongoing Engagement: The CWS will maintain ongoing communication and engagement with the community beyond the initial outreach phase. Provide regular updates on the progress of the replacement program, share success stories, and continue to address any concerns or issues that arise.



Non-Participation/Waivers: Homeowners in the CWS may not always be ready to engage with or communicate regarding the LSLR program. At present, the CWS lacks the authority to mandate homeowner access to private property or demand access for replacing the private side of the LSL. For those who choose not to participate, an Illinois Department of Public Health waiver form will be available. Efforts to communicate will be recorded for unresponsive homeowners.



Appendix 1 Code of Ordinances



Appendix 2 Complete Lead Service Line Inventory





Lead Service Line Inventory Template

*Please enter information in the empty box next to each section	Water System Name		Water System Name Hazel Crest S		System	System ID Number:		IL0311170 Current Inventory Date		ntory Date:	4/15/2024		
*Please enter totals in the empty box next to each category	Total Service lines:	4580 ⁻	Total Lead:	2418	Total Non-Lead:	1694	1694 Total Galvanized replacem		13	Total Unknown:	455	Website link to Material Inventory:	

Service Address	Lead and Copper Sample site number.	Is this a high-risk Facility or Area?	Service Line Newly Identified Since Last Submitted Inventory	Year PWS-Owned Service Line was Installed	Year Customer Side Service Line was Installed	Source of Information Used for Service Line Identification	Gooseneck/ Pigtail	PWS-Owned Service Line Material	Customer Side Service Line Material	Classification for Entire Serivice Line	Was Galvanized Service Line Material ever downstream of Lead?	Date Customer Notified of Lead Service Line	Was a Lead Service Line Previously Replaced at this Location?	Date Lead Service Line	Material of Service Line Replacement	Has the customer refused access to the property?	Date of customer waiver or IDPH notification, if customer refused access to property
		EXAMPLES:					EXAMPLES:	EXAMPLES:	EXAMPLES:	EXAMPLES:					EXAMPLES:		
							Copper - No Lead Solder (C)	Copper - No Lead Solder (C	Copper - No Lead Solder (C)	Lead (L)							
							Solder (C)		Solder (C)		If any galvanized service				Copper - No Lead Solder (C)		
		Group Homes,					Copper - Lead Solder	Copper - Lead Solder (CLS)	Copper - Lead Solder	Galvanized Requiring	line material was ever downstream of a Lead				copper No Lead Solder (c)		
	Lead and Copper Sample site number	Parks, Playgrounds, Special Care					(CLS)		(CLS)	Replacemnt (GRR)	section, mark Yes (Y). If						IF customer refused access to property,
	is the 7 digit number	Facilities, Hospitals,					Galvanized (G)	Galvanized (G)	Galvanized (G)	Unknown (U)	the galvanized service line material was never	Enter date customer was		If previous column was	Galvanized (G)		date waiver obtained
	starting with "LP" or				What year was the	How was the Material of this Service Line					downstream of any Lead	notified of Lead		marked (Y), provide date the Lead Service Line was			by PWS or date PWS
	" LA". /	Facilities	Yes (Y) or No (N)	PWS-Owned service line	customer side service line	Identified? EXAMPLES: Construction Records, Visual Inspections,	Lead (L)	Galvanized Requiring Replacemnt (GRR)	Galvanized Requiring Replacemnt (GRR)	Non-Lead (NL)	section, mark No (N).	Service Line.	Yes (Y) or No (N)	replaced.	Plastic - PVC, HDPE, PEX (P)	Yes (Y) or No (N)	notified IDPH of refusal to sign waiver.
	If address is not a			installed, if known?	installed, if known?	Survey Response, Maintenance Records, etc	0 1/2 11	,	, , , , , , , , , , , , , , , , , , , ,		If Yes, that section of	/ If Service Line is not		/ Leave blank if previous	0 . / 0		/
	lead and copper						Cast/Ductile Iron or Transite (O)	Lead (L)	Lead (L)		service line should be marked as Galvanized	Lead put N/R		column was (N).	Cast/Ductile Iron or Transite (O)		Leave blank if customer has not
	sample site mark "N/A"						Plastic - PVC, HDPE, PEX (P)	Cast/Ductile Iron or Transite (O)	Cast/Ductile Iron or Transite (O)		Requiring Replacement in						refused access.
							Unknown (U)	Plastic - PVC, HDPE, PEX (P)	Plastic - PVC, HDPE,		the appropriate immediately preceding				Lanca blank fina Land		refused access.
		Yes (Y) or No (N)					Unknown Not Lead	Unknown (U)	PEX (P) Unknown (U)		column(s).				Leave blank if no Lead Service Line was replaced.		
							(UNL)	` '	Unknown Not Lead		-						
								Unknown Not Lead (UNL)	(UNL)								
3118 W 173RD ST	N/A	N	N	Unknown	1953	Age of Home / Visual Confirmation	U	U	С	U	N	N/R	N				
17409 KEDZIE AVE	N/A	N	N	Unknown	1958	Age of Home / Notified by Customer	U	U	С	U	N	N/R	N				
3103 W 172ND ST	N/A	N	N	Unknown		Age of Home / Visual Confirmation	U	U	С	U	N	N/R	N				
3105 W 172ND ST	N/A	N	N	Unknown		Age of Home / Visual Confirmation	U	U	С	U	N	N/R	N				
3112 W 173RD ST	N/A	N	N	Unknown		Age of Home / Visual Confirmation	U	U	С	U	N	N/R	N				
3114 W 173RD ST	N/A	N	N	Unknown		Age of Home / Visual Confirmation	U	U	С	U	N	N/R	N				
3110 W 173RD ST	N/A	N	N	Unknown		Age of Home / Visual Confirmation	U	UNL	C -	NL	N	N/R	N 				
17301 BRYANT LN	N/A N/A	N	N	Unknown		Age of Home / Visual Confirmation	U	U	C		N	N/R N/R	N				
3122 WOODWORTH PL 17416 POE AVE	N/A	N	N	Unknown		Age of Home / Visual Confirmation Age of Home / Visual Confirmation	U	UNL	c	U NII	N	N/R	N				
2617 W 171ST ST	N/A	N	N N	Unknown		Age of Home / Visual Confirmation	U	UNL	C	III.	N	N/R	N				
2600 WOODWORTH PL	N/A	N	N	Unknown		Age of Home / Visual Confirmation	II	UNL	C	NI	N	N/R	N				
2645 W 171ST ST	N/A	N	N	Unknown		Age of Home / Visual Confirmation	II	UNL	C	NI	N	N/R	N				
17125 SUMMIT AVE	N/A	N	N	Unknown		Age of Home / Visual Confirmation	U	U	С	U	N	N/R	N				
17124 ROCKWELL AVE	N/A	N	N	Unknown		Age of Home / Visual Confirmation	U	U	С	U	N	N/R	N				
2644 CONCORD PL	N/A	N	N	Unknown	1955	Age of Home / Visual Confirmation	U	U	С	U	N	N/R	N				
2640 CONCORD PL	N/A	N	N	Unknown	1955	Age of Home / Visual Confirmation	U	U	С	U	N	N/R	N				
17115 SUMMIT AVE	N/A	N	N	Unknown	1956	Visual Confirmation	U	С	С	NL	N	N/R	N				
17134 ROCKWELL AVE	N/A	N	N	Unknown	1972	Age of Home / Visual Confirmation	U	UNL	С	NL	N	N/R	N				
17134 SUMMIT AVE	N/A	N	N	Unknown	1954	Age of Home / Visual Confirmation	U	U	С	U	N	N/R	N				
2610 WOODWORTH PL	N/A	N	N	Unknown	1956	Age of Home / Visual Confirmation	U	U	С	U	N	N/R	N				
2819 W 174TH ST	N/A	N	N	Unknown	1952	Age of Home / Visual Confirmation	U	U	С	U	N	N/R	N				
17140 SUMMIT AVE	N/A	N	N	Unknown		Age of Home / Visual Confirmation	U	U	С	U	N	N/R	N				
3101 LEXINGTON DR	N/A	N	N	Unknown		Age of Home / Visual Confirmation	U	U	С	U	N	N/R	N				
17114 WHITTIER AVE	N/A	N		Unknown		Age of Home / Visual Confirmation	U	U	С	U	N	N/R	N				
17119 WHITTIER AVE	N/A	N		Unknown		Age of Home / Visual Confirmation	U	UNL	С	NL	N	N/R	N				
17120 WHITTIER AVE	N/A	N	N	Unknown		Age of Home / Notified by Customer	U	UNL	С	NL	N	N/R	N				
17122 WHITTIER AVE	N/A	N	N	Unknown		Age of Home / Visual Confirmation	U	U	С	U	N	N/R	N				
17208 HOLMES AVE	N/A	N		Unknown		Age of Home / Visual Confirmation	U	U	C	U	N	N/R	N				
3115 W 172ND ST	N/A	N		Unknown		Age of Home / Visual Confirmation	U	U	C	U	N	N/R	N				
17412 POE AVE	N/A N/A	N		Unknown		Age of Home / Visual Confirmation	U	U	c	U	N	N/R	N				
17304 HOLMES AVE 3011 LONGFELLOW AVE	N/A N/A	IN N		Unknown		Age of Home / Visual Confirmation Age of Home / Visual Confirmation	U	U	C	lu .	N N	N/R N/R	N N				
3117 W 172ND ST	N/A N/A	N		Unknown		Age of Home / Visual Confirmation Age of Home / Visual Confirmation	11	UNL	C	NI	N	N/R	N				
3117 W 172ND ST 3121 W 172ND ST	N/A	N		Unknown		Age of Home / Visual Confirmation		II	C	11	N	N/R	N				
D151 AM 1\(\frac{7}{100}\) 21	IN/ M	14	IN.	GIRIOWII	1956	Age of Home / Visual Commitmation	Įv.	lo .	le .	U	μx	IV/ N	IV				

March Marc	Service Address	Lead and Copper Sample site number.	Is this a high-risk Facility or Area?	Service Line Newly Identified Since Last Submitted Inventory			Source of Information Used for Service Line Identification	Gooseneck/ Pigtail	PWS-Owned Service Line Material	Customer Side Service Line Material	Classification for Entire Serivice Line	Was Galvanized Service Line Material ever downstream of Lead?		Was a Lead Service Line Previously Replaced at this Location?	Date Lead Service Line Replaced	Material of Service Line Replacement	Has the customer refused access to the property?	Date of customer waiver or IDPH notification, if customer refused access to property
Text Section Company Company	2004 WOODWODTH DI	N/A	N.	N. U.S.		1057	Associations (March Conferential			c			N/D	N				
Description Column Colum			N						U	C	U NI	N N		N N				
Management Man		,	N						UNL	C	NL	N	<i>'</i>	N				
Mathematical Control Mathematical Control		• •	N				· .	U	U	С	U	N	· .	N				
March Marc		N/A	N	N Unk	known		-	U	U	С	U	N	N/R	N				
Mate	17200 LONGFELLOW AVE	N/A	N	N Unk	known	1956	Age of Home / Visual Confirmation	U	U	С	U	N	N/R	N				
March Marc	17200 HOLMES AVE	N/A	N	N Unk	known	1958	Visual Confirmation	U	С	С	NL	N	N/R	N				
State Stat	2901 W 172ND ST	N/A	N	N Unk	known	1941	Age of Home / Visual Confirmation	U	U	С	U	N	N/R	N				
December 1985 1985	17116 WHITMAN AVE	N/A	N	N Unk	known	1955	Age of Home / Visual Confirmation	U	U	С	U	N	N/R	N				
Description Color Color		,	N	N Unk	known			U	UNL	С	NL	N	N/R	N				
Description Color Color			N				•	U	U	С	U	N		N				
Part		1	N				-	U 	U 	C	U 	N 		N				
March Marc		· ·	N				,	U	U	C	U	N		N				
Page		•	N				,	U U	U	C	U	N	•	N N				
100 100			N					U U	U II	C	U .	N		N				
Section Sect		·	N				,	U	U	c	U	N	•	N				
Description		,	N				•	U	U	С	U	N		N				
1500 1500		N/A	N				•	U	с	с	NL	N	N/R	N				
Process Proc	17104 CALIFORNIA AVE	N/A	N	N Unk	known	1960	Age of Home / Visual Confirmation	U	U	С	U	N	N/R	N				
PASS No. No. No. No. Section Pass Section No.	17105 HOLMES AVE	N/A	N	N Unk	known	1954	Age of Home / Visual Confirmation	U	U	С	U	N	N/R	N				
1974 NEW PART 1974	2735 W 174TH ST	N/A	N	N Unk	known	1954	Age of Home / Visual Confirmation	U	U	С	U	N	N/R	N				
March Marc	17305 EMERSON AVE	N/A	N	N Unk	known	1959	Age of Home / Visual Confirmation	U	U	С	U	N	N/R	N				
Mathematical No. Mathematica		,	N					U	U	С	U	N	<i>'</i>	N				
1972 1972			N				<u> </u>	U	U	С	U	N		N				
		•	N					U 	C	C	NL 	N 	•	N 				
Part California APP Val Val Val Shown Part Start California APP Val Val Val California APP Val V		· ·	N					U	U	C	U	N		N				
1.55 1.50		· '	N				<u>-</u>	U	11	C	<u> </u>			N				
1258 ALGORDAN AVE NA NA NA NA NA NA NA N			N					U	U	С	U	N		N				
1759 PROJUSES NYE		,	N					U	U	c	U	N	<i>'</i>	N				
1720 LANGE AND N. N. N. Distroom 1925 Age of Home / Visual Confirmation U. U. C. U. N. N. N. N. N. N. N	2740 WOODWORTH PL	N/A	N	N Unk	known	1954	Age of Home / Visual Confirmation	U	U	С	U	N	N/R	N				
ACADIGNALACE	17109 HOLMES AVE	N/A	N	N Unk	known	1954	Age of Home / Visual Confirmation	U	U	С	U	N	N/R	N				
2805 W 127NO ST	17146 HILLSIDE AVE	N/A	N	N Unk	known	1955	Age of Home / Visual Confirmation	U	U	С	U	N	N/R	N				
2746 TENNYSON PL	17201 CALIFORNIA AVE	N/A	N	N Unk	known	1955	Age of Home / Visual Confirmation	U	U	С	U	N	N/R	N				
17258 MANIONEY PRWY		•	N	N Unk	known	1961	Age of Home / Visual Confirmation	U	UNL	С	NL	N		N				
12254 MAHONEY PKWY		1	N					U	U	С	U	N		N				
1729 LONGFELLOW AVE		,	N				-	U	U	С	U	N	,	N				
17289 LINGHELLOW AVE N/A N N N Unknown 1955 Age of Home / Visual Confirmation U U U C U N N N/R N N N N N N Unknown 1954 Age of Home / Visual Confirmation U U U C U N N N/R N N N N N N N N Unknown 1954 Age of Home / Visual Confirmation U U U C C U N N N/R N N N N N N N N N Unknown 1954 Age of Home / Visual Confirmation U U U C C U N N N/R N N N N N N N N N N N N N N N N			N				•	U 	U	C	U	N 	· .	N 				
1721 HIGHLAND AVE N/A N N N Unknown 1954 Age of Home / Visual Confirmation U U C C U N N N/R N N N N Unknown 1954 Age of Home / Visual Confirmation U U C C C N NL N N/R N N N N N Unknown 1954 Age of Home / Visual Confirmation U U U C C U N N N/R N N N N N Unknown 1954 Age of Home / Visual Confirmation U U U C C U N N N/R N N N N N N Unknown 1955 Age of Home / Visual Confirmation U U U C C U N N N/R N N N N N N N N N N N N N N N N		•	N		1			U	L	C	L	N		N				
17310 HIGHLAND CT N/A N N N Unknown 1954 Visual Confirmation / Statistical Model U C C C NL N N N/R N N N N N Unknown 1954 Age of Home / Visual Confirmation U U U C C U N N N/R N N N N N N N N Unknown 1955 Visual Confirmation U U U C C U N N N N/R N N N N N N N N N N N N N N N			N				•	U .	U .	C	U .	N		N				
17300 HIGHLAND CT N/A N N N Unknown 1954 Age of Home / Visual Confirmation U U U U C U U N N N/R N N N N N/R N N N N N N N N N N		•	N				<u>-</u>	U	C	c	NI.	N		N				
17304 HIGHLAND CT N/A N N N Unknown 1954 Age of Home / Visual Confirmation U U C C U N N N/R N N N/R N N N N Unknown 1955 Visual Confirmation U U C C N NL N N/R N N N N			N				······································	U	- U	- C	U	N		N				
17206 HILLSIDE AVE N/A N N N Unknown 1955 Visual Confirmation U C C C NL NL N N/R N N N N N N N N N N N N N N N N N		† ·	N				<u>-</u>	U	U	С	U	N		N				
17414 HOLMES AVE N/A N N Unknown 1949 Age of Home / Visual Confirmation U U C U N N/R N N N Instruction Instruction U U U C U N N/R N N Instruction Instruction U U U U U U U N N/R N N Instruction Instruction U U U U U U U U U N/R N N Instruction Instruction U U U U U U U U U U U U U N/R N N Instruction Instruction U U U U U U U U U U U U N N/R N N Instruction Instruction U U U U U U			N					U	С	с	NL	N		N				
17117 WHITMAN AVE N/A N N N Unknown 1970 Age of Home / Visual Confirmation U UNL C NL N N/R N N N N N N Unknown 1955 Age of Home / Visual Confirmation U U U C U N N N/R N N N N N N N Unknown 1955 Age of Home / Visual Confirmation U U U C U N N N/R N N N N N N N Unknown 1946 Age of Home / Visual Confirmation U U U C U N N N/R N N N N N N N N N N N N N N N N	17128 HIGHLAND AVE	N/A	N	N Unk	known	1954	Age of Home / Visual Confirmation	U	U	С	U	N	N/R	N				
17135 HILLSIDE AVE N/A N N Unknown 1955 Age of Home / Visual Confirmation U U U C U N N N/R N N N N N Unknown 1955 Age of Home / Visual Confirmation U U U C U N N N/R N N N N N N N Unknown 1946 Age of Home / Visual Confirmation U U U C U N N N/R N N N N N N N Unknown 1957 Age of Home / Visual Confirmation U U U C U N N N/R N N N N N N N N N N N N N N N N	17414 HOLMES AVE	N/A	N	N Unk	known	1949	Age of Home / Visual Confirmation	U	U	С	U	N	N/R	N				
2818 WOODWORTH PL N/A N N Unknown 1946 Age of Home / Visual Confirmation U U C U N N/R N N N Indicated of Home / Visual Confirmation U U C U N N/R N N N Indicated of Home / Visual Confirmation U U U C U N N/R N N N Indicated of Home / Visual Confirmation U U U U U V/R N N N Indicated of Home / Visual Confirmation U U U U U D N/R N N N Indicated of Home / Visual Confirmation U U U U U U N N/R N N Indicated of Home / Visual Confirmation U U U U U N N/R N N Indicated of Home / Visual Confirmation U U U U U U N N N N		• •	N	N Unk	known			U	UNL	С	NL	N	N/R	N				
17127 CALIFORNIA AVE N/A N N Unknown 1957 Age of Home / Visual Confirmation U U U C U N N N/R N N 17104 WHITMAN AVE N/A N N Unknown 1953 Age of Home / Visual Confirmation U U U C U N N N/R N N N N N N N N N N N N N N N N		•	N	N Unk	known	+		U	U	С	U	N		N				
17104 WHITMAN AVE N/A N N Unknown 1953 Age of Home / Visual Confirmation U U C U N N N/R N			N					U	U	С	U	N		N				
		•	N				-	U	U	C	U	N 	•	N				
			N					U	U	C	U			N				
17106 WHITMAN AVE N/A N N N Unknown 1953 Age of Home / Visual Confirmation U U C U N N N/R N N 17226 HIGHLAND AVE N/A N N N Unknown 1954 Visual Confirmation U C C NL N N/R N N N N N N N N N N N N N N N N N			N				-	II	C	ſ	NI	N	1	N				
17226 HIGHLAND AVE IN/A IN IN ORKNOWN 1954 VISUal CONTIFRATION U C C IV IN IN IN/R IN IN IN/R IN/R			N					U	U	C	U	N		N				
2664 CONCORD PL N/A N N N Unknown 1955 Age of Home / Visual Confirmation U U V C U N N/R N		•	N					U	U	c	U	N		N				
17101 HIGHLAND AVE N/A N N N Unknown 1977 Visual Confirmation U C C NL N N/R N			N					U	С	С	NL	N		N				
17226 HILLSIDE AVE N/A N N N Unknown 1955 Age of Home / Visual Confirmation U U C U N N N/R N		•	N					U	U	С	U	N		N				
3002 W 173RD ST N/A N N Unknown 1954 Age of Home / Visual Confirmation U U C U N N N/R N		N/A	N					U	U	с	U	N		N				
2725 TENNYSON PL N/A N N Unknown 1954 Age of Home / Visual Confirmation U U C U N N N/R N	2725 TENNYSON PL	N/A	N	N Unk	known	1954	Age of Home / Visual Confirmation	U	U	С	U	N	N/R	N				
17317 CALIFORNIA AVE N/A N N Unknown 1954 Age of Home / Visual Confirmation U U C U N N N/R N	17317 CALIFORNIA AVE	N/A	N	N Unk	known	1954	Age of Home / Visual Confirmation	U	U	С	U	N	N/R	N				
2805 LEXINGTON DR N/A N N Unknown 1954 Age of Home / Visual Confirmation U U C U N N N/R N	2805 LEXINGTON DR	N/A	N	N Unk	known	1954	Age of Home / Visual Confirmation	U	U	С	U	N	N/R	N				

											Was Galvanized						
Service Address	Lead and Copper Sample site	Is this a high-risk	Service Line Newly Y Identified Since Last			Source of Information Used for Service Line	Gooseneck/	PWS-Owned Service	Customer Side Service Line	Classification for Entire Serivice	Service Line Material	Date Customer Notified of Lead	Was a Lead Service Line Previously Replaced at		Material of Service Line	Has the customer refused access to the	Date of customer waiver or IDPH notification, if customer refused access
	number.	Facility or Area?	Submitted Inventory	Installed	was Installed	Identification	Pigtail	Line Material	Material	Line	ever downstream of Lead?	Service Line	this Location?	Replaced	Replacement	property?	to property
3014 W 173RD ST	N/A	N	N U	Jnknown	1957	Age of Home / Visual Confirmation	U	U	C	U	N	N/R	N				
3004 W 173RD ST	N/A	N		Jnknown		Age of Home / Visual Confirmation	U	U	С	U	N	N/R	N				
17301 HIGHLAND CT	N/A	N		Jnknown		Age of Home / Visual Confirmation	U	U	С	U	N	N/R	N				
17108 CALIFORNIA AVE	N/A	N	N U	Jnknown	2004	Age of Home / Visual Confirmation	υ	UNL	С	NL	N	N/R	N				
2747 WOODWORTH PL	N/A	N	N U	Jnknown	1954	Age of Home / Visual Confirmation	U	U	С	U	N	N/R	N				
2716 TENNYSON PL	N/A	N	N U	Jnknown	1955	Age of Home / Visual Confirmation	U	U	С	U	N	N/R	N				
2741 W 174TH ST	N/A	N	N U	Jnknown	1954	Age of Home / Visual Confirmation	U	U	С	U	N	N/R	N				
2803 W 174TH ST	N/A	N	N U	Jnknown	1953	Age of Home / Visual Confirmation	U	U	С	U	N	N/R	N				
17418 EMERSON AVE	N/A	N	N U	Jnknown	1993	Age of Home / Visual Confirmation	U	UNL	С	NL	N	N/R	N				
2803 LEXINGTON DR	N/A	N	N U	Jnknown	1954	Age of Home / Visual Confirmation	U	U	С	U	N	N/R	N				
17419 EMERSON AVE	N/A	N	N U	Jnknown	1978	Age of Home / Visual Confirmation	U	UNL	С	NL	N	N/R	N				
17100 HIGHLAND AVE	N/A	N	N U	Jnknown	1955	Age of Home / Visual Confirmation	U	U	С	U	N	N/R	N				
2669 W 171ST ST	N/A	N	N U	Jnknown	1974	Age of Home / Visual Confirmation	U	UNL	С	NL	N	N/R	N				
3103 W 173RD ST	N/A	N	N U	Jnknown	1956	Age of Home / Visual Confirmation	U	U	С	υ	N	N/R	N				
17404 POE AVE	N/A	N		Jnknown		Age of Home / Visual Confirmation	U	UNL	С	NL	N	N/R	N				
3109 LEXINGTON DR	N/A	N	N U	Jnknown		Age of Home / Visual Confirmation	U	U	С	U	N	N/R	N				
3112 LEXINGTON DR	N/A	N		Jnknown		Age of Home / Visual Confirmation	U	UNL	С	NL	N	N/R	N				
17311 BRYANT LN	N/A	N		Jnknown		Age of Home / Visual Confirmation	U	U	С	U	N	N/R	N				
17408 POE AVE	N/A	N		Jnknown		Age of Home / Visual Confirmation	U	UNL	С	NL	N	N/R	N				
17406 POE AVE	N/A	N		Jnknown		Age of Home / Visual Confirmation	U	UNL	C	NL	N	N/R	N				
3101 W 172ND ST	N/A	N		Jnknown		Age of Home / Notified by Customer	U	U	С	U	N	N/R	N				
3123 WOODWORTH PL	N/A	N		Jnknown		Age of Home / Visual Confirmation	U	U	С	U	N	N/R	N				
3105 LEXINGTON DR	N/A	N		Jnknown		Age of Home / Visual Confirmation	U	U	С	U	N	N/R	N				
17213 LONGFELLOW AVE	N/A	N		Jnknown		Age of Home / Visual Confirmation	U	U	С	U	N	N/R	N				
17214 HOLMES AVE	N/A	N		Jnknown		Age of Home / Visual Confirmation	U	UNL	С	NL	N	N/R	N				
17138 HIGHLAND AVE	N/A	N		Jnknown		Visual Confirmation	U	С	С	NL	N	N/R	N				
17206 HIGHLAND AVE	N/A	N		Jnknown		Age of Home / Visual Confirmation	U	U	С	U	N	N/R	N				
17203 LONGFELLOW AVE	N/A	N 		Jnknown 		Age of Home / Visual Confirmation	U 	U 	C	U		N/R	N 				
2801 W 172ND ST	N/A N/A	N		Jnknown		Age of Home / Visual Confirmation			C		N	N/R N/R	N				
17114 CALIFORNIA AVE	N/A	N		Jnknown		Age of Home / Visual Confirmation			C	U	N N	,	N N				
2712 CONCORD PL	N/A N/A	N N		Jnknown		Age of Home / Visual Confirmation Age of Home / Visual Confirmation	0	U	c	U	N N	N/R N/R	N				
2700 CONCORD PL 17147 HIGHLAND AVE	N/A	N		Jnknown		Visual Confirmation / Notified by Customer		C	C	U NI	N N	N/R	N N				
17121 CALIFORNIA AVE	N/A	N N		Jnknown Jnknown		Age of Home / Visual Confirmation	0		c	NL	N N	N/R	N				
17409 LOWELL AVE	N/A	N N		Jnknown		Age of Home / Visual Confirmation	11		C	U	N N	N/R	N .				
17408 HOLMES AVE	N/A	N		Jnknown		Age of Home / Visual Confirmation	11	U	C	U	N N	N/R	N N				
2752 LEXINGTON DR	N/A	N		Jnknown		Age of Home / Visual Confirmation	U .	II	C	I	N	N/R	N				
17416 HOLMES AVE	N/A	N		Jnknown		Age of Home / Visual Confirmation	11	LINI	C	NI	N	N/R	N				
17403 HOLMES AVE	N/A	N		Jnknown		Age of Home / Visual Confirmation	U	U	C	II	N	N/R	N				
2802 LEXINGTON DR	N/A	N		Jnknown		Age of Home / Visual Confirmation	U	UNI	C	NI	N	N/R	N				
17421 EMERSON AVE	N/A	N		Jnknown		Age of Home / Visual Confirmation	U	UNL	С	NL	N	N/R	N				
2829 W 173RD ST	N/A	N		Jnknown		Age of Home / Visual Confirmation	U	U	С	U	N	N/R	N				
3104 W 175TH ST	N/A	N		Jnknown		Age of Home / Notified by Customer	U	U	С	U		N/R	N				
17310 HOLMES AVE	N/A	N		Jnknown		Age of Home / Visual Confirmation	U	U	С	U	N	N/R	N				
2747 W 174TH ST	N/A	N		Jnknown		Age of Home / Visual Confirmation	U	U	С	U	N	N/R	N				
2759 W 174TH ST	N/A	N		Jnknown		Age of Home / Visual Confirmation	U	U	С	U	N	N/R	N				
17411 EMERSON AVE	N/A	N		Jnknown		Age of Home / Visual Confirmation	U	UNL	С	NL	N	N/R	N				
2753 W 174TH ST	N/A	N		Jnknown		Age of Home / Visual Confirmation	U	U	С	U	N	N/R	N				
17408 EMERSON AVE	N/A	N		Jnknown		Age of Home / Visual Confirmation	U	UNL	С	NL	N	N/R	N				
17206 HOLMES AVE	N/A	N		Jnknown		Age of Home / Visual Confirmation	U	U	С	U	N	N/R	N				
17401 EMERSON AVE	N/A	N		Jnknown		Age of Home / Visual Confirmation	U	U	С	U	N	N/R	N				
3011 W 173RD ST	N/A	N	N U	Jnknown	1973	Age of Home / Notified by Customer	U	UNL	С	NL	N	N/R	N				
3013 W 173RD ST	N/A	N		Jnknown		Age of Home / Notified by Customer	U	U	С	U	N	N/R	N				
3000 LONGFELLOW AVE	N/A	N	N U	Jnknown		Age of Home / Visual Confirmation	U	U	С	U	N	N/R	N				
2724 WOODWORTH PL	N/A	N	N U	Jnknown	1954	Age of Home / Visual Confirmation	U	U	С	U	N	N/R	N				
17231 CALIFORNIA AVE	N/A	N	N U	Jnknown	1955	Age of Home / Visual Confirmation	U	U	С	U	N	N/R	N				
17404 EMERSON AVE	N/A	N	N U	Jnknown	1967	Age of Home / Visual Confirmation	U	UNL	С	NL	N	N/R	N				
17403 EMERSON AVE	N/A	N	N U	Jnknown	1966	Age of Home / Visual Confirmation	U	UNL	С	NL	N	N/R	N				
2731 W 174TH ST	N/A	N	N U	Jnknown	1954	Age of Home / Visual Confirmation	U	U	С	U	N	N/R	N				
17106 WHITTIER AVE	N/A	N	N U	Jnknown	2004	Age of Home / Visual Confirmation	U	UNL	С	NL	N	N/R	N				
17310 LOWELL AVE	N/A	N	N U	Jnknown	1958	Age of Home / Visual Confirmation	U	U	С	U	N	N/R	N				
17216 HIGHLAND AVE	N/A	N	N U	Jnknown	1954	Age of Home / Visual Confirmation	U	U	С	U	N	N/R	N				
17300 LONGFELLOW AVE	N/A	N	N U	Jnknown	1955	Age of Home / Visual Confirmation	U	U	С	U	N	N/R	N				

Service Address	Lead and Copper Sample site number.	Is this a high-risk Facility or Area?	Service Line Newly Y Identified Since Last ! Submitted Inventory			Source of Information Used for Service Line Identification	Gooseneck/ Pigtail	PWS-Owned Service Line Material	Customer Side Service Line Material	Classification for Entire Serivice Line	Was Galvanized Service Line Material ever downstream of		Was a Lead Service Line Previously Replaced at this Location?	Date Lead Service Line Replaced	Material of Service Line Replacement	Has the customer refused access to the property?	Date of customer waiver or IDPH notification, if customer refused access to property
				stanea							Lead?	5 c. 1.00 zc					to property
17216 HOLMES AVE	N/A	N	N L	Jnknown	1958	Age of Home / Notified by Customer	U	U	С	U	N	N/R	N				
17137 CALIFORNIA AVE	N/A	N	N L	Jnknown	1955	Age of Home / Visual Confirmation	U	U	С	U	N	N/R	N				
17218 HILLSIDE AVE	N/A	N		Jnknown		Age of Home / Visual Confirmation	U	υ	С	υ	N	N/R	N				
2661 W 171ST ST	N/A	N		Jnknown		Age of Home / Visual Confirmation	U	UNL	С	NL	N	N/R	N N				
17214 HILLSIDE AVE 17106 HIGHLAND AVE	N/A N/A	N		Jnknown Jnknown		Age of Home / Visual Confirmation Age of Home / Visual Confirmation	U	U U	C	U	N	N/R N/R	N N				
17101 CALIFORNIA AVE	N/A	N		Jnknown		Age of Home / Visual Confirmation	U	U	С	U	N	N/R	N				
17107 HOLMES AVE	N/A	N		Jnknown		Age of Home / Notified by Customer	U	U	С	U	N	N/R	N				
17106 LONGFELLOW AVE	N/A	N	N L	Jnknown	1954	Visual Confirmation	U	С	С	NL	N	N/R	N				
17345 CALIFORNIA AVE	N/A	N	N L	Jnknown	1954	Age of Home / Visual Confirmation	U	U	с	U	N	N/R	N				
2752 W 174TH ST	N/A	N	N L	Jnknown		Age of Home / Visual Confirmation	U	U	С	U	N	N/R	N				
17118 CALIFORNIA AVE	N/A	N		Jnknown		Age of Home / Visual Confirmation	U	UNL	С	NL	N	N/R	N				
2813 TENNYSON PL	N/A	N 		Jnknown		Age of Home / Visual Confirmation	U 	UNL	C	NL 	N	N/R	N				
17300 HOLMES AVE 2746 W 174TH ST	N/A N/A	N		Jnknown		Age of Home / Visual Confirmation Age of Home / Visual Confirmation	U	UNL	C	NL	N	N/R N/R	N N				
2740 W 1741FI ST 2810 W 173RD ST	N/A	N		Jnknown Jnknown		Age of Home / Visual Confirmation	U	U	С	U	N	N/R	N				
17219 HILLSIDE AVE	N/A	N		Jnknown		Visual Confirmation	U	c	С	NL	N	N/R	N				
17112 WHITMAN AVE	N/A	N	N L	Jnknown		Age of Home / Visual Confirmation	U	UNL	С	NL	N	N/R	N				
2802 W 174TH ST	N/A	N	N L	Jnknown	1957	Age of Home / Visual Confirmation	U	U	С	υ	N	N/R	N				
17205 HOLMES AVE	N/A	N	N L	Jnknown		Age of Home / Visual Confirmation	U	U	С	U	N	N/R	N				
2718 TENNYSON PL	N/A	N		Jnknown		Age of Home / Visual Confirmation	U	U	С	U	N	N/R	N				
17210 HOLMES AVE	N/A	N		Jnknown		Age of Home / Visual Confirmation	U	U 	C	U	N	N/R	N				
17201 HOLMES AVE 17119 HOLMES AVE	N/A N/A	N		Jnknown		Age of Home / Visual Confirmation	U	UNL	C	NL	N	N/R N/R	N N				
16888 CRANE AVENUE	N/A	N N		Jnknown Jnknown		Age of Home / Visual Confirmation Age of Home / Notified by Customer	11	Ш	C	U.	N	N/R	N N				
16880 TRAPET AVENUE	N/A	N		Jnknown		Age of Home / Notified by Customer	U	IJ	c.	IJ	N	N/R	N				
16927 ORCHARD RIDGE AVENUE	N/A	N		Jnknown		Age of Home / Notified by Customer	U	U	GRR	GRR	Υ	4/30/2024	N				
17072 JODAVE AVENUE	N/A	N	N L	Jnknown	1927	Age of Home / Notified by Customer	U	U	GRR	GRR	Υ	4/30/2024	N				
17112 CALIFORNIA AVE	N/A	N	N L	Jnknown	1955	Age of Home / Notified by Customer	U	U	GRR	GRR	Υ	4/30/2024	N				
17408 MAHONEY PKWY	N/A	N	N L	Jnknown		Age of Home / Visual Confirmation	U	U		GRR	Υ	4/30/2024	N				
3100 LEXINGTON DR	N/A	N		Jnknown		<null> / Visual Confirmation</null>	U 	C		GRR	Y	4/30/2024	N				
3003 W 172ND ST	N/A N/A	N		Jnknown		Age of Home / Notified by Customer	U	U	_	GRR GRR	Y	4/30/2024 4/30/2024	N N				
17304 POE AVE 17418 LONGFELLOW AVE	N/A	N		Jnknown Jnknown		Age of Home / Visual Confirmation Age of Home / Visual Confirmation	U	U U	I GKK	GKK I	Y N	4/30/2024	N N				
17306 EMERSON AVE	N/A	N		Jnknown		Age of Home / Visual Confirmation	U	U	L	L	N	4/30/2024	N .				
17401 POE AVE	N/A	N	N L	Jnknown		Age of Home / Visual Confirmation	U	U	L	L	N	4/30/2024	N				
3105 LONGFELLOW AVE	N/A	N	N L	Jnknown	1953	Age of Home / Visual Confirmation	U	U	L	L	N	4/30/2024	N				
17413 POE AVE	N/A	N	N L	Jnknown	1953	Age of Home / Visual Confirmation	U	U	L	L	N	4/30/2024	N				
3110 LEXINGTON DR	N/A	N		Jnknown		Age of Home / Visual Confirmation	U	U	L	L	N	4/30/2024	N				
3120 WOODWORTH PL	N/A	N		Jnknown		Age of Home / Notified by Customer	U	U	L	L	N 	4/30/2024	N				
3113 LEXINGTON DR	N/A	N		Jnknown		Age of Home / Visual Confirmation	U	U	L	L	N	4/30/2024	N N				
17310 POE AVE 17307 BRYANT LN	N/A N/A	N		Jnknown Jnknown		Age of Home / Visual Confirmation Age of Home / Visual Confirmation	II	U	L	I	N	4/30/2024 4/30/2024	N				
17117 WHITTIER AVE	N/A	N		Jnknown		Age of Home / Visual Confirmation	U	U	L	L	N	4/30/2024	N				
3000 LEXINGTON DR	N/A	N		Jnknown		Age of Home / Visual Confirmation	U	U	L	Ĺ	N	4/30/2024	N				
3015 WOODWORTH PL	N/A	N	N L	Jnknown	1953	Age of Home / Notified by Customer	U	U	L	L	N	4/30/2024	N				
17414 POE AVE	N/A	N		Jnknown		Visual Confirmation	U	L	L	L	N	4/30/2024	N				
3015 LONGFELLOW AVE	N/A	N		Jnknown		Age of Home / Notified by Customer	U	U	L	L	N	4/30/2024	N				
3128 WOODWORTH PL	N/A	N		Jnknown		Age of Home / Visual Confirmation	U	U	L	L	N	4/30/2024	N				
3013 LONGFELLOW AVE	N/A	N		Jnknown		Age of Home / Visual Confirmation	U	U	L		N	4/30/2024	N				
17415 EMERSON AVE 17414 EMERSON AVE	N/A N/A	N N		Jnknown Jnknown		Visual Confirmation Visual Confirmation	U II	L	L	L	N N	4/30/2024 4/30/2024	N N				
2808 LEXINGTON DR	N/A	N		Jnknown		Age of Home / Visual Confirmation	IJ	U	L	L	N	4/30/2024	N				
17315 HOLMES AVE	N/A	N		Jnknown		Age of Home / Visual Confirmation	U	U	L	L	N	4/30/2024	N				
17109 LONGFELLOW AVE	N/A	N	1	Jnknown		Age of Home / Visual Confirmation	U	U	L	L	N	4/30/2024	N				
17111 HOLMES AVE	N/A	N	N L	Jnknown	1954	Age of Home / Visual Confirmation	U	U	L	L	N	4/30/2024	N				
17108 WHITMAN AVE	N/A	N	N L	Jnknown		Age of Home / Notified by Customer	U	U	L	L	N	4/30/2024	N				
2809 W 172ND ST	N/A	N		Jnknown		Age of Home / Existing Records	U	UNL	L	L	N	4/30/2024	N				
2817 LEXINGTON DR	N/A	N		Jnknown		Age of Home / Visual Confirmation	U	U	L	L	N	4/30/2024	N				
3129 W 172ND ST	N/A	N		Jnknown		Age of Home / Existing Records	U	UNL	L		N	4/30/2024	N				
3103 WOODWORTH PL 3107 WOODWORTH PL	N/A N/A	N N		Jnknown Jnknown		Age of Home / Visual Confirmation Age of Home / Visual Confirmation	II .	U II	L	1	N N	4/30/2024 4/30/2024	N N				
3116 WOODWORTH PL	N/A	N		Jnknown		Age of Home / Visual Confirmation	U	U	L	L	N	4/30/2024	N				
	1.40	1	1		1333	- 65 5. Home / Fisasi committation	1-	1-	ı	-	L.	., 50, 202 7					

Comitee Address	Lead and Copper	Is this a high-risk	Service Line Newly			Source of Information Used for Service Line	Gooseneck/	PWS-Owned Service	Customer Side	Classification for	Was Galvanized Service Line Material		Was a Lead Service Line	Date Lead Service Line	Material of Service Line	Has the customer	Date of customer waiver or IDPH notification, if
Service Address	Sample site number.	Facility or Area?	Identified Since Last Submitted Inventory	Installed	was Installed	Identification	Pigtail	Line Material	Service Line Material	Entire Serivice Line	ever downstream of Lead?	Notified of Lead Service Line	Previously Replaced at this Location?	Replaced	Replacement	refused access to the property?	customer refused access to property
											20001						
2805 W 173RD ST	N/A	N		Unknown	+	Age of Home / Visual Confirmation	U	U		<u>L</u>	N 	4/30/2024	N 				
17103 LONGFELLOW AVE	N/A N/A	N		Unknown		Visual Confirmation	U	L	L	L	N	4/30/2024	N				
17102 LONGFELLOW AVE 17120 CALIFORNIA AVE	N/A N/A	N		Unknown Unknown	+	Age of Home / Visual Confirmation Age of Home / Visual Confirmation	U	11	L.	L	N N	4/30/2024 4/30/2024	N				
17409 EMERSON AVE	N/A	N		Unknown		Age of Home / Visual Confirmation	U U	11	1	L	N	4/30/2024	N				
17117 LONGFELLOW AVE	N/A	N		Unknown		Age of Home / Visual Confirmation	ii	11	1	<u> </u>	N	4/30/2024	N				
17116 LONGFELLOW AVE	N/A	N		Unknown		Age of Home / Visual Confirmation	u	U	L		N	4/30/2024	N				
2907 W 172ND ST	N/A	N		Unknown		Age of Home / Visual Confirmation	u	U	L	L	N	4/30/2024	N				
2807 W 172ND ST	N/A	N		Unknown		Age of Home / <null></null>	U	U	L	L	N	4/30/2024	N				
2813 WOODWORTH PL	N/A	N		Unknown		Age of Home / Visual Confirmation	U	U	L	L	N	4/30/2024	N				
2817 W 172ND ST	N/A	N	N L	Unknown	1953	Age of Home / Visual Confirmation	U	U	L	L	N	4/30/2024	N				
17117 CALIFORNIA AVE	N/A	N	N L	Unknown	1955	Age of Home / Notified by Customer	U	U	L	L	N	4/30/2024	N				
2813 W 173RD ST	N/A	N	N L	Unknown	1953	Visual Confirmation	U	L	L	L	N	4/30/2024	N				
2827 W 173RD ST	N/A	N	N L	Unknown	1950	Age of Home / Visual Confirmation	U	U	L	L	N	4/30/2024	N				
17402 LOWELL AVE	N/A	N	N U	Unknown	1950	Age of Home / Visual Confirmation	U	U	L	L	N	4/30/2024	N				
17115 WHITMAN AVE	N/A	N	N U	Unknown	1953	Age of Home / Visual Confirmation	U	U	L	L	N	4/30/2024	N				
17105 LONGFELLOW AVE	N/A	N	N U	Unknown	1946	<null> / Visual Confirmation</null>	U	L	L	L	N	4/30/2024	N				
2815 W 172ND ST	N/A	N	N L	Unknown	1953	Visual Confirmation	U	L	L	L	N	4/30/2024	N				
17406 EMERSON AVE	N/A	N	N L	Unknown	1953	Age of Home / Visual Confirmation	U	U	L	L	N	4/30/2024	N				
3006 LONGFELLOW AVE	N/A	N	N U	Unknown	1952	Age of Home / Visual Confirmation	U	U	L	L	N	4/30/2024	N				
17204 HOLMES AVE	N/A	N	N L	Unknown	1953	Age of Home / Visual Confirmation	U	U	L	L	N	4/30/2024	N				
2903 LEXINGTON DR	N/A	N	N L	Unknown	1951	Age of Home / Visual Confirmation	U	U	L	L	N	4/30/2024	N				
17416 EMERSON AVE	N/A	N	N L	Unknown	1954	Age of Home / Visual Confirmation	U	U	L	L	N	4/30/2024	N				
2815 LEXINGTON DR	N/A	N	N L	Unknown	1953	Age of Home / Visual Confirmation	U	U	L	L	N	4/30/2024	N				
2817 W 173RD ST	N/A	N	N L	Unknown	1953	Age of Home / <null></null>	U	U	L	L	N	4/30/2024	N				
2807 TENNYSON PL	N/A	N	N L	Unknown	1951	Age of Home / Visual Confirmation	U	U	L	L	N	4/30/2024	N				
2811 TENNYSON PL	N/A	N	N L	Unknown	1952	Age of Home / Visual Confirmation	U	U	L	L	N	4/30/2024	N				
2801 W 173RD ST	N/A	N	N U	Unknown	1953	Visual Confirmation	U	L	L	L	N	4/30/2024	N				
2804 LEXINGTON DR	N/A	N	N L	Unknown	1951	Age of Home / Visual Confirmation	U	U	L	L	N	4/30/2024	N				
17410 HOLMES AVE	N/A	Υ	N L	Unknown	1949	Age of Home / Visual Confirmation	U	U	L	L	N	4/30/2024	N				
17151 LONGFELLOW AVE	N/A	N	N L	Unknown		Visual Confirmation / <null></null>	U	L	L	L	N	4/30/2024	N				
2816 WOODWORTH PL	N/A	N	N L	Unknown		Age of Home / Visual Confirmation	U	U	L	L	N	4/30/2024	N				
17115 LONGFELLOW AVE	N/A	N	N L	Unknown		Age of Home / Visual Confirmation	U	U	L	L	N	4/30/2024	N				
17095 ORCHARD RIDGE AVENUE	N/A	N		Unknown		Age of Home / Notified by Customer	U	U	L	L	N	4/30/2024	N				
17035 SHEA AVENUE	N/A	N		Unknown		Age of Home / Notified by Customer	U	U	L	L	N	4/30/2024	N				
16771 ANTHONY AVENUE	N/A	N		Unknown		Age of Home / Notified by Customer	U	U	L	L	N	4/30/2024	N				
16838 JODAVE AVENUE	N/A	N		Unknown		Age of Home / Existing Records	U	U	L	L	N	4/30/2024	N				
1940 WEST 169TH STREET	N/A	N		Unknown		Age of Home / Notified by Customer	U	U	L	L	N	4/30/2024	N				
16960 ANTHONY AVENUE	N/A	N		Unknown		Age of Home / Notified by Customer	U	U		<u>L</u>	N	4/30/2024	N				
16834 JODAVE AVENUE	N/A	N		Unknown		Age of Home / Existing Records	U	U	L	L	N	4/30/2024	N				
16902 LINCOLN STREET	N/A	N	1	Unknown	+	Age of Home / Notified by Customer	U	U	L		N	4/30/2024	N				
2808 WOODWORTH PL	N/A	N		Unknown		Age of Home / Visual Confirmation	U	U	L		N N	4/30/2024	IN				
17115 WHITTIER AVE	N/A	IN .		Unknown		Age of Home / Notified by Customer	U	U		L	N N	4/30/2024	N N				
2804 WOODWORTH PL	N/A N/A	N		Unknown		Visual Confirmation Visual Confirmation	U	L	L	L	N N	4/30/2024	N				
2818 W 173RD ST	N/A N/A	N		Unknown		Visual Confirmation Age of Home / Visual Confirmation	11	L	L .	ı	N N	4/30/2024 4/30/2024	N				
17104 LONGFELLOW AVE	N/A N/A	N		Unknown		Age of Home / Visual Confirmation Age of Home / Notified by Customer	U U	U U	L		N N	4/30/2024	N				
17109 WHITMAN AVE 17121 LONGFELLOW AVE	N/A N/A	N		Unknown Unknown		Age of Home / Notified by Customer Visual Confirmation	U U	ı	1	L	N	4/30/2024	N				
2804 TENNYSON PL	N/A N/A	N		Unknown		Age of Home / Visual Confirmation	U U	LI .	ı	1	N	4/30/2024	N				
17113 WHITMAN AVE	N/A	N		Unknown	+	Age of Home / Visual Confirmation Age of Home / Statistical Model	ii	11	1	1	N	4/30/2024	N				
3001 LONGFELLOW AVE	N/A	N		Unknown		Visual Confirmation / Statistical Model	III	ı	1	1	N	4/30/2024	N				
2819 WOODWORTH PL	N/A	N		Unknown	+	Age of Home / Statistical Model	li	11	1	1	N	4/30/2024	N				
17134 HILLSIDE AVE	N/A	N		Unknown		Age of Home / Statistical Model	U	U .			N	4/30/2024	N.				
17111 LONGFELLOW AVE	N/A	N		Unknown		Age of Home / Statistical Model	u	U	L	L	N	4/30/2024	N				
17111 LONGFELLOW AVE	N/A	N		Unknown		Age of Home / Statistical Model	U	U	L	L	N	4/30/2024	N				
2806 TENNYSON PL	N/A	N		Unknown	+	Age of Home / Statistical Model	U	U	L	L	N	4/30/2024	N				
17107 LONGFELLOW AVE	N/A	N		Unknown		Age of Home / Statistical Model	U	U	L	L	N	4/30/2024	N				
17119 LONGFELLOW AVE	N/A	N		Unknown	+	Age of Home / Statistical Model	U	U	L	L	N	4/30/2024	N				
2815 TENNYSON PL	N/A	N		Unknown		Age of Home / Statistical Model	U	U	L	L	N	4/30/2024	N				
17400 LOWELL AVE	N/A	N		Unknown		Age of Home / Statistical Model	U	U	L	L	N	4/30/2024	N				
2816 W 173RD ST	N/A	N		Unknown		Age of Home / Statistical Model	U	U	L	L	N	4/30/2024	N				
2812 W 173RD ST	N/A	N		Unknown		Age of Home / Statistical Model	U	U	L	L	N	4/30/2024	N				
17108 WHITTIER AVE	N/A	N		Unknown		Age of Home / Statistical Model	U	U	L	L	N	4/30/2024	N				
	1				1337	G		1-				,, '					

Service Address	Lead and Copper Sample site	is this a nigh-risk			Year Customer ide Service Line	Source of Information Used for Service Line	Gooseneck/	PWS-Owned Service	Customer Side Service Line	Classification for Entire Serivice	Was Galvanized Service Line Material		Was a Lead Service Line Previously Replaced at	Date Lead Service Line	Material of Service Line	Has the customer refused access to the	Date of customer waiver or IDPH notification, if
Service Address	number.	Facility or Area?	Submitted Inventory	Installed	was Installed	Identification	Pigtail	Line Material	Material	Line	ever downstream of Lead?	Service Line	this Location?	Replaced	Replacement	property?	customer refused access to property
											25001						
17122 HIGHLAND AVE	N/A	N N		Unknown		Age of Home / Statistical Model	U 	U 	L		N	4/30/2024	N				
2819 TENNYSON PL 17217 HIGHLAND AVE	N/A N/A	N N	N.	Unknown		Age of Home / Statistical Model Age of Home / Statistical Model	U	U	L	L	N A	4/30/2024 4/30/2024	N				
17217 HIGHENID AVE	N/A	N N	1	Unknown		Age of Home / Statistical Model	U	UNL	L	L	N	4/30/2024	N				
17407 EMERSON AVE	N/A	N N	١	Unknown	1951	Age of Home / Statistical Model	U	U	L	L	N	4/30/2024	N				
17310 MAHONEY PKWY	N/A	N N	١	Unknown	1954	Age of Home / Statistical Model	U	U	L	L	N .	4/30/2024	N				1
2747 TENNYSON PL	N/A	N N	١	Unknown		Age of Home / Statistical Model	U	U	L	L	N 4	4/30/2024	N				—
17205 LONGFELLOW AVE	N/A	N N		Unknown		Age of Home / Statistical Model	U	U	L	L	N .	4/30/2024	N				
3001 WOODWORTH PL 17211 HIGHLAND AVE	N/A N/A	N N	ı.	Unknown		Age of Home / Statistical Model Visual Confirmation / Statistical Model	U	UNL	L	L	N	4/30/2024 4/30/2024	N				
2724 TENNYSON PL	N/A	N N	1	Unknown		Age of Home / Statistical Model	U	U	L	L	N	4/30/2024	N				
3003 WOODWORTH PL	N/A	N N	١	Unknown		Age of Home / Statistical Model	U	U	L	L	N	4/30/2024	N				
17120 LONGFELLOW AVE	N/A	N N	-	Unknown	1946	Age of Home / Statistical Model	U	U	L	L	N -	4/30/2024	N				
2740 TENNYSON PL	N/A	N N	١	Unknown	1954	Age of Home / Statistical Model	U	U	L	L	N 4	4/30/2024	N				
2810 WOODWORTH PL	N/A	N N	١	Unknown		Age of Home / Statistical Model	U	U	L	L	N	4/30/2024	N				
2815 WOODWORTH PL	N/A N/A	N N		Unknown		Age of Home / Statistical Model	U	UNL	L		N	4/30/2024	N				1
2730 TENNYSON PL 2741 TENNYSON PL	N/A	N N	d d	Unknown		Age of Home / Statistical Model Age of Home / Statistical Model	U II	U II	L	L	N A	4/30/2024 4/30/2024	N				
3005 WOODWORTH PL	N/A	N N	١	Unknown		Age of Home / Statistical Model	U	U	L	L	N A	4/30/2024	N				
3009 WOODWORTH PL	N/A	N N	١	Unknown	1954	Age of Home / Statistical Model	U	U	L	L	N	4/30/2024	N				
2753 TENNYSON PL	N/A	N N	١	Unknown	1954	Age of Home / Statistical Model	U	U	L	L	N .	4/30/2024	N				1
2814 WOODWORTH PL	N/A	N N	١	Unknown		Age of Home / Statistical Model	U	U	L	L		4/30/2024	N				1
2736 TENNYSON PL	N/A	N N		Unknown		Age of Home / Statistical Model	U 	U 	L	L	N .	4/30/2024	N				
2752 WOODWORTH PL	N/A N/A	N N	1	Unknown		Age of Home / Statistical Model Age of Home / Statistical Model	U	U	L	L	N	4/30/2024 4/30/2024	N				
2737 TENNYSON PL 16910 WOOD STREET	N/A	N N	J	Unknown		Age of Home / Statistical Model	U .	U U	L I	ı	N A	4/30/2024	N				
1709 CHARLESTON LANE	N/A	N N	1	Unknown		Age of Home / Statistical Model	U	U	L	L	N 4	4/30/2024	N				
16878 HEAD AVENUE	N/A	N N	١	Unknown	1955	Age of Home / Statistical Model	U	U	L	L	N	4/30/2024	N				
1719 CHARLESTON LANE	N/A	N N	N .	Unknown	1923	Age of Home / Statistical Model	U	U	L	L	N .	4/30/2024	N				1
16852 HEAD AVENUE	N/A	N N	١	Unknown		Age of Home / Statistical Model	U	U	L	L	N	4/30/2024	N				
16852 ANTHONY AVENUE	N/A	N N		Unknown		Age of Home / Statistical Model		U 	L		N	4/30/2024	N				
16901 WOOD STREET 16846 ORCHARD RIDGE AVENUE	N/A N/A	N N	J	Unknown		Age of Home / Statistical Model Age of Home / Statistical Model	II	U II	L I	L .	N A	4/30/2024 4/30/2024	N N				
16840 HEAD AVENUE	N/A	N N	1	Unknown		Age of Home / Statistical Model	U	U	L	L	N	4/30/2024	N				
16840 ANTHONY AVENUE	N/A	N N	١	Unknown	1951	Age of Home / Statistical Model	U	U	L	L	N .	4/30/2024	N				
16902 PAGE AVENUE	N/A	N N	١	Unknown	1925	Age of Home / Statistical Model	U	U	L	L	N	4/30/2024	N				
16901 DIXIE HIGHWAY	N/A	N N	١	Unknown		Age of Home / Statistical Model	U	U	L	L	N 4	4/30/2024	N				
1906 WEST 169TH STREET	N/A	N N		Unknown		Age of Home / Statistical Model	U	U	L	L	N A	4/30/2024	N				
16901 PAGE AVENUE 16841 ANTHONY AVENUE	N/A N/A	N N	ı.	Unknown		Age of Home / Statistical Model Age of Home / Statistical Model	U	U	L	L	N .	4/30/2024 4/30/2024	N				
1822 WEST 169TH STREET	N/A	N N	v V	Unknown		Age of Home / Statistical Model	U	UNL	L	L	N .	4/30/2024	N				
16847 WESTERN AVENUE	N/A	N N	١	Unknown		Age of Home / Statistical Model	U	U	L	L	N .	4/30/2024	N				
1705 CHARLESTON LANE	N/A	N N	١	Unknown		Age of Home / Statistical Model	U	U	L	L	1	4/30/2024	N				
1724 WEST 169TH STREET	N/A	N N	1	Unknown		Age of Home / Statistical Model	U	U	L	L	N	4/30/2024	N				
1828 WEST 169TH STREET	N/A	N N	1	Unknown		Age of Home / Statistical Model	U	U	L	L		4/30/2024	N				
16935 LINCOLN STREET	N/A	N N	1	Unknown		Age of Home / Statistical Model	U	U	L	L	N	4/30/2024	N				
16942 JODAVE AVENUE 16837 LINCOLN STREET	N/A N/A	N N		Unknown		Age of Home / Statistical Model Age of Home / Statistical Model	U II	U II	L I	L	N	4/30/2024 4/30/2024	N N				
1727 WEST 168TH STREET	N/A	N N	١	Unknown		Age of Home / Statistical Model	U	U	L	L	N	4/30/2024	N				
16801 TRAPET AVENUE	N/A	N N	N	Unknown		Age of Home / Statistical Model	U	UNL	L	L	N	4/30/2024	N				
16751 WESTERN AVENUE	N/A	N N	١	Unknown	1950	Age of Home / Statistical Model	U	U	L	L	N	4/30/2024	N				
16765 ANTHONY AVENUE	N/A	N N	N	Unknown	1957	Age of Home / Statistical Model	U	U	L	L	N	4/30/2024	N				1
16773 SHEA AVENUE	N/A	N N			nknown	<null> / Statistical Model</null>	U	U	L	L		4/30/2024	N 				
16807 WOOD STREET 16815 ORCHARD RIDGE AVENUE	N/A N/A	N N		Unknown		Age of Home / Statistical Model	U	U	L	L	N	4/30/2024	N				1
16815 ORCHARD RIDGE AVENUE 1706 CHARLESTON LANE	N/A N/A	N N	v J	Unknown		Age of Home / Statistical Model Age of Home / Statistical Model	IJ	UNL	L	L	N	4/30/2024 4/30/2024	N N				
16809 CRANE AVENUE	N/A	N N		Unknown		Age of Home / Statistical Model	U	U	L	L		4/30/2024	N				
16823 WESTERN AVENUE	N/A	N N	N	Unknown		Age of Home / Statistical Model	U	U	L	L	N .	4/30/2024	N				
16820 TRAPET AVENUE	N/A	N N	١ -	Unknown	1949	Age of Home / Statistical Model	U	U	L	L	N	4/30/2024	N				
16781 CRANE AVENUE	N/A	N N	N	Unknown		Age of Home / Statistical Model	U	U	L	L	N	4/30/2024	N				
16822 LINCOLN STREET	N/A	N N		Unknown		Age of Home / Statistical Model	U	U	L	L	N .	4/30/2024	N				
16879 HEAD AVENUE	N/A	N N	N .	Unknown		Age of Home / Statistical Model	U	U	L	L		4/30/2024	N				[
16818 LINCOLN STREET	N/A	IN N	N	Unknown Un	nknown	<null> / Statistical Model</null>	U	υ	L	L	IN 4	4/30/2024	IN	<u> </u>	<u> </u>		1

										Was Galvanized						
Service Address	Lead and Copper Sample site	Is this a high-risk		Year PWS-Owned Year Custo Service Line was Side Service			PWS-Owned Service Line Material	Customer Side Service Line	Classification for Entire Serivice	Service Line Material		Was a Lead Service Line Previously Replaced at	Date Lead Service Line Replaced	Material of Service Line Replacement	Has the customer refused access to the	Date of customer waiver or IDPH notification, if customer refused access
	number.	racility of Areas	Identified Since Last Submitted Inventory	Installed was Insta	led	Pigtail	Line Material	Material	Line	ever downstream of Lead?	Service Line	this Location?	керіасец	керіасетет	property?	to property
16815 BULGER AVENUE	N/A	N	N	Unknown	1955 Age of Home / Statistical Model	U	U	L	L	N	4/30/2024	N				
16814 TRAPET AVENUE	N/A	N	N	Unknown	1952 Age of Home / Statistical Model	U	U	L	L	N	4/30/2024	N				
16883 ORCHARD RIDGE AVENUE	N/A	N	N	Unknown	1952 Age of Home / Statistical Model	U	U	L	L	N	4/30/2024	N				
16727 DIXIE HIGHWAY	N/A	N	N	Unknown	1908 Age of Home / Statistical Model	U	U	L	L	N	4/30/2024	N				
16751 ANTHONY AVENUE	N/A	N	N	Unknown	1959 Age of Home / Statistical Model	U	U	L	L	N	4/30/2024	N				
1724 WEST 168TH STREET	N/A	N	N	Unknown	1924 Age of Home / Statistical Model	U	U	L	L	N	4/30/2024	N				
16865 HEAD AVENUE	N/A	N	N	Unknown	1948 Age of Home / Statistical Model	U	U	L	L	N	4/30/2024	N				
16785 BULGER AVENUE	N/A	N 	N	Unknown	1956 Age of Home / Statistical Model	U	U	L.	L	N 	4/30/2024	N				
16820 HEAD AVENUE 16820 CRANE AVENUE	N/A N/A	N	N	Unknown Unknown	1948 Age of Home / Statistical Model	U	0	L	L	N	4/30/2024 4/30/2024	N				
16849 SHEA AVENUE	N/A	N	N	Unknown	1950 Age of Home / Statistical Model 1962 Age of Home / Statistical Model	11	LINI	ı	L	N N	4/30/2024	N				
16850 TRAPET AVENUE	N/A	N	N	Unknown	1949 Age of Home / Statistical Model	U	II	1	ı	N	4/30/2024	N				1
16859 BULGER AVENUE	N/A	N	N	Unknown	1955 Age of Home / Statistical Model	U	U	L	L	N	4/30/2024	N				
16762 HEAD AVENUE	N/A	N	N	Unknown	1948 Age of Home / Statistical Model	U	U	L	L	N	4/30/2024	N				1
16820 ANTHONY AVENUE	N/A	N	N	Unknown	1955 Age of Home / Statistical Model	U	U	L	L	N	4/30/2024	N				
16762 ANTHONY AVENUE	N/A	N	N	Unknown	1957 Age of Home / Statistical Model	U	U	L	L	N	4/30/2024	N				
16847 ORCHARD RIDGE AVENUE	N/A	N	N	Unknown	1952 Age of Home / Statistical Model	U	U	L	L	N	4/30/2024	N				
16965 ORCHARD RIDGE AVENUE	N/A	N	N	Unknown	1963 Age of Home / Statistical Model	U	UNL	L	L	N	4/30/2024	N				ļ
16784 SHEA AVENUE	N/A	N	N	Unknown	1948 Age of Home / Statistical Model	U	U	L	L	N	4/30/2024	N				
1726 WEST 168TH STREET	N/A	N	N	Unknown	1926 Age of Home / Statistical Model	U	U	L	L	N	4/30/2024	N				
16771 ORCHARD RIDGE AVENUE	N/A	N	N	Unknown	1951 Age of Home / Statistical Model	U	U	L	L	N	4/30/2024	N				
16738 ORCHARD RIDGE AVENUE	N/A	N 	N	Unknown	1950 Age of Home / Statistical Model	U	U	L.	L	N 	4/30/2024	N				
16744 TRAPET AVENUE	N/A	N	N	Unknown	1951 Age of Home / Statistical Model	U			L	N	4/30/2024	N				
16750 TRAPET AVENUE 16745 HEAD AVENUE	N/A N/A	N	N N	Unknown Unknown	1949 Age of Home / Statistical Model 1948 Age of Home / Statistical Model	U	0	L	L	N N	4/30/2024 4/30/2024	N				
16762 TRAPET AVENUE	N/A	N	N	Unknown	1956 Age of Home / Statistical Model	U U	11	1	ı	N	4/30/2024	N				
16759 CRANE AVENUE	N/A	N	N	Unknown	1950 Age of Home / Statistical Model	U	U	L	L	N	4/30/2024	N				
1711 WEST 168TH STREET	N/A	N	N	Unknown	1923 Age of Home / Statistical Model	U	U	L	L	N	4/30/2024	N				
16812 BULGER AVENUE	N/A	N	N	Unknown	1948 Age of Home / Statistical Model	U	U	L	L	N	4/30/2024	N				
16712 LINCOLN STREET	N/A	N	N	Unknown	1914 Age of Home / Statistical Model	U	U	L	L	N	4/30/2024	N				
16725 ORCHARD RIDGE AVENUE	N/A	N	N	Unknown	1957 Age of Home / Statistical Model	U	U	L	L	N	4/30/2024	N				
16825 HEAD AVENUE	N/A	N	N	Unknown	1947 Age of Home / Statistical Model	U	U	L	L	N	4/30/2024	N				1
16744 HEAD AVENUE	N/A	N	N	Unknown	1949 Age of Home / Statistical Model	U	U	L	L	N	4/30/2024	N				1
16742 CRANE AVENUE	N/A	N	N	Unknown	1954 Age of Home / Statistical Model	U	U	L	L	N	4/30/2024	N				
16776 SHEA AVENUE	N/A	N	N	Unknown	1929 Age of Home / Statistical Model	U	U	L	L	N	4/30/2024	N				
16741 WOOD STREET	N/A	N	N 	Unknown	1923 Age of Home / Statistical Model	U	U	L	L	N 	4/30/2024	N				
16778 ORCHARD RIDGE AVENUE 16802 LINCOLN STREET	N/A N/A	N	N	Unknown Unknown	1950 Age of Home / Statistical Model <null> / Statistical Model</null>	U	0	L	L	N	4/30/2024 4/30/2024	N				
16815 WESTERN AVENUE	N/A	N	N	Unknown	1952 Age of Home / Statistical Model	11	U	ı	L	N N	4/30/2024	N				
16732 WOOD STREET	N/A	N	N	Unknown	1930 Age of Home / Statistical Model	II.	li li	1	ı	N	4/30/2024	N				
16729 DIXIE HIGHWAY	N/A	N		Unknown	1921 Age of Home / Statistical Model	U	U	L	L	N	4/30/2024	N				
16765 ORCHARD RIDGE AVENUE	N/A	N	N	Unknown	1955 Age of Home / Statistical Model	U	U	L	L	N	4/30/2024	N				
16771 SHEA AVENUE	N/A	N	N	Unknown	1954 Age of Home / Statistical Model	U	U	L	L	N	4/30/2024	N				
16771 CRANE AVENUE	N/A	N	N	Unknown	1951 Age of Home / Statistical Model	U	U	L	L	N	4/30/2024	N				
16815 WOOD STREET	N/A	N	N	Unknown	1923 Age of Home / Statistical Model	U	U	L	L	N	4/30/2024	N				1
1836 WEST 169TH STREET	N/A	N	N	Unknown	1926 Age of Home / Statistical Model	U	U	L	L	N	4/30/2024	N				——
1720 CHARLESTON LANE	N/A	N	N	Unknown	1962 Age of Home / Statistical Model	U	UNL	L	L	N	4/30/2024	N				+
1725 CHARLESTON LANE	N/A	N		Unknown	1924 Age of Home / Statistical Model	U	U	L	L	N	4/30/2024	N				
16851 LINCOLN STREET	N/A	N	N	Unknown	1939 Age of Home / Statistical Model	U	U	L	L	N	4/30/2024	N				
1729 CHARLESTON LANE	N/A	N N	N	Unknown	1974 Age of Home / Statistical Model	U	UNL	L L	L	N N	4/30/2024	IN N				
16959 ANTHONY AVENUE 16955 JODAVE AVENUE	N/A N/A	N	N	Unknown Unknown	1943 Age of Home / Statistical Model 1954 Age of Home / Statistical Model	II	U U	ı	ı	N	4/30/2024 4/30/2024	N				
1838 WEST 169TH STREET	N/A	N	N	Unknown	1926 Age of Home / Statistical Model	U	U	L	L	N	4/30/2024	N				
16842 LINCOLN STREET	N/A	N	N	Unknown	1955 Age of Home / Statistical Model	U	U	L	Ĺ	N	4/30/2024	N				
16954 WOOD STREET	N/A	N	N	Unknown	1924 Age of Home / Statistical Model	U	U	L	L	N	4/30/2024	N				
16959 WESTERN AVENUE	N/A	N	N	Unknown	1928 Age of Home / Statistical Model	U	U	L	L	N	4/30/2024	N				
16843 LINCOLN STREET	N/A	N	N	Unknown	1923 Age of Home / Statistical Model	U	U	L	L	N	4/30/2024	N				
16958 TRAPET AVENUE	N/A	N	N	Unknown	2006 Age of Home / Statistical Model	U	UNL	L	L	N	4/30/2024	N				-
16962 PAGE AVENUE	N/A	N	N	Unknown	1948 Age of Home / Statistical Model	U	U	L	L	N	4/30/2024	N				1
16838 LINCOLN STREET	N/A	N	N	Unknown	1913 Age of Home / Statistical Model	U	U	L	L	N	4/30/2024	N				——
16858 SHEA AVENUE	N/A	N	N	Unknown	1956 Age of Home / Statistical Model	U	U	L	L	N	4/30/2024	N				+
16963 PAGE AVENUE	N/A	N	N 	Unknown	1918 Age of Home / Statistical Model	U	U	L	L .	N	4/30/2024	N				
16962 SHEA AVENUE	N/A	N	N	Unknown	1923 Age of Home / Statistical Model	U	U	L	L	N	4/30/2024	N				

	Lead and Copper	Service Line New	y Year PWS-Owned Year Cu	stomer	Carranali/	DIA/C Occurred Complete	Customer Side	Classification for	Was Galvanized	Date Customer	Was a Lead Service Line	Bata Land Carrier Harr		Has the customer	Date of customer waiver
Service Address	Sample site			Identification	Gooseneck/ Pigtail	PWS-Owned Service Line Material	Service Line	Entire Serivice	Service Line Material ever downstream of	Notified of Lead	Previously Replaced at this Location?	Replaced	Material of Service Line Replacement	refused access to the	or IDPH notification, if customer refused access
	number.	Submitted invent	Installed was Ins	talled			Material	Line	Lead?	Service Line	this Location?			property?	to property
1928 WEST 169TH STREET	N/A	N N	Unknown	1939 Age of Home / Statistical Model	U	U	L	L	N	4/30/2024	N				
1740 WEST 169TH STREET	N/A	N N	Unknown	1958 Age of Home / Statistical Model	U	U	L	L	N	4/30/2024	N				
16909 LINCOLN STREET	N/A	N N	Unknown	1949 Age of Home / Statistical Model	U	U	L	L	N	4/30/2024	N				
16917 SHEA AVENUE	N/A	N N	Unknown Unknown	<null> / Statistical Model</null>	U	U	L	L	N	4/30/2024	N				
16920 BULGER AVENUE	N/A	N N	Unknown	1928 Age of Home / Statistical Model	U	U	L	L	N	4/30/2024	N				
16918 ORCHARD RIDGE AVENUE	N/A	N N	Unknown	1972 Age of Home / Statistical Model 1940 Age of Home / Statistical Model	U	UNL	L	<u>L</u>	N 	4/30/2024	N				
16926 PAGE AVENUE 16939 WOOD STREET	N/A N/A	N N	Unknown Unknown	1897 Age of Home / Statistical Model 1897 Age of Home / Statistical Model	U	11	L	L	N N	4/30/2024 4/30/2024	N				
16908 JODAVE AVENUE	N/A	N N	Unknown	1927 Age of Home / Statistical Model	U	U	L	L	N	4/30/2024	N				
16911 HEAD AVENUE	N/A	N N	Unknown	1924 Age of Home / Statistical Model	U	U	L	L	N	4/30/2024	N				
16906 ORCHARD RIDGE AVENUE	N/A	N N	Unknown	1972 Age of Home / Statistical Model	U	UNL	L	L	N	4/30/2024	N				
16745 WOOD STREET	N/A	N N	Unknown	1942 Age of Home / Statistical Model	U	U	L	L	N	4/30/2024	N				
16801 LINCOLN STREET	N/A	N N	Unknown	1949 Age of Home / Statistical Model	U	U	L	L	N	4/30/2024	N				
1720 WEST 168TH STREET 17202 HOLMES AVE	N/A N/A	N N	Unknown Unknown	1927 Age of Home / Statistical Model 1959 Age of Home / Statistical Model	U	U	L	L	N	4/30/2024 4/30/2024	N				
17117 HOLMES AVE	N/A	N N	Unknown	1957 Age of Home / Statistical Model	U U	U U	L.	ı	N	4/30/2024	N				
16765 LINCOLN STREET	N/A	N N	Unknown	1928 Age of Home / Statistical Model	U	U	L	L	N	4/30/2024	N				
16735 DIXIE HIGHWAY	N/A	N N	Unknown	1943 Age of Home / Statistical Model	U	U	L	L	N	4/30/2024	N				
16810 DIXIE HIGHWAY	N/A	N N	Unknown	1948 Age of Home / Statistical Model	U	U	L	L	N	4/30/2024	N				
1719 WEST 168TH STREET	N/A	N N	Unknown	1962 Age of Home / Statistical Model	U	UNL	L	L	N	4/30/2024	N				
1933 WEST 169TH STREET	N/A	N N	Unknown	1951 Age of Home / Statistical Model	U	U	L	L	N	4/30/2024	N				
1723 WEST 168TH STREET 16824 LINCOLN STREET	N/A N/A	N N	Unknown	1923 Age of Home / Statistical Model 1922 Age of Home / Statistical Model	U	U	L	L	N	4/30/2024 4/30/2024	N				
1733 CHARLESTON LANE	N/A	N N	Unknown	1974 Age of Home / Statistical Model	U U	UNI	L.	L I	N	4/30/2024	N				
16853 SHEA AVENUE	N/A	N N	Unknown	1951 Age of Home / Statistical Model	U	U	L	L	N	4/30/2024	N				
16803 SHEA AVENUE	N/A	N N	Unknown	1951 Age of Home / Statistical Model	U	U	L	L	N	4/30/2024	N				
16906 SHEA AVENUE	N/A	N N	Unknown	1918 Age of Home / Statistical Model	U	U	L	L	N	4/30/2024	N				
16901 CRANE AVENUE	N/A	N N	Unknown	1948 Age of Home / Statistical Model	U	U	L	L	N	4/30/2024	N				
16900 HEAD AVENUE	N/A	N N	Unknown	1947 Age of Home / Statistical Model	U	U	L	L	N	4/30/2024	N				
1720 WEST 169TH STREET	N/A	N N	Unknown	1950 Age of Home / Statistical Model	U	U 	L .	<u>L</u>	N 	4/30/2024	N 				
16821 SHEA AVENUE 16865 SHEA AVENUE	N/A N/A	N N	Unknown Unknown	1952 Age of Home / Statistical Model 1951 Age of Home / Statistical Model	lu lu	U	L	L	N	4/30/2024 4/30/2024	N				
1716 WEST 169TH STREET	N/A	N N	Unknown	1923 Age of Home / Statistical Model	U	U	L	L	N	4/30/2024	N				
16922 ANTHONY AVENUE	N/A	N N	Unknown	1955 Age of Home / Statistical Model	U	U	L	L	N	4/30/2024	N				
16934 WINCHESTER AVENUE	N/A	N N	Unknown	1939 Age of Home / Statistical Model	U	U	L	L	N	4/30/2024	N				
16838 WOOD STREET	N/A	N N	Unknown	1918 Age of Home / Statistical Model	U	U	L	L	N	4/30/2024	N				
16907 LINCOLN STREET	N/A	N N	Unknown	1908 Age of Home / Statistical Model	U	U	L	L	N	4/30/2024	N				1
1710 WEST 169TH STREET	N/A	N N	Unknown	1923 Age of Home / Statistical Model	U	U	L	L	N	4/30/2024	N				
16910 LINCOLN STREET	N/A	N N	Unknown	1942 Age of Home / Statistical Model	U	U	L .	L	N 	4/30/2024	N				
16916 CRANE AVENUE 16951 WINCHESTER AVENUE	N/A N/A	N N	Unknown	1918 Age of Home / Statistical Model 1925 Age of Home / Statistical Model	11	U U	L	L	N	4/30/2024 4/30/2024	N				
17059 CRANE AVENUE	N/A	N N	Unknown	1937 Age of Home / Statistical Model	U	U	L	L	N	4/30/2024	N				
17025 HEAD AVENUE	N/A	N N	Unknown	1972 Age of Home / Statistical Model	U	UNL	L	L	N	4/30/2024	N				
17034 JODAVE AVENUE	N/A	N N	Unknown	1930 Age of Home / Statistical Model	U	U	L	L	N	4/30/2024	N				
17050 ANTHONY AVENUE	N/A	N N	Unknown	1962 Age of Home / Statistical Model	U	UNL	L	L	N	4/30/2024	N				
17027 ANTHONY AVENUE	N/A	N N	Unknown	1946 Age of Home / Statistical Model	U	U	L	L	N	4/30/2024	N				
17068 PARK AVENUE	N/A	N N	Unknown Unknown	<null> / Statistical Model</null>	U	U	L	L	N	4/30/2024	N				
17035 WINCHESTER AVENUE 17054 WINCHESTER AVENUE	N/A N/A	N N	Unknown Unknown	1924 Age of Home / Statistical Model 1942 Age of Home / Statistical Model	11	U	L	L	N	4/30/2024 4/30/2024	N				
2321 WEST 170TH STREET	N/A	N N	Unknown Unknown	<null> / Statistical Model</null>	U	U	L	L	N	4/30/2024	N				
17022 ANTHONY AVENUE	N/A	N N	Unknown	1920 Age of Home / Statistical Model	U	U	L	L	N	4/30/2024	N				
2114 WEST 170TH STREET	N/A	N N	Unknown	1937 Age of Home / Statistical Model	U	U	L	L	N	4/30/2024	N				
17023 SHEA AVENUE	N/A	N N	Unknown	1933 Age of Home / Statistical Model	U	U	L	L	N	4/30/2024	N				
17022 SHEA AVENUE	N/A	N N	Unknown	1893 Age of Home / Statistical Model	U	U	L	L	N	4/30/2024	N				
17088 BULGER AVENUE	N/A N/A	N N	Unknown	1960 Age of Home / Statistical Model	U	U	L	L	N	4/30/2024	N				
17069 ORCHARD RIDGE AVENUE 17092 HEAD AVENUE	N/A N/A	N N	Unknown	1924 Age of Home / Statistical Model 1925 Age of Home / Statistical Model	II	U	ı	L	N	4/30/2024 4/30/2024	N				
17092 HEAD AVENUE 17042 ANTHONY AVENUE	N/A	N N	Unknown	1954 Age of Home / Statistical Model	U	U	L	L	N	4/30/2024	N				
17050 LINCOLN STREET	N/A	N N	Unknown	1903 Age of Home / Statistical Model	U	U	L	L	N	4/30/2024	N				
17056 WINCHESTER AVENUE	N/A	N N	Unknown	1924 Age of Home / Statistical Model	U	U	L	L	N	4/30/2024	N				
17089 TRAPET AVENUE	N/A	N N	Unknown	1948 Age of Home / Statistical Model	U	U	L	L	N	4/30/2024	N				
17093 BULGER AVENUE	N/A	N N	Unknown	1940 Age of Home / Statistical Model	U	U	L	L	N	4/30/2024	N				
17088 CRANE AVENUE	N/A	N N	Unknown	1930 Age of Home / Statistical Model	U	Įυ	<u>[L</u>	L	N	4/30/2024	N		I		ı

	Lead and Copper	Is this a high-risk		Year PWS-Owned		Source of Information Used for Service Line	Gooseneck/	PWS-Owned Service	Customer Side		Was Galvanized Service Line Material	Date Customer		Date Lead Service Line	Material of Service Line	Has the customer	Date of customer waiver or IDPH notification, if
Service Address	Sample site number.	Facility or Area?	Identified Since Last Submitted Inventory	Service Line was S	Side Service Line was Installed	Identification	Pigtail	Line Material	Service Line Material	Entire Serivice Line	ever downstream of	Notified of Lead Service Line	Previously Replaced at this Location?	Replaced	Replacement	refused access to the property?	customer refused access to property
											Lead?						to property
17081 SHEA AVENUE	N/A	N	N	Unknown	1996	Age of Home / Statistical Model	U	UNL	L	L	N	4/30/2024	N				
17091 ORCHARD RIDGE AVENUE	N/A	N	N	Unknown		Age of Home / Statistical Model	U	U	L	L	N	4/30/2024	N				
17081 HEAD AVENUE	N/A	N	N	Unknown	+	Age of Home / Statistical Model	U 	U	L	L	N 	4/30/2024	N 				
17050 JODAVE AVENUE 17069 JODAVE AVENUE	N/A N/A	N	N	Unknown		Age of Home / Statistical Model Age of Home / Statistical Model	U	U	L	L	N	4/30/2024 4/30/2024	N				
17076 BULGER AVENUE	N/A	N	N	Unknown		Age of Home / Statistical Model	U	U	L	L	N	4/30/2024	N				
16901 WESTERN AVENUE	N/A	N	N	Unknown		Age of Home / Statistical Model	U	UNL	L	L	N	4/30/2024	N				
16879 WESTERN AVENUE	N/A	N	N	Unknown	1949	Age of Home / Statistical Model	U	U	L	L	N	4/30/2024	N				
16927 HEAD AVENUE	N/A	N	N	Unknown	1951	Age of Home / Statistical Model	U	U	L	L	N	4/30/2024	N				1
16884 DIXIE HIGHWAY	N/A	N	N	Unknown		Age of Home / Statistical Model	U	U	L	L	N	4/30/2024	N				1
16876 HEAD AVENUE	N/A	N	N	Unknown		Age of Home / Statistical Model	U 	U	L	L .	N 	4/30/2024	N				
16872 CRANE AVENUE 16881 SHEA AVENUE	N/A N/A	N	N	Unknown		Age of Home / Statistical Model Age of Home / Statistical Model	U	U	L	L	N	4/30/2024 4/30/2024	N				
16955 TRAPET AVENUE	N/A	N	N	Unknown		Age of Home / Statistical Model Age of Home / Statistical Model	II	UNL	1	L	N	4/30/2024	N				
16915 PAGE AVENUE	N/A	N	N	Unknown		Age of Home / Statistical Model	U	U	L	L	N	4/30/2024	N				
16938 LINCOLN STREET	N/A	N	N	Unknown		Age of Home / Statistical Model	U	U	L	L	N	4/30/2024	N				
16877 ANTHONY AVENUE	N/A	N	N	Unknown		Age of Home / Statistical Model	U	U	L	L	N	4/30/2024	N				
16880 SHEA AVENUE	N/A	N	N	Unknown	1955	Age of Home / Statistical Model	U	U	L	L	N	4/30/2024	N				1
16910 SHEA AVENUE	N/A	N	N	Unknown	+	Age of Home / Statistical Model	U	U	L	L	N	4/30/2024	N				1
1706 WEST 169TH STREET	N/A	N	N	Unknown		Age of Home / Statistical Model	U	U	L	L	N	4/30/2024	N				
16947 LINCOLN STREET	N/A	N	N	Unknown		Age of Home / Statistical Model	U	U	L	L	N 	4/30/2024	N				
16954 LINCOLN STREET	N/A N/A	N	N	Unknown		Age of Home / Statistical Model	U	U	L	L	N	4/30/2024	N				
16919 WOOD STREET 16801 ORCHARD RIDGE AVENUE	N/A	N	N	Unknown		Age of Home / Statistical Model Age of Home / Statistical Model	U	U	L	L	N	4/30/2024 4/30/2024	N				
1728 CHARLESTON LANE	N/A	N	N	Unknown		Age of Home / Statistical Model	II	U	l	L	N	4/30/2024	N				
16956 TRAPET AVENUE	N/A	N	N	Unknown		Age of Home / Statistical Model	U	UNL	L	L	N	4/30/2024	N				
16815 CRANE AVENUE	N/A	N	N	Unknown	1950	Age of Home / Statistical Model	U	U	L	L	N	4/30/2024	N				
16888 TRAPET AVENUE	N/A	N	N	Unknown	1956	Age of Home / Statistical Model	U	U	L	L	N	4/30/2024	N				
1914 WEST 169TH STREET	N/A	N	N	Unknown	1926	Age of Home / Statistical Model	U	U	L	L	N	4/30/2024	N				
16873 CRANE AVENUE	N/A	N	N	Unknown		Age of Home / Statistical Model	U	U	L	L	N	4/30/2024	N				
16962 WOOD STREET	N/A	N	N	Unknown		Age of Home / Statistical Model	U	U	L	L	N	4/30/2024	N				
16863 ORCHARD RIDGE AVENUE	N/A	N	N	Unknown		Age of Home / Statistical Model Age of Home / Statistical Model	U	U	L	L	N	4/30/2024 4/30/2024	N				
1910 WEST 169TH STREET 16955 LINCOLN STREET	N/A N/A	N	N	Unknown		Age of Home / Statistical Model	11	11	L	L	N	4/30/2024	N				
1824 WEST 169TH STREET	N/A	N	N	Unknown		Age of Home / Statistical Model	U	U	L	L	N	4/30/2024	N				
16918 PAGE AVENUE	N/A	N	N	Unknown		Age of Home / Statistical Model	U	U	L	L	N	4/30/2024	N				
16939 LINCOLN STREET	N/A	N	N	Unknown	1903	Age of Home / Statistical Model	U	U	L	L	N	4/30/2024	N				
16957 PAGE AVENUE	N/A	N	N	Unknown	1924	Age of Home / Statistical Model	U	U	L	L	N	4/30/2024	N				
1730 WEST 170TH STREET	N/A	N	N	Unknown	1913	Age of Home / Statistical Model	U	U	L	L	N	4/30/2024	N				
16913 JODAVE AVENUE	N/A	N	N	Unknown		Age of Home / Statistical Model	U	U	L	L	N	4/30/2024	N				
16911 WOOD STREET	N/A	N	N	Unknown	+	Age of Home / Statistical Model	U	U	<u>L</u>	L	N	4/30/2024	N				
1713 CHARLESTON LANE	N/A	N	N	Unknown		Age of Home / Statistical Model	U	U	L	L	N	4/30/2024	N				
16880 ANTHONY AVENUE 16921 CRANE AVENUE	N/A N/A	N	N	Unknown		Age of Home / Statistical Model Age of Home / Statistical Model	II	U U	l	ı	N	4/30/2024 4/30/2024	N				
16919 WESTERN AVENUE	N/A	N	N	Unknown		Age of Home / Statistical Model	U	UNL	L	L	N	4/30/2024	N				
16883 SHEA AVENUE	N/A	N	N	Unknown		Age of Home / Statistical Model	U	U	L	L	N	4/30/2024	N				
16913 WESTERN AVENUE	N/A	N	N	Unknown		Age of Home / Statistical Model	U	UNL	L	L	N	4/30/2024	N	-		-	_
16938 SHEA AVENUE	N/A	N	N	Unknown	1973	Age of Home / Statistical Model	U	UNL	L	L	N	4/30/2024	N				<u> </u>
16900 ORCHARD RIDGE AVENUE	N/A	N	N	Unknown	+	Age of Home / Statistical Model	U	UNL	L	L	N	4/30/2024	N				
16930 ANTHONY AVENUE	N/A	N	N	Unknown		Age of Home / Statistical Model	U	U	L	L	N	4/30/2024	N				
16911 ANTHONY AVENUE	N/A	N	N	Unknown		Age of Home / Statistical Model	U	U	L	L	N 	4/30/2024	N				
16938 ORCHARD RIDGE AVENUE 16933 ORCHARD RIDGE AVENUE	N/A N/A	N	N	Unknown		Age of Home / Statistical Model Age of Home / Statistical Model	II .	LINI	L	L	N	4/30/2024 4/30/2024	N N				
16933 ORCHARD RIDGE AVENUE	N/A	N	N	Unknown		Age of Home / Statistical Model Age of Home / Statistical Model	U	U	L	L	N	4/30/2024	N				
16865 ANTHONY AVENUE	N/A	N	N	Unknown		Age of Home / Statistical Model	U	U	L	L	N	4/30/2024	N				
16948 HEAD AVENUE	N/A	N	N	Unknown		Age of Home / Statistical Model	U	U	L	L	N	4/30/2024	N				
16942 HEAD AVENUE	N/A	N	N	Unknown		Age of Home / Statistical Model	U	U	L	L	N	4/30/2024	N				
16951 TRAPET AVENUE	N/A	N	N	Unknown	1953	Age of Home / Statistical Model	U	U	L	L	N	4/30/2024	N				
16958 ORCHARD RIDGE AVENUE	N/A	N	N	Unknown		Age of Home / Statistical Model	U	U	L	L	N	4/30/2024	N				
16942 ORCHARD RIDGE AVENUE	N/A	N	N	Unknown		Age of Home / Statistical Model	U	U	L	L	N	4/30/2024	N				
16949 SHEA AVENUE	N/A	N	N	Unknown		Age of Home / Statistical Model	U	U	L	L	N	4/30/2024	N				
16935 CRANE AVENUE	N/A	N	N	Unknown		Age of Home / Statistical Model	U	U	L	L	N	4/30/2024	N N				
16939 TRAPET AVENUE	N/A	IN	IN	Unknown	1953	Age of Home / Statistical Model	U	U	L	L	IN	4/30/2024	IN				

	Lead and Copper	Is this a high-risk	ce Line Newly Ye	ear PWS-Owned	Year Customer	Source of Information Used for Service Line	Gooseneck/	PWS-Owned Service	Customer Side	Classification for	Was Galvanized Service Line Material	Date Customer	Was a Lead Service Line	Data Land Sarvica Lina	Material of Service Line	Has the customer	Date of customer waiver
Service Address	Sample site number.	Facility or Area?	fied Since Last S	Service Line was Si Installed	ide Service Line was Installed	Identification	Pigtail	Line Material	Service Line Material	Entire Serivice Line	ever downstream of	Notified of Lead Service Line	Previously Replaced at this Location?	Replaced	Replacement	refused access to the property?	or IDPH notification, if customer refused access
	number.	5.251	,	mstalled	was installed				iviateriai	Line	Lead?	Service Line	tilis Location:			property:	to property
2330 WEST 170TH STREET	N/A	N N	Uı	nknown	1947	Age of Home / Statistical Model	U	U	L	L	N	4/30/2024	N				
2234 WEST 170TH STREET	N/A	N N	Uı	nknown		Age of Home / Statistical Model	U	U	L	L	N	4/30/2024	N				
16942 ANTHONY AVENUE	N/A	N N	Uı	nknown	1974	Age of Home / Statistical Model	U	UNL	L	L	N	4/30/2024	N				
2110 WEST 170TH STREET	N/A	N N		nknown		Age of Home / Statistical Model	U	U	L	L	N	4/30/2024	N				
16915 ORCHARD RIDGE AVENUE	N/A	N N		nknown		Age of Home / Statistical Model	U 	UNL 	L		N 	4/30/2024	N 				
2022 WEST 170TH STREET 2320 WEST 170TH STREET	N/A N/A	N N		nknown		Age of Home / Statistical Model Age of Home / Statistical Model	U II	U U	L I	L L	N N	4/30/2024 4/30/2024	N N				
2034 WEST 170TH STREET	N/A	N N		nknown		Age of Home / Statistical Model	U	U	L	L	N	4/30/2024	N				
16950 CRANE AVENUE	N/A	N N		nknown		Age of Home / Statistical Model	U	UNL	L	L	N	4/30/2024	N				
16960 CRANE AVENUE	N/A	N N	Uı	nknown	1972	Age of Home / Statistical Model	U	UNL	L	L	N	4/30/2024	N				
16907 WESTERN AVENUE	N/A	N N		nknown	1972	Age of Home / Statistical Model	U	UNL	L	L	N	4/30/2024	N				
16935 TRAPET AVENUE	N/A	N N		nknown		Age of Home / Statistical Model	U	U	L	L	N	4/30/2024	N				
16945 HEAD AVENUE 2226 WEST 170TH STREET	N/A N/A	N N		nknown		Age of Home / Statistical Model Age of Home / Statistical Model	U	U	L	L	N	4/30/2024 4/30/2024	N				
2030 WEST 170TH STREET	N/A	N N		nknown		Age of Home / Statistical Model	IJ	U	ı	ı	N	4/30/2024	N				
16703 LINCOLN STREET	N/A	N N		nknown		Age of Home / Statistical Model	U	U	L	L	N	4/30/2024	N				
2230 WEST 170TH STREET	N/A	N N	Uı	nknown	1950	Age of Home / Statistical Model	U	U	L	L	N	4/30/2024	N				
16704 LINCOLN STREET	N/A	N N	Uı	nknown	1922	Age of Home / Statistical Model	U	U	L	L	N	4/30/2024	N				
17045 WOOD STREET	N/A	N N	Uı	nknown		Age of Home / Statistical Model	U	U	L	L	N	4/30/2024	N				
17060 DIXIE HIGHWAY	N/A	N N		nknown		Age of Home / Statistical Model	U	U	L	L	N	4/30/2024	N				
17041 WINCHESTER AVENUE	N/A N/A	N N		nknown		Age of Home / Statistical Model Age of Home / Statistical Model	U	UNL	L	L	N	4/30/2024 4/30/2024	N				
17072 SHEA AVENUE 17070 ORCHARD RIDGE AVENUE	N/A N/A	N N		nknown		Age of Home / Statistical Model Age of Home / Statistical Model	U	LINI	L	L .	N	4/30/2024	N				
16756 LINCOLN STREET	N/A	N N		nknown		Age of Home / Statistical Model	U	U	L	L	N	4/30/2024	N				
16938 PAULINA STREET	N/A	N N	Uı	nknown Ur	nknown	<null> / Statistical Model</null>	U	U	L	L	N	4/30/2024	N				
1818 WEST 170TH STREET	N/A	N N	Uı	nknown	1926	Age of Home / Statistical Model	U	U	L	L	N	4/30/2024	N				
16934 PAULINA STREET	N/A	N N	Uı	nknown Ur	nknown	<null> / Statistical Model</null>	U	U	L	L	N	4/30/2024	N				
17090 WOOD STREET	N/A	N N			nknown	<null> / Statistical Model</null>	U	U	L	L	N	4/30/2024	N				
17084 HEAD AVENUE	N/A	N N		nknown		Age of Home / Statistical Model	U	U	L	L	N	4/30/2024	N				
17068 ORCHARD RIDGE AVENUE 1716 WEST 168TH STREET	N/A	N N		nknown Ur		<null> / Statistical Model Age of Home / Statistical Model</null>	U	U	L	L	N	4/30/2024 4/30/2024	N				
16774 DIXIE HIGHWAY	N/A	N N		nknown		Age of Home / Statistical Model	II	II	ı	ı	N	4/30/2024	N				
16770 DIXIE HIGHWAY	N/A	N N		nknown		Age of Home / Statistical Model	U	U	L	L	N	4/30/2024	N				
16760 LINCOLN STREET	N/A	N N	Uı	nknown	1918	Age of Home / Statistical Model	U	U	L	L	N	4/30/2024	N				
16758 LINCOLN STREET	N/A	N N	Uı	nknown Ur	nknown	<null> / Statistical Model</null>	U	U	L	L	N	4/30/2024	N				
16754 LINCOLN STREET	N/A	N N	Uı	nknown	1926	Age of Home / Statistical Model	U	U	L	L	N	4/30/2024	N				
17081 LINCOLN STREET	N/A	N N		nknown		Age of Home / Statistical Model	U	U	L	L	N	4/30/2024	N				
17069 LINCOLN STREET	N/A N/A	N N		nknown		Age of Home / Statistical Model <null> / Statistical Model</null>	U	UNL	L	L	N	4/30/2024 4/30/2024	N				
17080 WOOD STREET 17093 JODAVE AVENUE	N/A N/A	N N		nknown Ur	nknown 1985	Age of Home / Statistical Model	U II	LINI	L I	L	N	4/30/2024	N				
17093 LINCOLN STREET	N/A	N N		nknown		Age of Home / Statistical Model	U	U	L	L	N	4/30/2024	N				
16860 HEAD AVENUE	N/A	N N		nknown		Age of Home / Statistical Model	U	U	L	L	N	4/30/2024	N				
16915 WINCHESTER AVENUE	N/A	N N	Uı	nknown		Age of Home / Statistical Model	U	U	L	L	N	4/30/2024	N				
16939 WINCHESTER AVENUE	N/A	N N		nknown		Age of Home / Statistical Model	U	U	L	L	N	4/30/2024	N				
16919 WINCHESTER AVENUE	N/A	N N		nknown		Age of Home / Statistical Model	U	U	L	L	N	4/30/2024	N				
16942 WINCHESTER AVENUE 16732 CRANE AVENUE	N/A N/A	N N		nknown		Age of Home / Statistical Model	U	U	L		N	4/30/2024	N				
16732 CRANE AVENUE 16733 ANTHONY AVENUE	N/A N/A	N N		nknown		Age of Home / Statistical Model Age of Home / Statistical Model	IJ	U	L	L	N	4/30/2024 4/30/2024	N				
16733 SHEA AVENUE	N/A	N N		nknown		Age of Home / Statistical Model	U	U	L	L	N	4/30/2024	N				
16743 TRAPET AVENUE	N/A	N N	Uı	nknown		Age of Home / Statistical Model	U	U	L	L	N	4/30/2024	N				
16833 BULGER AVENUE	N/A	N N	Uı	nknown	1951	Age of Home / Statistical Model	U	U	L	L	N	4/30/2024	N				
16739 ANTHONY AVENUE	N/A	N N		nknown		Age of Home / Statistical Model	U	U	L	L	N	4/30/2024	N				1
16743 ORCHARD RIDGE AVENUE	N/A	N N		nknown		Age of Home / Statistical Model	U	U	L	L	N	4/30/2024	N				
17092 JODAVE AVENUE 17076 WOOD STREET	N/A N/A	N N		nknown		Age of Home / Statistical Model Age of Home / Statistical Model	U II	U II	L	L .	N	4/30/2024 4/30/2024	N N				
17076 WOOD STREET 17081 JODAVE AVENUE	N/A	N N		nknown		Age of Home / Statistical Model	U	U	L	L	N	4/30/2024	N				
17077 JODAVE AVENUE	N/A	N N		nknown		Age of Home / Statistical Model	U	U	L	L	N	4/30/2024	N				1
17073 WOOD STREET	N/A	N N		nknown		Age of Home / Statistical Model	U	U	L	L	N	4/30/2024	N				
17103 WHITMAN AVE	N/A	N N	Uı	nknown	1966	Age of Home / Statistical Model	U	UNL	L	L	N	4/30/2024	N				
2800 W 175TH ST	N/A	N N	Uı	nknown		Age of Home / Statistical Model	U	UNL	L	L	N	4/30/2024	N				
17411 HOLMES AVE	N/A	N N		nknown		Age of Home / Statistical Model	U	U	L	L	N	4/30/2024	N				
17201 HIGHLAND AVE	N/A	N N		nknown		Age of Home / Statistical Model	U	U	L	L	N	4/30/2024	N				
2800 LEXINGTON DR	N/A	IN N	Uı	nknown	1965	Age of Home / Statistical Model	υ	UNL	L	L	IN	4/30/2024	IN				<u>i</u>

	Lead and Copper	Is this a high-risk		Year PWS-Owned		Source of Information Used for Service Line	Gooseneck/	PWS-Owned Service	Customer Side	Classification for	Was Galvanized Service Line Material		Was a Lead Service Line	Date Lead Service Line	Material of Service Line	Has the customer	Date of customer waiver or IDPH notification, if
Service Address	Sample site number.	Facility or Area?	Identified Since Last Submitted Inventory	Service Line was Installed	Side Service Line was Installed	Identification	Pigtail	Line Material	Service Line Material	Entire Serivice Line	ever downstream of	Notified of Lead Service Line	Previously Replaced at this Location?	Replaced	Replacement	refused access to the property?	customer refused access to property
											Lead?						
17205 HIGHLAND AVE	N/A	N	N	Unknown	1954	Age of Home / Statistical Model	U	U	L	L	N	4/30/2024	N				
17112 LONGFELLOW AVE	N/A	N	N	Unknown		Visual Confirmation / Statistical Model	U	С	L	L	N	4/30/2024	N				
17306 BRYANT LN 17405 KEDZIE AVE	N/A N/A	N	N	Unknown		Visual Confirmation / Statistical Model Age of Home / Statistical Model	U	UNL	L	L	N	4/30/2024 4/30/2024	N				
17307 POE AVE	N/A	N	N	Unknown		Age of Home / Statistical Model	U U	II	L	ı	N	4/30/2024	N				
3107 LONGFELLOW AVE	N/A	N	N	Unknown		Age of Home / Statistical Model	U	U	L	L	N	4/30/2024	N				
17141 HIGHLAND AVE	N/A	N	N	Unknown	1954	Age of Home / Statistical Model	U	U	L	L	N	4/30/2024	N				
17100 LONGFELLOW AVE	N/A	N	N	Unknown	1957	Age of Home / Statistical Model	U	U	L	L	N	4/30/2024	N				
17101 LONGFELLOW AVE	N/A	N	N	Unknown		Age of Home / Statistical Model	U	U	L	L	N	4/30/2024	N				
17120 WHITMAN AVE	N/A	N	N	Unknown		Age of Home / Statistical Model	U	U	<u>L</u>	L	N	4/30/2024	N				
2912 W 175TH ST 2902 W 175TH ST	N/A N/A	N	N N	Unknown Unknown		Age of Home / Statistical Model Age of Home / Statistical Model	U	U	L	L	N	4/30/2024 4/30/2024	N				
2805 TENNYSON PL	N/A	N	N	Unknown		Age of Home / Statistical Model	U	U		L	N	4/30/2024	N				
3100 W 175TH ST	N/A	N	N	Unknown	Unknown	<null> / Statistical Model</null>	U	U	L	L	N	4/30/2024	N				
3003 W 173RD ST	N/A	N	N	Unknown	Unknown	<null> / Statistical Model</null>	U	U	L	L	N	4/30/2024	N				
2823 W 173RD ST	N/A	N	N	Unknown	1950	Age of Home / Statistical Model	U	U	L	L	N	4/30/2024	N				
2803 W 173RD ST	N/A	N	N	Unknown		Age of Home / Statistical Model	U	U	L	L	N	4/30/2024	N				
2819 W 173RD ST	N/A	N	N	Unknown		Age of Home / Statistical Model	U	U	L	L	N 	4/30/2024	N				
2801 LEXINGTON DR 2909 LEXINGTON DR	N/A N/A	N	N	Unknown	Unknown	<null> / Statistical Model Age of Home / Statistical Model</null>	U	U	L	L	N	4/30/2024 4/30/2024	N				
2808 W 175TH ST	N/A	N	N	Unknown		Age of Home / Statistical Model	II	LINI	L	ı	N	4/30/2024	N				
17404 LOWELL AVE	N/A	N	N	Unknown		Age of Home / Statistical Model	U	U	L	L	N	4/30/2024	N				
2905 LEXINGTON DR	N/A	N	N	Unknown	1951	Age of Home / Statistical Model	U	U	L	L	N	4/30/2024	N				
17409 HOLMES AVE	N/A	N	N	Unknown	1951	Age of Home / Statistical Model	U	U	L	L	N	4/30/2024	N				
2806 W 175TH ST	N/A	N	N	Unknown	1998	Age of Home / Statistical Model	U	UNL	L	L	N	4/30/2024	N				
2801 W 174TH ST	N/A	N	N	Unknown		Age of Home / Statistical Model	U	U	L	L	N	4/30/2024	N				
3011 WOODWORTH PL	N/A	N	N	Unknown		Age of Home / Statistical Model	U	U	L	L	N	4/30/2024	N				
17312 LOWELL AVE	N/A	N	N 	Unknown		Age of Home / Statistical Model	U 	U	L	L	N	4/30/2024	N 				
3002 LONGFELLOW AVE 2806 W 173RD ST	N/A N/A	N	N N	Unknown		Age of Home / Statistical Model Age of Home / Statistical Model	11	11	L	L	N	4/30/2024 4/30/2024	N N				
3004 LONGFELLOW AVE	N/A	N	N	Unknown		Age of Home / Statistical Model	U	U	L	L	N	4/30/2024	N				
2801 WOODWORTH PL	N/A	N	N	Unknown		Age of Home / Statistical Model	U	U	L	L	N	4/30/2024	N				
17115 HOLMES AVE	N/A	N	N	Unknown	1957	Age of Home / Statistical Model	U	U	L	L	N	4/30/2024	N				
17107 CALIFORNIA AVE	N/A	N	N	Unknown	1955	Age of Home / Statistical Model	U	U	L	L	N	4/30/2024	N				
17307 CALIFORNIA AVE	N/A	N	N	Unknown	1954	Age of Home / Statistical Model	U	U	L	L	N	4/30/2024	N				
2740 W 174TH ST	N/A	N	N	Unknown		Age of Home / Statistical Model	U	U	L	L	N	4/30/2024	N				
17316 MAHONEY PKWY 17311 CALIFORNIA AVE	N/A N/A	N	N 	Unknown		Age of Home / Statistical Model	U 	U	L	L	N	4/30/2024	N				
17311 CALIFORNIA AVE 17107 WHITMAN AVE	N/A N/A	N	N N	Unknown		Age of Home / Statistical Model Age of Home / Statistical Model	11	LINI	L	ı	N	4/30/2024 4/30/2024	N N				
2800 TENNYSON PL	N/A	N	N	Unknown		Age of Home / Statistical Model	U	U	L	L	N	4/30/2024	N				
2823 WOODWORTH PL	N/A	N		Unknown		Age of Home / Statistical Model	U	U	L	L	N	4/30/2024	N				
17100 WHITTIER AVE	N/A	N	N	Unknown	1960	Age of Home / Statistical Model	U	U	L	L	N	4/30/2024	N	·			
17112 WHITTIER AVE	N/A	N	N	Unknown		Age of Home / Statistical Model	U	UNL	L	L	N	4/30/2024	N				
17113 HOLMES AVE	N/A	N	N	Unknown		Age of Home / Statistical Model	U	U	L	L	N	4/30/2024	N				
2808 W 173RD ST	N/A	N	N	Unknown		Age of Home / Statistical Model	U	U	L	L	N 	4/30/2024	N				
2803 WOODWORTH PL	N/A	N	N	Unknown		Age of Home / Statistical Model Age of Home / Statistical Model	U	U	L	L	N	4/30/2024	N				
2815 W 173RD ST 2817 WOODWORTH PL	N/A N/A	N	N	Unknown		Age of Home / Statistical Model Age of Home / Statistical Model	U .	U	l	ı	N	4/30/2024 4/30/2024	N				
17306 MAHONEY PKWY	N/A	N	N	Unknown		Age of Home / Statistical Model	U	U	L	L	N	4/30/2024	N				
2700 WOODWORTH PL	N/A	N	N	Unknown		Age of Home / Statistical Model	U	U	L	L	N	4/30/2024	N				
2807 W 173RD ST	N/A	N	N	Unknown	1955	Age of Home / Statistical Model	U	U	L	L	N	4/30/2024	N				_
17119 WHITMAN AVE	N/A	N	N	Unknown	1957	Age of Home / Statistical Model	U	U	L	L	N	4/30/2024	N				
2731 TENNYSON PL	N/A	N	N	Unknown		Age of Home / Statistical Model	U	U	L	L	N	4/30/2024	N				
2710 WOODWORTH PL	N/A	N	N	Unknown		Age of Home / Statistical Model	U	U	L	L	N	4/30/2024	N				
17103 WHITTIER AVE 2900 WOODWORTH PL	N/A N/A	N	N	Unknown		Age of Home / Statistical Model Age of Home / Statistical Model	U	U	L	L	N	4/30/2024 4/30/2024	N				
17221 CALIFORNIA AVE	N/A N/A	N	N	Unknown		Age of Home / Statistical Model Age of Home / Statistical Model	U	U	L	L	N	4/30/2024	N				
2725 WOODWORTH PL	N/A	N	N	Unknown		Age of Home / Statistical Model	U	U	L	L	N	4/30/2024	N				
2737 WOODWORTH PL	N/A	N	N	Unknown		Age of Home / Statistical Model	U	U	L	L	N	4/30/2024	N				
3108 W 175TH ST	N/A	N	N	Unknown		Age of Home / Statistical Model	U	U	L	L	N	4/30/2024	N				
17131 CALIFORNIA AVE	N/A	N	N	Unknown	1955	Age of Home / Statistical Model	U	U	L	L	N	4/30/2024	N				
2801 TENNYSON PL	N/A	N		Unknown		Age of Home / Statistical Model	U	U	L	L	N	4/30/2024	N				
2824 W 173RD ST	N/A	N	N	Unknown	1926	Age of Home / Statistical Model	U	U	L	L	N	4/30/2024	N				

											Was Calumiand						
Service Address	Lead and Copper Sample site	is this a nigh-risk			Year Customer Side Service Line	Source of Information Used for Service Line	Gooseneck/	PWS-Owned Service	Customer Side Service Line	Classification for Entire Serivice	Was Galvanized Service Line Material		Was a Lead Service Line Previously Replaced at		Material of Service Line	Has the customer refused access to the	Date of customer waiver or IDPH notification, if
Jeivice Address	number.	Facility or Area?	Submitted Inventory	Installed	was Installed	Identification	Pigtail	Line Material	Material	Line	ever downstream of Lead?	Service Line	this Location?	Replaced	Replacement	property?	customer refused access to property
17227 CALIFORNIA AVE	N/A	N P	N N	Unknown		Age of Home / Statistical Model	U 	U 	L		N	4/30/2024	N N				
2803 TENNYSON PL 2904 WOODWORTH PL	N/A N/A	N P	N N	Unknown		Age of Home / Statistical Model Age of Home / Statistical Model	11	U U	L I	L	N N	4/30/2024 4/30/2024	N N				
2814 W 175TH ST	N/A	N I	N	Unknown		Age of Home / Statistical Model	U	UNL	L	L	N	4/30/2024	N				
2741 WOODWORTH PL	N/A	N n	N	Unknown	1954	Age of Home / Statistical Model	U	U	L	L	N	4/30/2024	N				
17322 MAHONEY PKWY	N/A	N N	N	Unknown	1954	Age of Home / Statistical Model	U	U	L	L	N .	4/30/2024	N				
2901 LEXINGTON DR	N/A	N I	N	Unknown		Age of Home / Statistical Model	U	U	L	L	N	4/30/2024	N				
2652 WOODWORTH PL	N/A	N I	N	Unknown		Age of Home / Statistical Model	U	U	L	L	N	4/30/2024	N				
17249 CALIFORNIA AVE 2807 W 174TH ST	N/A N/A	N I	N N	Unknown		Age of Home / Statistical Model Age of Home / Statistical Model	U	U	L	L	N .	4/30/2024 4/30/2024	N N				
2805 W 174TH ST	N/A	N I	N N	Unknown		Age of Home / Statistical Model	U	U U	l	ı	N N	4/30/2024	N N				
17308 LOWELL AVE	N/A	N N	N	Unknown		Age of Home / Statistical Model	U	U	L	L	N	4/30/2024	N				
17420 EMERSON AVE	N/A	N N	N	Unknown	1952	Age of Home / Statistical Model	U	U	L	L	N	4/30/2024	N				
2717 WOODWORTH PL	N/A	N N	N	Unknown	1954	Age of Home / Statistical Model	U	U	L	L	N	4/30/2024	N				
3000 W 173RD ST	N/A	N I	N	Unknown	1954	Age of Home / Statistical Model	U	U	L	L	N	4/30/2024	N				
2752 TENNYSON PL	N/A	N n	N	Unknown		Age of Home / Statistical Model	U	U	L	L	N	4/30/2024	N				
3111 WOODWORTH PL	N/A	N 1	<u>N</u>	Unknown		Age of Home / Statistical Model	U 		L		N	4/30/2024	N				
17405 LONGFELLOW AVE 3111 LEXINGTON DR	N/A N/A	N A	N	Unknown Unknown		Visual Confirmation / Statistical Model Age of Home / Statistical Model	U		L	L	N	4/30/2024 4/30/2024	N N				
17401 LONGFELLOW AVE	N/A	N I	N .	Unknown		Visual Confirmation / Statistical Model	Ш	ı	l .	ı	N N	4/30/2024	N N				
3100 LONGFELLOW AVE	N/A	N N	N	Unknown		Age of Home / Statistical Model	U	U	L	L	N .	4/30/2024	N				
17319 KEDZIE AVE	N/A	N	N	Unknown	2000	Age of Home / Statistical Model	U	UNL	L	L	N .	4/30/2024	N				
17400 POE AVE	N/A	N I	N	Unknown	1952	Age of Home / Statistical Model	U	U	L	L	N	4/30/2024	N				
3129 WOODWORTH PL	N/A	N I	N	Unknown	1977	Age of Home / Statistical Model	U	UNL	L	L	N ·	4/30/2024	N				
3102 WOODWORTH PL	N/A	N 1	N	Unknown		Age of Home / Statistical Model	U	UNL	L	L	N	4/30/2024	N				
17311 POE AVE	N/A	N N	N	Unknown		Age of Home / Statistical Model	U	U	L	L	N	4/30/2024	N				
17419 KEDZIE AVE	N/A	N N	N	Unknown		Age of Home / Statistical Model	U 	U 	L		N	4/30/2024	N				
3127 WOODWORTH PL 17313 KEDZIE AVE	N/A N/A	N r	N N	Unknown Unknown		Age of Home / Statistical Model Age of Home / Statistical Model	11	U II	L	L .	N N	4/30/2024 4/30/2024	N N				
17407 POE AVE	N/A	N I	N .	Unknown		Age of Home / Statistical Model	u	IJ	L	L	N	4/30/2024	N				
3110 WOODWORTH PL	N/A	N N	N	Unknown		Age of Home / Statistical Model	U	U	L	L	N	4/30/2024	N				
3106 WOODWORTH PL	N/A	N	N	Unknown	1947	Age of Home / Statistical Model	U	U	L	L	N .	4/30/2024	N				
3109 W 173RD ST	N/A	N N	N	Unknown	Unknown	<null> / Statistical Model</null>	U	U	L	L	N	4/30/2024	N				
3105 W 173RD ST	N/A	N N	N	Unknown	1954	Age of Home / Statistical Model	U	U	L	L	N	4/30/2024	N				
17311 KEDZIE AVE	N/A	N n	N	Unknown		Age of Home / Statistical Model	U	U	L	L	N	4/30/2024	N				
3114 WOODWORTH PL	N/A N/A	N N	N	Unknown		Age of Home / Statistical Model	U	U 	L	L	N	4/30/2024	N N				
3115 WOODWORTH PL 17201 LONGFELLOW AVE	N/A N/A	N P	N N	Unknown		Age of Home / Statistical Model Age of Home / Statistical Model	U II	U	L	L	N .	4/30/2024 4/30/2024	N N				
17309 BRYANT LN	N/A	N I	N	Unknown		Age of Home / Statistical Model	U	IJ	L	L	N	4/30/2024	N N				
17417 EMERSON AVE	N/A	N N	N	Unknown		Age of Home / Statistical Model	U	U	L	L	N	4/30/2024	N				
17107 WHITTIER AVE	N/A	N N	N	Unknown	1953	Age of Home / Statistical Model	U	U	L	L	N	4/30/2024	N				
17411 KEDZIE AVE	N/A	N N	N	Unknown	2006	Age of Home / Statistical Model	U	UNL	L	L	N	4/30/2024	N				
3119 WOODWORTH PL	N/A	N I	N	Unknown		Age of Home / Statistical Model	U	U	L	L	N	4/30/2024	N				
3117 WOODWORTH PL	N/A	N	N	Unknown		Age of Home / Statistical Model	U	U	L	L	N	4/30/2024	N				
3124 WOODWORTH PL	N/A	N N	N	Unknown		Age of Home / Statistical Model	U	U	L	L	N	4/30/2024	N N				
3130 WOODWORTH PL 3160 W 175TH ST	N/A N/A	N A	N	Unknown Unknown		Age of Home / Statistical Model Age of Home / Statistical Model	11	UNL	L .	L I	N	4/30/2024 4/30/2024	N.				
3160 W 175TH ST	N/A N/A	N P	N	Unknown		Age of Home / Statistical Model Age of Home / Statistical Model	U	UNL	L	L	N	4/30/2024	N				
3121 WOODWORTH PL	N/A	N N	N	Unknown		Age of Home / Statistical Model	U	U	L	L	N	4/30/2024	N				
3100 WOODWORTH PL	N/A	N	N	Unknown		Age of Home / Statistical Model	U	U	L	L	N	4/30/2024	N				
3102 W 175TH ST	N/A	N N	N	Unknown	1954	Age of Home / Statistical Model	U	U	L	L	N	4/30/2024	N				
2814 LEXINGTON DR	N/A	N	N	Unknown		Age of Home / Statistical Model	U	U	L	L	N	4/30/2024	N				
17110 WHITTIER AVE	N/A	N N	N	Unknown		Age of Home / Statistical Model	U	U	L	L	N	4/30/2024	N				
17103 HOLMES AVE	N/A	N N	N	Unknown		Age of Home / Statistical Model	U	U	L	L	N	4/30/2024	N				
17113 WHITTIER AVE	N/A N/A	N N	N N	Unknown Unknown		Age of Home / Statistical Model	U	UNL	L	L	N .	4/30/2024	N N				
17141 CALIFORNIA AVE 2910 W 175TH ST	N/A N/A	N N	N	Unknown		Age of Home / Statistical Model Age of Home / Statistical Model	II	UNI	1	ı	N	4/30/2024 4/30/2024	N				
2732 W 174TH ST	N/A	N N	N	Unknown		Age of Home / Statistical Model	U	U	- L	L	N	4/30/2024	N				
17112 HIGHLAND AVE	N/A	N N	N	Unknown		Age of Home / Statistical Model	U	U	L	L	N	4/30/2024	N				
2814 TENNYSON PL	N/A	N N	N	Unknown		Age of Home / Statistical Model	U	U	L	L	N	4/30/2024	N				
3005 LONGFELLOW AVE	N/A	N N	N	Unknown	1952	Age of Home / Statistical Model	U	U	L	L	N	4/30/2024	N				
17309 LOWELL AVE	N/A	N I	N	Unknown		Age of Home / Statistical Model	U	U	L	L	N	4/30/2024	N				
3009 W 173RD ST	N/A	N	N	Unknown	1953	Age of Home / Statistical Model	U	U	L	L	N	4/30/2024	N				

	Lead and Copper	Is this a high-risk		Year PWS-Owned		Source of Information Used for Service Line	Gooseneck/	PWS-Owned Service	Customer Side	Classification for	Was Galvanized Service Line Material		Was a Lead Service Line	Date Lead Service Line	Material of Service Line	Has the customer	Date of customer waiver
Service Address	Sample site number.	Facility or Area?	Identified Since Last Submitted Inventory	Service Line was Installed	Side Service Line was Installed	Identification	Pigtail	Line Material	Service Line Material	Entire Serivice Line	ever downstream of	Notified of Lead Service Line	Previously Replaced at this Location?	Replaced	Replacement	refused access to the property?	or IDPH notification, if customer refused access
	number.		,	ilistalleu	was ilistalleu				iviateriai	Lille	Lead?	Service Line	tins Escation.			property.	to property
17305 LOWELL AVE	N/A	N	N	Unknown	Unknown	<null> / Statistical Model</null>	U	U	L	L	N	4/30/2024	N				
3005 W 173RD ST	N/A	N	N	Unknown	1952	Age of Home / Statistical Model	U	U	L	L	N .	4/30/2024	N				
17401 LOWELL AVE	N/A	N	N	Unknown		Age of Home / Statistical Model	U	U	L	L	N	4/30/2024	N				
17200 HIGHLAND AVE	N/A	N	N	Unknown		Age of Home / Statistical Model	U	U	L	L	N	4/30/2024	N				1
3010 LONGFELLOW AVE 17206 LONGFELLOW AVE	N/A	N	N	Unknown		<null> / Statistical Model</null>	U	<u>L</u>	L	<u>.</u>	N	4/30/2024	N N				
2708 WOODWORTH PL	N/A N/A	N	N N	Unknown		Age of Home / Statistical Model Age of Home / Statistical Model	U II	LINI	ı	L	N A	4/30/2024 4/30/2024	N N				
2736 WOODWORTH PL	N/A	N	N	Unknown		Age of Home / Statistical Model	U	U	L	L	N	4/30/2024	N				
17202 LONGFELLOW AVE	N/A	N	N	Unknown	1952	Age of Home / Statistical Model	U	U	L	L	N	4/30/2024	N				
17148 LONGFELLOW AVE	N/A	N	N	Unknown	1946	Age of Home / Statistical Model	U	U	L	L	N	4/30/2024	N				
2809 WOODWORTH PL	N/A	N	N	Unknown		Age of Home / Statistical Model	U	U	L	L	N 4	4/30/2024	N				
17255 CALIFORNIA AVE	N/A	N	N	Unknown		Age of Home / Statistical Model	U	U 	L	L	N .	4/30/2024	N				1
17307 HIGHLAND CT	N/A N/A	N	N	Unknown		Age of Home / Statistical Model Age of Home / Statistical Model	U	U	L	L	N .	4/30/2024 4/30/2024	N				
2807 WOODWORTH PL 17259 CALIFORNIA AVE	N/A	N	N N	Unknown		Age of Home / Statistical Model Age of Home / Statistical Model	U II	11	ı	L	N A	4/30/2024 4/30/2024	N N				
17300 MAHONEY PKWY	N/A	N	N	Unknown		Age of Home / Statistical Model	U	U	L	L	N	4/30/2024	N				
17301 CALIFORNIA AVE	N/A	N	N	Unknown	1954	Age of Home / Statistical Model	U	U	L	L	N	4/30/2024	N				
2746 WOODWORTH PL	N/A	N	N	Unknown	1954	Age of Home / Statistical Model	U	U	L	L	N .	4/30/2024	N				
2816 W 174TH ST	N/A	N	N	Unknown		Age of Home / Statistical Model	U	U	L	L		4/30/2024	N				
2905 W 172ND ST	N/A	N	N	Unknown		Age of Home / Statistical Model	U	U	L	L		4/30/2024	N				
17315 LOWELL AVE	N/A	N	N	Unknown		Age of Home / Statistical Model Age of Home / Statistical Model	U	U	L	L	N A	4/30/2024	N				
2740 LEXINGTON DR 2814 W 174TH ST	N/A N/A	N	N	Unknown		Age of Home / Statistical Model Age of Home / Statistical Model	U	U	L	L .	N A	4/30/2024 4/30/2024	N N				
2746 LEXINGTON DR	N/A	N	N	Unknown		Age of Home / Statistical Model	IJ	IJ	L	L	N .	4/30/2024	N N				
17316 HOLMES AVE	N/A	N	N	Unknown		Visual Confirmation / Statistical Model	U	С	L	L	N .	4/30/2024	N				
2804 W 174TH ST	N/A	N	N	Unknown	1952	Age of Home / Statistical Model	U	U	L	L	N	4/30/2024	N				
2806 W 174TH ST	N/A	N	N	Unknown	1953	Age of Home / Statistical Model	U	U	L	L	N	4/30/2024	N				
2810 W 174TH ST	N/A	N	N	Unknown		Age of Home / Statistical Model	U	U	L	L	N	4/30/2024	N				
17401 HOLMES AVE	N/A	N	N	Unknown		Visual Confirmation / Statistical Model	U	С	L	L	N	4/30/2024	N				1
3132 WOODWORTH PL	N/A	N	N 	Unknown		Age of Home / Statistical Model	U 	UNL	L .	L .	N	4/30/2024	N 				
2800 WOODWORTH PL 17319 LOWELL AVE	N/A N/A	N	N	Unknown Unknown		Age of Home / Statistical Model Age of Home / Statistical Model	U	UNL	L I	L .	N A	4/30/2024 4/30/2024	N N				
2902 LEXINGTON DR	N/A	N	N	Unknown		Age of Home / Statistical Model	U	U	L	L	N	4/30/2024	N				
3006 W 175TH ST	N/A	N	N	Unknown		Age of Home / Statistical Model	U	UNL	L	L	N	4/30/2024	N				
17358 MAHONEY PKWY	N/A	N	N	Unknown	1954	Age of Home / Statistical Model	U	U	L	L	N	4/30/2024	N				
2908 W 175TH ST	N/A	N	N	Unknown	2000	Age of Home / Statistical Model	U	UNL	L	L	N .	4/30/2024	N				1
3008 W 175TH ST	N/A	N	N	Unknown		Age of Home / Statistical Model	U	U	L	L	N -	4/30/2024	N				!
3102 LONGFELLOW AVE	N/A	N	N	Unknown		Age of Home / Statistical Model	U	U 	L	L	N .	4/30/2024	N				-
17350 MAHONEY PKWY 17213 HILLSIDE AVE	N/A	N	N	Unknown		Age of Home / Statistical Model Age of Home / Statistical Model	U	U	L	L	N .	4/30/2024 4/30/2024	N				1
2810 W 175TH ST	N/A N/A	N	N	Unknown		Age of Home / Statistical Model	11	LINI	I.	ı	N A	4/30/2024	N				
2900 LEXINGTON DR	N/A	N	N	Unknown		Age of Home / Statistical Model	U	U	L	L	N 4	4/30/2024	N				
2812 W 175TH ST	N/A	N	N	Unknown		Age of Home / Statistical Model	U	UNL	L	L		4/30/2024	N				
2906 W 175TH ST	N/A	N	N	Unknown	1968	Age of Home / Statistical Model	U	UNL	L	L	N .	4/30/2024	N				
17354 MAHONEY PKWY	N/A	N	N	Unknown		Age of Home / Statistical Model	U	U	L	L	N	4/30/2024	N				
2818 TENNYSON PL	N/A	N	N	Unknown		Age of Home / Statistical Model	U	U	L	L	N .	4/30/2024	N				
17465 KEDZIE AVE	N/A	N	N	Unknown		Age of Home / Statistical Model	U	UNL	L	L	1	4/30/2024	N				
17404 LONGFELLOW AVE 3126 WOODWORTH PL	N/A N/A	N	N	Unknown		Visual Confirmation / Statistical Model Age of Home / Statistical Model	U II	U	L .	I.	N A	4/30/2024 4/30/2024	N				
2817 TENNYSON PL	N/A	N	N	Unknown		Age of Home / Statistical Model	U	U	L	L	N	4/30/2024	N				
17415 KEDZIE AVE	N/A	N	N	Unknown		Age of Home / Statistical Model	U	UNL	L	L		4/30/2024	N				
17455 KEDZIE AVE	N/A	N	N	Unknown	1989	Age of Home / Statistical Model	U	UNL	L	L	N .	4/30/2024	N				
3150 W 175TH ST	N/A	N	N	Unknown		Age of Home / Statistical Model	U	UNL	L	L		4/30/2024	N				
17313 HOLMES AVE	N/A	N	N	Unknown		Age of Home / Statistical Model	U	U	L	L	N	4/30/2024	N				
2815 W 174TH ST	N/A	N	N	Unknown		Age of Home / Statistical Model	U	U 	L	L	N A	4/30/2024	N				
17412 EMERSON AVE 17314 BRYANT LN	N/A N/A	N	N	Unknown		Age of Home / Statistical Model Age of Home / Statistical Model	U II	U	L	L		4/30/2024 4/30/2024	N N				
2709 WOODWORTH PL	N/A N/A	N	N	Unknown		Age of Home / Statistical Model Age of Home / Statistical Model	U	U	L	L	N	4/30/2024 4/30/2024	N				
17308 BRYANT LN	N/A	N	N	Unknown		Visual Confirmation / Statistical Model	U	L	L	L	N	4/30/2024	N				
2826 TENNYSON PL	N/A	N	N	Unknown		Age of Home / Statistical Model	U	U	L	L	N .	4/30/2024	N				
17116 WHITTIER AVE	N/A	N	N	Unknown	1953	Age of Home / Statistical Model	U	U	L	L	N .	4/30/2024	N				
17118 WHITMAN AVE	N/A	N	N	Unknown		Age of Home / Statistical Model	U	U	L	L		4/30/2024	N				
3020 W 173RD ST	N/A	N	N	Unknown	1955	Age of Home / Statistical Model	U	U	L	L	N	4/30/2024	N				

Service Address	Lead and Copper Sample site number.	Is this a high-risk Facility or Area?	Service Line Newly Yes Identified Since Last Submitted Inventory			Source of Information Used for Service Line Identification	Gooseneck/ Pigtail	PWS-Owned Service Line Material	Customer Side Service Line Material	Classification for Entire Serivice Line	Was Galvanized Service Line Material ever downstream of Lead?		Was a Lead Service Line Previously Replaced at this Location?	Date Lead Service Line Replaced	Material of Service Line Replacement	Has the customer refused access to the property?	Date of customer waiver or IDPH notification, if customer refused access to property
3002 WOODWORTH PL	N/A	N	N Ur	nknown	1954	Age of Home / Statistical Model	U	U		1	N	4/30/2024	N				
2816 TENNYSON PL	N/A	N		nknown		Age of Home / Statistical Model	U	UNL	L	L	N	4/30/2024	N				
17417 KEDZIE AVE	N/A	N	N Ur	nknown		Age of Home / Statistical Model	U	UNL	L	L	N	4/30/2024	N				
17312 BRYANT LN	N/A	N	N Ur	nknown	1952	Age of Home / Statistical Model	U	U	L	L	N	4/30/2024	N				
17302 EMERSON AVE	N/A	N	N Ur	nknown	1949	Age of Home / Statistical Model	U	U	L	L	N	4/30/2024	N				
17123 WHITMAN AVE	N/A	N	N Ur	nknown	1950	Age of Home / Statistical Model	U	U	L	L	N	4/30/2024	N				
3000 WOODWORTH PL	N/A	N	N Ur	nknown		Age of Home / Statistical Model	U	U	L	L	N	4/30/2024	N				
17123 WHITTIER AVE	N/A	N		nknown		Age of Home / Statistical Model	U	U	L	L	N	4/30/2024	N				
2750 W 175TH ST	N/A N/A	N		-	Unknown	<null> / Statistical Model</null>		U	L .	<u>. </u>	N	4/30/2024 4/30/2024	N N				
2816 W 175TH ST 17114 WHITMAN AVE	N/A	N		nknown nknown		Age of Home / Statistical Model Age of Home / Statistical Model	11	UNL	L	L L	N	4/30/2024	N N				
17114 WHITMAN AVE	N/A	N		nknown		Age of Home / Statistical Model	u	U	L	L	N	4/30/2024	N N				
3008 W 173RD ST	N/A	N		nknown		Age of Home / Statistical Model	U	U	L	 L	N	4/30/2024	N				
17121 WHITMAN AVE	N/A	N	N Ur	nknown		Age of Home / Statistical Model	U	U	L	L	N	4/30/2024	N				
17311 LOWELL AVE	N/A	N	N Ur	nknown	1952	Age of Home / Statistical Model	U	U	L	L	N	4/30/2024	N				
3013 WOODWORTH PL	N/A	N	N Ur	nknown	1951	Age of Home / Statistical Model	U	U	L	L	N	4/30/2024	N				
3006 W 173RD ST	N/A	N	N Ur	nknown	1955	Age of Home / Statistical Model	U	U	L	L	N	4/30/2024	N				
2914 LEXINGTON DR	N/A	N	N Ur	nknown		Age of Home / Statistical Model	U	U	L	L	N	4/30/2024	N				
17400 EMERSON AVE	N/A	N		nknown		Age of Home / Statistical Model	U	U	L	L	N	4/30/2024	N				
17414 MAHONEY PKWY	N/A	N		nknown		Age of Home / Statistical Model	U		L	L	N	4/30/2024	N				
2906 LEXINGTON DR 2622 WOODWORTH PL	N/A N/A	N		nknown nknown		Age of Home / Statistical Model Age of Home / Statistical Model	U	U	L	L	N N	4/30/2024 4/30/2024	N N				
2818 W 175TH ST	N/A	N		nknown		Age of Home / Statistical Model Age of Home / Statistical Model	11	IINI	L	<u>L</u>	N	4/30/2024	N N				
2813 W 174TH ST	N/A	N		nknown		Age of Home / Statistical Model	П	II	1	1	N	4/30/2024	N				
3124 W 173RD ST	N/A	N		nknown		Age of Home / Statistical Model	U	U	L	L	N	4/30/2024	N .				
3108 W 173RD ST	N/A	N		nknown		Age of Home / Statistical Model	U	U	L	L	N	4/30/2024	N				
17203 KEDZIE AVE	N/A	N	N Ur	nknown	1997	Age of Home / Statistical Model	U	UNL	L	L	N	4/30/2024	N				
3109 W 172ND ST	N/A	N	N Ur	nknown	1954	Age of Home / Statistical Model	U	U	L	L	N	4/30/2024	N				
3106 W 173RD ST	N/A	N	N Ur	nknown	1952	Age of Home / Statistical Model	U	U	L	L	N	4/30/2024	N				
3122 W 173RD ST	N/A	N	N Ur	nknown	1953	Age of Home / Statistical Model	U	U	L	L	N	4/30/2024	N				
3120 W 173RD ST	N/A	N	N Ur	nknown		Age of Home / Statistical Model	U	U	L	L	N	4/30/2024	N				
3168 W 175TH ST	N/A	N		nknown		Age of Home / Statistical Model	U	UNL	L	L	N	4/30/2024	N				
17303 KEDZIE AVE	N/A	N		nknown		Age of Home / Statistical Model	U 	UNL 	L .	<u>L</u>	N	4/30/2024	N				
17410 POE AVE	N/A N/A	N		nknown		Age of Home / Statistical Model	U	U	L	L	N	4/30/2024	N N				
3108 LEXINGTON DR 17305 KEDZIE AVE	N/A	N		nknown nknown		Age of Home / Statistical Model Age of Home / Statistical Model	U	U II	L	<u> </u>	N	4/30/2024 4/30/2024	N N				
3113 W 173RD ST	N/A	N		nknown		Age of Home / Statistical Model	U	U	L	L	N	4/30/2024	N N				
17312 POE AVE	N/A	N		nknown		Age of Home / Statistical Model	U	U	L	L	N	4/30/2024	N				
3119 W 173RD ST	N/A	N	N Ur	nknown		Age of Home / Statistical Model	U	U	L	L	N	4/30/2024	N				
3121 W 173RD ST	N/A	N	N Ur	nknown	1953	Age of Home / Statistical Model	U	U	L	L	N	4/30/2024	N				
17403 LONGFELLOW AVE	N/A	N	N Ur	nknown	1951	Visual Confirmation / Statistical Model	U	L	L	L	N	4/30/2024	N				
2611 W 171ST ST	N/A	N	N Ur	nknown	1956	Age of Home / Statistical Model	U	U	L	L	N	4/30/2024	N				
17100 SUMMIT AVE	N/A	N	N Ur	nknown		Age of Home / Statistical Model	U	UNL	L	L	N	4/30/2024	N				
17200 SUMMIT AVE	N/A	N		nknown		Age of Home / Statistical Model	U	U	L	L	N	4/30/2024	N				
2634 WOODWORTH PL	N/A	N		nknown		Age of Home / Statistical Model	U	U 	L	L	N	4/30/2024	N 				
3103 LONGFELLOW AVE	N/A	N		nknown		Age of Home / Statistical Model	U	U	L	L	N	4/30/2024	N				
17314 POE AVE 3118 W 175TH ST	N/A N/A	N		nknown nknown		Age of Home / Statistical Model Age of Home / Statistical Model	U	LINI	L	ı	N	4/30/2024 4/30/2024	N N				
3118 W 1751H S1 3107 LEXINGTON DR	N/A	N		nknown		Age of Home / Statistical Model Age of Home / Statistical Model	U	UNI	L	L	N	4/30/2024	N				
3122 W 175TH ST	N/A	N		nknown		Age of Home / Statistical Model	U	UNL	L	L	N	4/30/2024	N				
3116 W 175TH ST	N/A	N		nknown		Age of Home / Statistical Model	U	U	L	L	N	4/30/2024	N				
17403 KEDZIE AVE	N/A	N		nknown		Age of Home / Statistical Model	U	UNL	L	L	N	4/30/2024	N				
3120 W 175TH ST	N/A	N	N Ur	nknown	1964	Age of Home / Statistical Model	U	UNL	L	L	N	4/30/2024	N				
3140 W 175TH ST	N/A	N	N Ur	nknown	1989	Age of Home / Statistical Model	U	UNL	L	L	N	4/30/2024	N				
3118 WOODWORTH PL	N/A	N	N Ur	nknown		Age of Home / Statistical Model	U	U	L	L	N	4/30/2024	N				
17209 KEDZIE AVE	N/A	N		nknown		Age of Home / Statistical Model	U	UNL	L	L	N	4/30/2024	N				
3107 W 172ND ST	N/A	N		nknown		Age of Home / Statistical Model	U	U 	L	<u>L</u>	N	4/30/2024	N				
3116 W 173RD ST	N/A	N		nknown		Age of Home / Statistical Model	U		L	L	N	4/30/2024	N				
2649 W 171ST ST	N/A N/A	N		nknown		Age of Home / <null> Age of Home / <null></null></null>	U	U	U	U	N N	N/R N/R	N N				
2903 W 172ND ST 17227 HIGHLAND AVE	N/A N/A	N		nknown nknown		Age of Home / <null> Age of Home / <null></null></null>	11	II	II	U U	N	N/R	N N				
17341 CALIFORNIA AVE	N/A	N		nknown		Age of Home / <null></null>	U	U	U	U	N	N/R	N				
17102 WHITMAN AVE	N/A	N		nknown		Age of Home / <null></null>	U	U	U	U	N	N/R	N				
A, AVE VVIIIIIVINIVINIVINIVI	1.47	p.,	ı. . [UI	IOWII	1233	rise of frome / sixuii/	ı~	ı~	~	~	L.,	1.4/15					1

Service Address	Samp	ple site	Is this a high-risk Facility or Area?	Identified Since Last	Service Line was	Side Service Line	Source of Information Used for Service Line Identification	Gooseneck/ Pigtail	PWS-Owned Service Line Material	Customer Side Service Line	Classification for Entire Serivice	Was Galvanized Service Line Material ever downstream of	Notified of Lead	Was a Lead Service Line Previously Replaced at	Date Lead Service Line Replaced	Material of Service Line Replacement	Has the customer refused access to the	Date of customer waiver or IDPH notification, if customer refused access
	nur	mber.		Submitted inventory	Installed	was Installed				Material	Line	Lead?	Service Line	this Location?			property?	to property
3125 WOODWORTH PL	N/A	Υ	, I	N I	Unknown	1953	Age of Home / Statistical Model	U	υ	UNL	U	N	N/R	N				
17122 WHITMAN AVE	N/A	N	۱ ا	N I	Unknown	1961	Age of Home / Statistical Model	U	UNL	UNL	NL	N	N/R	N				
17431 LOWELL AVE	N/A	N	۱ ۱		Unknown		Age of Home / Statistical Model	U	U	UNL	U	N	N/R	N				
17119 HIGHLAND AVE	N/A	N	N I		Unknown		Age of Home / Statistical Model	U 	U 	UNL	U 	N	N/R	N 				
2811 LEXINGTON DR 17309 HOLMES AVE	N/A N/A	N N	N I	ĺ	Unknown Unknown		Age of Home / Statistical Model Age of Home / Statistical Model	U II	U	UNL	U	N	N/R N/R	N N				
3017 LONGFELLOW AVE	N/A	Y	,		Unknown		Age of Home / Statistical Model	U	U	UNL	U	N	N/R	N				
2806 LEXINGTON DR	N/A	N	N I		Unknown		Age of Home / Statistical Model	U	U	UNL	U	N	N/R	N				
2818 LEXINGTON DR	N/A	N	N I	N I	Unknown	1955	Age of Home / Statistical Model	U	U	UNL	U	N	N/R	N				
2900 W 175TH ST	N/A	N	N I	N L	Unknown	1974	Age of Home / Statistical Model	U	UNL	UNL	NL	N	N/R	N				
2802 WOODWORTH PL	N/A	N	N I		Unknown		Age of Home / Statistical Model	U	UNL	UNL	NL	N	N/R	N				
2813 W 172ND ST 2811 W 173RD ST	N/A N/A	N			Unknown Unknown		Age of Home / Statistical Model Age of Home / Statistical Model	U	U	UNL	U	N	N/R N/R	N				
2718 WOODWORTH PL	N/A	N N	J .		Unknown		Age of Home / Statistical Model	U U	U	UNL	U U	N	N/R	N N				
2805 WOODWORTH PL	N/A	N	v .		Unknown		Age of Home / Statistical Model	U	U	UNL	U	N	N/R	N				
2800 W 173RD ST	N/A	N	N I	N I	Unknown		Age of Home / Statistical Model	U	UNL	UNL	NL	N	N/R	N				
17307 HOLMES AVE	N/A	N	N I	N I	Unknown	1973	Age of Home / Statistical Model	U	UNL	UNL	NL	N	N/R	N				
17106 CALIFORNIA AVE	N/A	N	N I	N I	Unknown		Age of Home / Statistical Model	U	U	UNL	U	N	N/R	N				
2803 W 172ND ST	N/A	N	N I		Unknown	+	Age of Home / Statistical Model	U	U	UNL	U	N	N/R	N				
2825 WOODWORTH PL	N/A	N	N I		Unknown		Age of Home / Statistical Model	U 	U 	UNL	U 	N	N/R	N				
17301 EMERSON AVE 17405 EMERSON AVE	N/A N/A	N			Unknown		Age of Home / Statistical Model Age of Home / Statistical Model	U	U	UNL	U	N	N/R N/R	N N				
2807 LEXINGTON DR	N/A	N	y .		Unknown Unknown		Age of Home / Statistical Model	U .	II	UNL	II	N	N/R	N				
2809 LEXINGTON DR	N/A	N	v 1		Unknown		Age of Home / Statistical Model	U	U	UNL	U	N	N/R	N				
3102 W 173RD ST	N/A	N	N I	N I	Unknown	1957	Age of Home / Statistical Model	U	U	UNL	U	N	N/R	N				
17317 KEDZIE AVE	N/A	N	N I	N I	Unknown	1955	Age of Home / Statistical Model	U	U	UNL	U	N	N/R	N				
3123 W 173RD ST	N/A	N	N I	N I	Unknown	1957	Age of Home / Statistical Model	U	U	UNL	U	N	N/R	N				
3112 W 175TH ST	N/A	N	N I	N I	Unknown		Age of Home / Statistical Model	U	U	UNL	U	N	N/R	N				
17301 KEDZIE AVE	N/A	N	N I		Unknown		Age of Home / Statistical Model	U	UNL	UNL	NL	N	N/R	N				
17407 KEDZIE AVE	N/A N/A	N			Unknown		Age of Home / Statistical Model	U	U	UNL	U	N	N/R N/R	N				
2665 W 171ST ST 3100 W 173RD ST	N/A N/A	N N	N 1		Unknown Unknown		Age of Home / Statistical Model Age of Home / Statistical Model	U	UNL	UNL	NL	N	N/R	N N				
2907 LEXINGTON DR	N/A	N	, , ,		Unknown		Age of Home / Statistical Model	U	U	UNL	U	N	N/R	N				
17401 KEDZIE AVE	N/A	N	N I		Unknown		Age of Home / Statistical Model	U	U	UNL	U	N	N/R	N				
3113 WOODWORTH PL	N/A	N	N I	N (Unknown	1946	Age of Home / Statistical Model	U	U	UNL	U	N	N/R	N				
17413 KEDZIE AVE	N/A	N	N I	N I	Unknown	1966	Age of Home / Statistical Model	U	UNL	UNL	NL	N	N/R	N				
3115 LEXINGTON DR	N/A	N	N I		Unknown		Age of Home / Statistical Model	U	U	UNL	U	N	N/R	N				
3107 W 173RD ST	N/A	N			Unknown		Age of Home / Statistical Model	U 	U 	UNL	U 	N 	N/R	N 				
3114 W 175TH ST 3124 W 175TH ST	N/A N/A	N			Unknown Unknown		Age of Home / Statistical Model Age of Home / Statistical Model	U	U	UNL	U	N	N/R N/R	N N				
17215 KEDZIE AVE	N/A	N	,		Unknown		Age of Home / Statistical Model	U	UNL	UNL	NI.	N	N/R	N				
17219 KEDZIE AVE	N/A	N	v .	1	Unknown		Age of Home / Statistical Model	U	U	UNL	U	N	N/R	N				
17309 KEDZIE AVE	N/A	N	N I	N I	Unknown		Age of Home / Statistical Model	U	U	UNL	U	N	N/R	N				
17306 POE AVE	N/A	N	١ .	N I	Unknown	1960	Age of Home / Statistical Model	U	U	UNL	U	N	N/R	N				
3105 WOODWORTH PL	N/A	N	N I		Unknown		Age of Home / Statistical Model	U	U	UNL	U	N	N/R	N				
17135 HIGHLAND AVE	N/A	N	N I		Unknown		Visual Confirmation / Statistical Model	U	C	UNL	NL 	N	N/R	N				
17217 CALIFORNIA AVE	N/A	N	N 1	1	Unknown	+	Age of Home / Statistical Model	U	U	UNL	U	N	N/R	N				
3003 LONGFELLOW AVE 2714 WOODWORTH PL	N/A N/A	N N	N I		Unknown Unknown		Age of Home / Statistical Model Age of Home / Statistical Model	U II	U II	UNL	U II	N	N/R N/R	N N				
17302 HOLMES AVE	N/A	N	·		Unknown		Age of Home / Statistical Model	U	UNL	UNL	NL	N	N/R	N				
17220 HIGHLAND AVE	N/A	N	١ .		Unknown		Age of Home / Statistical Model	U	U	UNL	U	N	N/R	N				
17132 HIGHLAND AVE	N/A	N	N I	1	Unknown	+	Age of Home / Statistical Model	U	U	UNL	U	N	N/R	N				
17109 WHITTIER AVE	N/A	N	١ .	N I	Unknown	1973	Age of Home / Statistical Model	U	UNL	UNL	NL	N	N/R	N				
2902 WOODWORTH PL	N/A	N	١		Unknown		Age of Home / Statistical Model	U	U	UNL	U	N	N/R	N				
2819 LEXINGTON DR	N/A	N	N .		Unknown		Age of Home / Statistical Model	U 	U	UNL	U	N	N/R	N				
17427 LOWELL AVE	N/A N/A	N	N [Unknown		Age of Home / Statistical Model	U	U	UNL	U	N	N/R	N				
17141 SUMMIT AVE 2811 W 174TH ST	N/A N/A	N N	v		Unknown Unknown		Visual Confirmation / Statistical Model Age of Home / Statistical Model	II	UNI	UNL	NI	N	N/R N/R	N				
17410 EMERSON AVE	N/A	N	·		Unknown		Age of Home / Statistical Model	U	U	UNL	U	N	N/R	N .				
2817 W 174TH ST	N/A	N	v .		Unknown	+	Age of Home / Statistical Model	U	U	UNL	U	N	N/R	N				
17108 ROCKWELL AVE	N/A	N	N I		Unknown		Age of Home / Statistical Model	U	UNL	UNL	NL	N	N/R	N				
3101 LONGFELLOW AVE	N/A	N	N I	N I	Unknown		Age of Home / Statistical Model	U	U	UNL	U	N	N/R	N				
17305 BRYANT LN	N/A	N	N I	N	Unknown	1952	Visual Confirmation / Statistical Model	U	L	UNL	L	N	4/30/2024	N				

											W. Olivini						
Service Address	Lead and Copper Sample site	Is this a high-risk			Year Customer Side Service Line	Source of Information Used for Service Line	Gooseneck/	PWS-Owned Service	Customer Side Service Line	Classification for Entire Serivice	Was Galvanized Service Line Material		Was a Lead Service Line Previously Replaced at		Material of Service Line	Has the customer refused access to the	Date of customer waiver or IDPH notification, if
	number.	Facility or Area?	Submitted Inventory	Installed	was Installed	Identification	Pigtail	Line Material	Material	Line	ever downstream of Lead?	Service Line	this Location?	Replaced	Replacement	property?	customer refused access to property
3001 W 173RD ST	N/A	N	N	Unknown	1057	Age of Home / Statistical Model	Ш	11	LINI	11	N	N/R	N				
3119 W 172ND ST	N/A	N	N	Unknown		Age of Home / Statistical Model	U	U .	IINI	U .	N	N/R	N				
3016 W 173RD ST	N/A	N	N	Unknown		Age of Home / Statistical Model	U	U	UNL	U	N	N/R	N				
17123 HOLMES AVE	N/A	N	N	Unknown		Age of Home / Statistical Model	U	U	UNL	U	N	N/R	N				
3125 W 172ND ST	N/A	N	N	Unknown	1965	Age of Home / Statistical Model	U	UNL	UNL	NL	N	N/R	N				
3123 W 172ND ST	N/A	N	N	Unknown	1965	Age of Home / Statistical Model	U	UNL	UNL	NL	N	N/R	N				
3101 W 173RD ST	N/A	N	N	Unknown	1965	Age of Home / Statistical Model	U	UNL	UNL	NL	N	N/R	N				
2910 LEXINGTON DR	N/A	N	N	Unknown	1971	Age of Home / Statistical Model	U	UNL	UNL	NL	N	N/R	N				
3009 LONGFELLOW AVE	N/A	N	N	Unknown		Age of Home / Statistical Model	U	U	UNL	U	N	N/R	N				
2912 LEXINGTON DR	N/A	N	N	Unknown		Age of Home / Statistical Model	U	U	UNL	U	N	N/R	N				
17402 POE AVE	N/A	N	N	Unknown		Age of Home / Statistical Model	U	U	UNL	U 	N	N/R	N				
17130 ROCKWELL AVE	N/A	N N	N N	Unknown		Age of Home / Statistical Model	U 	U	UNL		N	N/R N/R	N				
2630 WOODWORTH PL 17131 SUMMIT AVE	N/A N/A	N N	N N	Unknown		Age of Home / Statistical Model Visual Confirmation / Statistical Model		C	UNL	U NII	N	N/R	N N				
2638 WOODWORTH PL	N/A	N	N	Unknown		Age of Home / Statistical Model	11	LINI	LINI	NI	N	N/R	N				
17100 ROCKWELL AVE	N/A	N	N	Unknown		Age of Home / Statistical Model	U	UNL	UNL	NI.	N	N/R	N				
2648 WOODWORTH PL	N/A	N	N	Unknown		Age of Home / Statistical Model	U	U	UNL	U	N	N/R	N				
2636 WOODWORTH PL	N/A	N	N	Unknown	1989	Age of Home / Statistical Model	U	UNL	UNL	NL	N	N/R	N				
17411 POE AVE	N/A	N	N	Unknown	1966	Age of Home / Statistical Model	U	UNL	UNL	NL	N	N/R	N				
17315 KEDZIE AVE	N/A	N	N	Unknown	1958	Age of Home / Statistical Model	U	U	UNL	U	N	N/R	N				
17315 BRYANT LN	N/A	N	N	Unknown	1956	Age of Home / Statistical Model	U	U	UNL	U	N	N/R	N				
17402 BRYANT LN	N/A	N	N	Unknown	1956	Age of Home / Statistical Model	U	U	UNL	U	N	N/R	N				
3104 W 173RD ST	N/A	N	N	Unknown	1973	Age of Home / Statistical Model	U	UNL	UNL	NL	N	N/R	N				
3113 W 172ND ST	N/A	N	N	Unknown	1972	Age of Home / Statistical Model	U	UNL	UNL	NL	N	N/R	N				
3127 W 172ND ST	N/A	N	N	Unknown		Age of Home / Statistical Model	U	UNL	UNL	NL	N	N/R	N				
3133 W 172ND ST	N/A	N	N	Unknown		Age of Home / Statistical Model	U	U	UNL	U	N	N/R	N				
3111 W 172ND ST	N/A	N	N	Unknown		Age of Home / Statistical Model	U	U	UNL	U	N	N/R	N				
2822 TENNYSON PL	N/A	N N	N N	Unknown		Age of Home / Statistical Model	U 	U	UNL	U	N	N/R	N				
17303 BRYANT LN	N/A N/A	N	N	Unknown		Age of Home / Statistical Model	U	UNL	UNL	NL	N	N/R N/R	N				
2820 TENNYSON PL 17121 HOLMES AVE	N/A N/A	N	N	Unknown		Age of Home / Statistical Model Visual Confirmation / Statistical Model	U	C	UNL	U	N	N/K	N				
17400 HOLMES AVE	N/A	N	N	Unknown		Visual Confirmation / Statistical Model	U	c	LINI	NI	N	N/R	N				
17306 HOLMES AVE	N/A	N	N	Unknown		Age of Home / Statistical Model	U	U	UNL	U	N	N/R	N				
3117 LEXINGTON DR	N/A	N	N	Unknown		Age of Home / Statistical Model	U	U	UNL	U	N	N/R	N				
2904 W 175TH ST	N/A	N	N	Unknown		Age of Home / Statistical Model	U	U	UNL	U	N	N/R	N				
2810 LEXINGTON DR	N/A	N	N	Unknown	1951	Age of Home / Statistical Model	U	U	UNL	U	N	N/R	N				
3004 W 175TH ST	N/A	N	N	Unknown	1953	Age of Home / Statistical Model	U	U	UNL	U	N	N/R	N				
2816 LEXINGTON DR	N/A	N	N	Unknown	1952	Age of Home / Statistical Model	U	U	UNL	U	N	N/R	N				
17101 WHITTIER AVE	N/A	N	N	Unknown	1957	Age of Home / Statistical Model	υ	U	UNL	U	N	N/R	N				
2719 TENNYSON PL	N/A	N	N	Unknown	1956	Age of Home / Statistical Model	U	U	UNL	U	N	N/R	N				
17402 HOLMES AVE	N/A	N	N	Unknown		Age of Home / Statistical Model	U	UNL	UNL	NL	N	N/R	N				
2653 W 171ST ST	N/A	N	N	Unknown		Age of Home / Statistical Model	U	UNL	UNL	NL	N	N/R	N				
17140 HILLSIDE AVE	N/A	N 	N	Unknown		Age of Home / Statistical Model	U	U	UNL	U 	N	N/R	N 				
17200 HILLSIDE AVE	N/A	N	N	Unknown		Age of Home / Statistical Model	U	U	UNL	U	N	N/R N/R	N				
17146 HIGHLAND AVE 2657 W 171ST ST	N/A N/A	N	N	Unknown		Age of Home / Statistical Model Age of Home / Statistical Model	11	LINI	UNL	NI NI	N	N/R	N N				
3007 LONGFELLOW AVE	N/A	N	N	Unknown		Age of Home / Statistical Model	IJ	U	UNL	U	N	N/R	N				
17110 WHITMAN AVE	N/A	N	N	Unknown		Age of Home / Statistical Model	U	U	UNL	U	N	N/R	N				
17203 HOLMES AVE	N/A	N	N	Unknown		Visual Confirmation / Statistical Model	U	С	UNL	NL	N	N/R	N				
2808 TENNYSON PL	N/A	N	N	Unknown		Age of Home / Statistical Model	U	U	UNL	U	N	N/R	N				
17104 WHITTIER AVE	N/A	N	N	Unknown		Age of Home / Visual Confirmation	U	U	UNL	U	N	N/R	N				
2812 LEXINGTON DR	N/A	N	N	Unknown	1951	Age of Home / Statistical Model	U	U	UNL	U	N	N/R	N				
17418 HOLMES AVE	N/A	N	N	Unknown	1960	Age of Home / Statistical Model	U	U	UNL	U	N	N/R	N				
17405 HOLMES AVE	N/A	N	N	Unknown	1952	Visual Confirmation / Statistical Model	U	L	UNL	L	N	4/30/2024	N				
17111 WHITTIER AVE	N/A	N	N	Unknown		Age of Home / Statistical Model	U	U	UNL	U	N	N/R	N				
16755 LINCOLN STREET	N/A	N	N	Unknown		Age of Home / Statistical Model	U	U	UNL	U	N	N/R	N				
17091 WOOD STREET	N/A	N	N	Unknown		Age of Home	U	UNL	UNL	NL	N	N/R	N				
17067 LINCOLN STREET	N/A	N	N	Unknown		Age of Home / Statistical Model	U	U	UNL	U	N	N/R	N				
16733 DIXIE HIGHWAY	N/A	N 	N	Unknown		Age of Home / Statistical Model	U	U	UNL	U 	N 	N/R	N				
2238 WEST 170TH STREET	N/A	N	N	Unknown		Age of Home / Statistical Model	U	U	UNL		IN .	N/R	N				
16852 CRANE AVENUE 16881 BULGER AVENUE	N/A N/A	N N	N	Unknown Unknown		Age of Home / Statistical Model Age of Home / Statistical Model	II .	U U	UNL	U	N	N/R N/R	N N				
16909 BULGER AVENUE	N/A N/A	N	N	Unknown		Age of Home / Statistical Model Age of Home / Statistical Model	II	LINI	UNL	NI	N	N/R	N				
TOJOJ BOEGEN AVENUE	IN/ A	11.4	li.a	OHRHOWII	19/0	INSC OF HOME / Statistical Model	l ^v	OIAL	OINL	IVE	114	14/11	14	<u> </u>		<u> </u>	

	Lead and Copper	Is this a high-risk	Service Line Newly		Year Customer	Source of Information Used for Service Line	Gooseneck/	PWS-Owned Service	Customer Side	Classification for	Was Galvanized Service Line Material	Date Customer	Was a Lead Service Line	Date Lead Service Line	Material of Service Line	Has the customer	Date of customer waiver
Service Address	Sample site number.	Facility or Area?	Identified Since Last Submitted Inventory	Service Line was !	Side Service Line was Installed	Identification	Pigtail	Line Material	Service Line Material	Entire Serivice Line	ever downstream of	Notified of Lead Service Line	Previously Replaced at this Location?	Replaced	Replacement	refused access to the property?	or IDPH notification, if customer refused access
	number.			installed	was installed				Material	Line	Lead?	Service Line	this Location:			property:	to property
2120 WEST 170TH STREET	N/A	N	N	Unknown	1955	Age of Home / Statistical Model	U	U	UNL	U	N	N/R	N				
17031 SHEA AVENUE	N/A	N	N	Unknown		Age of Home / Statistical Model	U	UNL	UNL	NL	N	N/R	N				
17065 ANTHONY AVENUE	N/A	N	N	Unknown	1961	Age of Home / Statistical Model	U	UNL	UNL	NL	N	N/R	N				
16842 SHEA AVENUE	N/A	N	N	Unknown		Age of Home / Statistical Model	U	UNL	UNL	NL	N	N/R	N				
1917 WEST 167TH STREET	N/A	N	N	Unknown		Age of Home / Statistical Model	U	U	UNL	U 	N N	N/R	N				
1722 WEST 168TH STREET 16926 CRANE AVENUE	N/A N/A	N	N N	Unknown Unknown		Age of Home / Statistical Model Age of Home / Statistical Model	U II	П	UNL	П	N N	N/R N/R	N				
16809 BULGER AVENUE	N/A	N	N	Unknown		Age of Home / Statistical Model	U	UNL	UNL	NL	N	N/R	N				
16736 WOOD STREET	N/A	N	N	Unknown		Age of Home / Statistical Model	U	U	UNL	U	N	N/R	N				
17309 POE AVE	N/A	N	N	Unknown	1956	Age of Home / Statistical Model	U	U	UNL	U	N	N/R	N				
17215 LONGFELLOW AVE	N/A	N	N	Unknown	1954	Visual Confirmation / Statistical Model	U	С	UNL	NL	N	N/R	N				
17211 LONGFELLOW AVE	N/A	N	N	Unknown		Age of Home / Statistical Model	U	U	UNL	U	N	N/R	N				
17204 LONGFELLOW AVE 17210 HIGHLAND AVE	N/A N/A	N	N	Unknown		Age of Home / Statistical Model Age of Home / Statistical Model	U	UNL	UNL	NL	N	N/R N/R	N N				
17210 HIGHLAND AVE 17211 CALIFORNIA AVE	N/A	N	N	Unknown Unknown		Age of Home / Statistical Model	IJ	П	LINI	U .	N	N/R	N				
17207 HOLMES AVE	N/A	N	N	Unknown		Age of Home / Statistical Model	U	U	UNL	U	N	N/R	N				
17212 LONGFELLOW AVE	N/A	N	N	Unknown		Age of Home / Statistical Model	U	U	UNL	U	N	N/R	N				
2800 W 174TH ST	N/A	N	N	Unknown	1958	Age of Home / Statistical Model	U	U	UNL	U	N	N/R	N				
17351 CALIFORNIA AVE	N/A	N	N	Unknown		Age of Home / Statistical Model	U	U	UNL	U	N	N/R	N				
2809 W 173RD ST	N/A	N	N	Unknown		Age of Home / Statistical Model	U	U	UNL	U	N	N/R	N 				
16954 ANNETTA AVENUE 16943 MURPHY AVENUE	N/A N/A	N	N	Unknown		Age of Home / Notified by Customer Age of Home / Notified by Customer	U	U	C	U	N	N/R N/R	N N				
17030 TRAPET AVENUE	N/A	N	N N	Unknown		Age of Home / Notified by Customer Age of Home / Notified by Customer	11	Ш	C	П	N N	N/R	N N				
2128 WEST 170TH STREET	N/A	N	N	Unknown		Age of Home / Notified by Customer	U	U	C	U	N	N/R	N				
17108 ELM DR	N/A	N	N	Unknown		Age of Home / Notified by Customer	U	UNL	С	NL	N	N/R	N				
3306 MAPLE LN	N/A	N	N	Unknown	1962	Age of Home / Notified by Customer	U	UNL	С	NL	N	N/R	N				
2715 LARKSPUR LN	N/A	N	N	Unknown	1960	Age of Home / Notified by Customer	U	U	С	U	N	N/R	N				
16959 ORCHARD RIDGE AVENUE	N/A	N	N	Unknown		Age of Home / Notified by Customer	U	U	GRR	GRR	Υ	4/30/2024	N				
16745 BULGER AVENUE	N/A	N	N	Unknown		Age of Home / Notified by Customer	U	-		GRR	Y	4/30/2024	N 				
16744 ORCHARD RIDGE AVENUE 16833 SHEA AVENUE	N/A N/A	N	N	Unknown		Age of Home / Notified by Customer Age of Home / Notified by Customer	U	U		GRR GRR	Y	4/30/2024 4/30/2024	N				
16723 BULGER AVENUE	N/A	N	N N	Unknown		Age of Home / Notified by Customer	IJ	U		GRR	Y	4/30/2024	N				
16935 JODAVE AVENUE	N/A	N	N	Unknown		Age of Home / Notified by Customer	U	U	L	L	N	4/30/2024	N				
17077 BULGER AVENUE	N/A	N	N	Unknown	1940	Age of Home / Notified by Customer	U	U	L	L	N	4/30/2024	N				
16724 HEAD AVENUE	N/A	N	N	Unknown	1948	Age of Home / Notified by Customer	U	U	L	L	N	4/30/2024	N				
2430 WEST 170TH STREET	N/A	N	N	Unknown	1956	Age of Home / Notified by Customer	U	U	L	L	N	4/30/2024	N				
16759 HEAD AVENUE	N/A	N	N	Unknown		Age of Home / Notified by Customer	U	U	L	L	N	4/30/2024	N				
16950 JODAVE AVENUE 16732 BULGER AVENUE	N/A	N	N	Unknown		Age of Home / Notified by Customer Age of Home / Notified by Customer	U	U	L	L	N	4/30/2024 4/30/2024	N				
16934 ANNETTA AVENUE	N/A N/A	N	N N	Unknown Unknown		Age of Home / Notified by Customer Age of Home / Notified by Customer	U II	II	L	L	N N	4/30/2024	N N				
16743 SHEA AVENUE	N/A	N	N	Unknown		<null> / Visual Confirmation</null>	U	L	L	L	N	4/30/2024	N				
16841 SHEA AVENUE	N/A	N	N	Unknown		Age of Home / Notified by Customer	U	U	L	L	N	4/30/2024	N				
16841 ORCHARD RIDGE AVENUE	N/A	N	N	Unknown	1955	Age of Home / Notified by Customer	U	U	L	L	N	4/30/2024	N				
17035 WESTERN AVENUE	N/A	N	N	Unknown		Age of Home / Notified by Customer	U	U	L	L	N	4/30/2024	N				
16968 BULGER AVENUE	N/A	N	N	Unknown		Age of Home / Notified by Customer	U	U	L	L	N	4/30/2024	N				
2127 WEST 170TH STREET	N/A N/A	N	N	Unknown		Age of Home / Notified by Customer Age of Home / Notified by Customer	U	U	L	L	N	4/30/2024	N				
16870 TRAPET AVENUE 17055 JODAVE AVENUE	N/A N/A	N	N	Unknown		Age of Home / Notified by Customer Age of Home / Notified by Customer	IJ	U	L	L	N	4/30/2024 4/30/2024	N				
2313 WEST 170TH STREET	N/A	N	N	Unknown		Age of Home / Notified by Customer	U	U	L	L	N	4/30/2024	N				
17084 WINCHESTER AVENUE	N/A	N	N	Unknown		Age of Home / Notified by Customer	U	U	L	L	N	4/30/2024	N				
17054 SHEA AVENUE	N/A	N	N	Unknown	1926	Age of Home / Notified by Customer	U	U	L	L	N	4/30/2024	N				
16842 HEAD AVENUE	N/A	N	N	Unknown		Age of Home / Notified by Customer	U	U	L	L	N	4/30/2024	N				
17036 SHEA AVENUE	N/A	N	N	Unknown		Age of Home / Notified by Customer	U	U	L	L	N	4/30/2024	N 				
17043 HEAD AVENUE	N/A N/A	N	N	Unknown		Age of Home / Notified by Customer	U	U	L	L	N	4/30/2024	N				
17093 ANTHONY AVENUE 17057 HEAD AVENUE	N/A N/A	N	N	Unknown		Age of Home / Notified by Customer Age of Home / Notified by Customer	U	U	L	L	N	4/30/2024 4/30/2024	N				
17037 READ AVENUE	N/A	N	N	Unknown		Age of Home / Statistical Model	U	U	L	L	N	4/30/2024	N				
17092 LINCOLN STREET	N/A	N	N	Unknown		Age of Home / Statistical Model	U	U	L	L	N	4/30/2024	N				
2237 WEST 167TH STREET	N/A	N	N	Unknown		Age of Home / Statistical Model	U	U	L	L	N	4/30/2024	N				
2109 WEST 167TH STREET	N/A	N	N	Unknown		Age of Home / Statistical Model	U	U	L	L	N	4/30/2024	N				<u> </u>
2105 WEST 167TH STREET	N/A	N	N	Unknown		Age of Home / Statistical Model	U	U	L	L	N	4/30/2024	N				
16826 TRAPET AVENUE	N/A	N	N	Unknown		Age of Home / Statistical Model	U	U	L	L	N	4/30/2024	N				
16832 ANTHONY AVENUE	N/A	N	N	Unknown	1951	Age of Home / Statistical Model	U	U	L	L	N	4/30/2024	N				,

	Lead and Copper	Is this a high-risk		Year PWS-Owned Yo		Source of Information Used for Service Line	Gooseneck/	PWS-Owned Service	Customer Side	Classification for	Was Galvanized Service Line Material	Date Customer	Was a Lead Service Line	Date Lead Service Line	Material of Service Line	Has the customer	Date of customer waiver or IDPH notification, if
Service Address	Sample site number.	Facility or Area?	Identified Since Last Submitted Inventory	Service Line was Sic	de Service Line was Installed	Identification	Pigtail	Line Material	Service Line Material	Entire Serivice Line	ever downstream of	Notified of Lead Service Line	Previously Replaced at this Location?	Replaced	Replacement	refused access to the property?	customer refused access to property
											Lead?						
2133 WEST 167TH STREET	N/A	N	N	Unknown		Age of Home / Statistical Model	U	U	L	L	N	4/30/2024	N				
16707 DIXIE HIGHWAY	N/A	N 	N	Unknown		Age of Home / Statistical Model	<u>U</u>	U 	<u>L</u>	L .	N	4/30/2024	N 				
1712 WEST 168TH STREET 1909 WEST 170TH STREET	N/A N/A	N N	N N	Unknown	1	Age of Home / Statistical Model Age of Home / Statistical Model	<u>U</u>	U	L	L	N N	4/30/2024 4/30/2024	N				
2335 WEST 170TH STREET	N/A	N	N	Unknown		Age of Home / Statistical Model	U	U	L	L	N	4/30/2024	N				
17031 TRAPET AVENUE	N/A	N	N	Unknown	1	Age of Home / Statistical Model	U	U	L	L	N	4/30/2024	N				
16751 WOOD STREET	N/A	N	N	Unknown	2001	Age of Home / Statistical Model	U	UNL	L	L	N	4/30/2024	N				
16777 WOOD STREET	N/A	N	N	Unknown	1924	Age of Home / Statistical Model	U	U	L	L	N	4/30/2024	N				
2205 WEST 167TH STREET	N/A	N	N	Unknown	1	Age of Home / Statistical Model	U	U	L	L	N	4/30/2024	N				
2113 WEST 167TH STREET 2137 WEST 167TH STREET	N/A N/A	N	N	Unknown		Age of Home / Statistical Model Age of Home / Statistical Model	U	U	L	L	N	4/30/2024 4/30/2024	N				
2317 WEST 167TH STREET	N/A	N	N	Unknown		Age of Home / Statistical Model	U	U	L	L	N	4/30/2024	N				
16720 WOOD STREET	N/A	N	N	Unknown		Age of Home / Statistical Model	U	U	L	L	N	4/30/2024	N				
16715 DIXIE HIGHWAY	N/A	N	N	Unknown	1952	Age of Home / Statistical Model	U	U	L	L	N	4/30/2024	N				
2209 WEST 167TH STREET	N/A	N	N	Unknown	1953	Age of Home / Statistical Model	U	U	L	L	N	4/30/2024	N				
16729 WESTERN AVENUE	N/A	N	N	Unknown		Age of Home / Statistical Model	U	U	L	L	N	4/30/2024	N				
16727 TRAPET AVENUE	N/A	N	N	Unknown		Age of Home / Statistical Model	U	U	L	L	N	4/30/2024	N				
16726 SHEA AVENUE	N/A N/A	N	N	Unknown		Age of Home / Statistical Model	U	U	L	L	N	4/30/2024	N				
16738 CRANE AVENUE	N/A N/A	N N	N	Unknown	1	Age of Home / Statistical Model Age of Home / Statistical Model	<u>U</u>	U II	L	L	N N	4/30/2024 4/30/2024	N				
16725 ANTHONY AVENUE	N/A	N	N	Unknown		Age of Home / Statistical Model	U	U	L	L	N	4/30/2024	N				
16722 CRANE AVENUE	N/A	N	N	Unknown		Age of Home / Statistical Model	U	U	L	L	N	4/30/2024	N				
16759 TRAPET AVENUE	N/A	N	N	Unknown	1950	Age of Home / Statistical Model	U	U	L	L	N	4/30/2024	N				
2141 WEST 171ST STREET	N/A	N	N	Unknown	1964	Age of Home / Statistical Model	U	UNL	L	L	N	4/30/2024	N				
2175 WEST 171ST STREET	N/A	N	N	Unknown	1964	Age of Home / Statistical Model	U	UNL	L	L	N	4/30/2024	N				
2235 WEST 171ST STREET	N/A	N	N	Unknown		Age of Home / Statistical Model	U	UNL	L	L	N	4/30/2024	N				
2257 WEST 171ST STREET	N/A	N 	N 	Unknown		Age of Home / Statistical Model	<u>U</u>	UNL		L	N	4/30/2024	N 				
3124 SHAGBARK LN 18108 ORLEANS DR	N/A N/A	N N	N	Unknown Unknown		Age of Home / Statistical Model Age of Home / Statistical Model	<u>U</u>	UNL	L	L	N N	4/30/2024 4/30/2024	N				
3521 MARSEILLE LN	N/A	N	N	Unknown		Age of Home / Statistical Model	U	UNL	L	L	N	4/30/2024	N				
17053 WINCHESTER AVENUE	N/A	N	N	Unknown	1	Age of Home / Statistical Model	U	U	L	L	N	4/30/2024	N				
17064 TRAPET AVENUE	N/A	N	N	Unknown	1952	Age of Home / Statistical Model	U	U	L	L	N	4/30/2024	N				
2166 WEST 171ST STREET	N/A	N	N	Unknown	1946	Age of Home / Statistical Model	U	U	L	L	N	4/30/2024	N				
17043 WOOD STREET	N/A	N	N	Unknown	1931	Age of Home / Statistical Model	U	U	L	L	N	4/30/2024	N				
17046 CRANE AVENUE	N/A	N	N	Unknown		Age of Home / Statistical Model	U	UNL	L	L	N	4/30/2024	N				
2201 WEST 170TH STREET	N/A	N	N	Unknown		Age of Home / Statistical Model	U	U	L	L	N	4/30/2024	N				
17051 WINCHESTER AVENUE 17058 DIXIE HIGHWAY	N/A N/A	N N	N	Unknown		Age of Home / Statistical Model Age of Home / Statistical Model	U II	II	L	L	N	4/30/2024 4/30/2024	N				
17060 ORCHARD RIDGE AVENUE	N/A	N	N	Unknown		Age of Home / Statistical Model	U	U	L	L	N	4/30/2024	N				
17093 TRAPET AVENUE	N/A	N	N	Unknown		Age of Home / Statistical Model	U	UNL	L	L	N	4/30/2024	N				
1814 WEST 169TH STREET	N/A	N	N	Unknown	1956	Age of Home / Statistical Model	U	U	L	L	N	4/30/2024	N				
16728 WOOD STREET	N/A	N	N	Unknown	1908	Age of Home / Statistical Model	U	U	L	L	N	4/30/2024	N				
16832 TRAPET AVENUE	N/A	N	N	Unknown	1	Age of Home / Statistical Model	U	U	L	L	N	4/30/2024	N				
1819 WEST 167TH STREET	N/A	N	N	Unknown		Age of Home / Statistical Model	U	U	L	L	N	4/30/2024	N				
1815 WEST 167TH STREET 16732 ORCHARD RIDGE AVENUE	N/A N/A	N	N	Unknown	1	Age of Home / Statistical Model Age of Home / Statistical Model	U II	U	L	L	IN N	4/30/2024 4/30/2024	N				
17038 WINCHESTER AVENUE	N/A	N	N	Unknown	1	Age of Home / Statistical Model Age of Home / Statistical Model	U	U	L	L	N	4/30/2024	N				
17047 LINCOLN STREET	N/A	N	N	Unknown	1	Age of Home / Statistical Model	U	U	L	L	N	4/30/2024	N				
16935 WESTERN AVENUE	N/A	N	N	Unknown	1	Age of Home / Statistical Model	U	U	L	L	N	4/30/2024	N				
16950 PAGE AVENUE	N/A	N	N	Unknown	1892	Age of Home / Statistical Model	U	U	L	L	N	4/30/2024	N				
16923 LINCOLN STREET	N/A	N	N	Unknown		Age of Home / Statistical Model	U	U	L	L	N	4/30/2024	N				
2323 WEST 170TH STREET	N/A	N	N	Unknown	1	Age of Home / Statistical Model	U	UNL	L	L	N	4/30/2024	N				
2117 WEST 170TH STREET	N/A	N	N	Unknown		Age of Home / Statistical Model	U	U	L	L	N	4/30/2024	N				
1911 WEST 170TH STREET 17030 JODAVE AVENUE	N/A N/A	N	N	Unknown		Age of Home / Statistical Model Age of Home / Statistical Model	U II	UNL	I	L I	N	4/30/2024 4/30/2024	N				
16938 PAGE AVENUE	N/A	N	N	Unknown	1	Age of Home / Statistical Model	U	UNL	L	L	N	4/30/2024	N				
2019 WEST 170TH STREET	N/A	N	N	Unknown		Age of Home / Statistical Model	U	U	L	L	N	4/30/2024	N				
17023 TRAPET AVENUE	N/A	N	N	Unknown		Age of Home / Statistical Model	U	U	L	L	N	4/30/2024	N				
2301 WEST 170TH STREET	N/A	N	N	Unknown	1998	Age of Home / Statistical Model	U	UNL	L	L	N	4/30/2024	N				
17039 BULGER AVENUE	N/A	N	N	Unknown	1	Age of Home / Statistical Model	U	U	L	L	N	4/30/2024	N				
17077 SHEA AVENUE	N/A	N	N	Unknown		Age of Home / Statistical Model	U	UNL	L	L	N	4/30/2024	N				
17071 WINCHESTER AVENUE	N/A	N	N	Unknown		Age of Home / Statistical Model	U	U	L	L	N	4/30/2024	N				
2305 WEST 170TH STREET	N/A	N	IN	Unknown	1953	Age of Home / Statistical Model	U	Įυ	L	ĮL.	IN	4/30/2024	IN				

	Lead and Copper	Is this a high-risk		Year PWS-Owned		Source of Information Used for Service Line	Gooseneck/	PWS-Owned Service	Customer Side	Classification for	Was Galvanized Service Line Material		Was a Lead Service Line	Date Lead Service Line	Material of Service Line	Has the customer	Date of customer waiver or IDPH notification, if
Service Address	Sample site number.	Facility or Area?	Identified Since Last Submitted Inventory	Service Line was Installed	Side Service Line was Installed	Identification	Pigtail	Line Material	Service Line Material	Entire Serivice Line	ever downstream of	Notified of Lead Service Line	Previously Replaced at this Location?	Replaced	Replacement	refused access to the property?	customer refused access to property
											Lead?						
2119 WEST 170TH STREET	N/A	N	N	Unknown	1948	Age of Home / Statistical Model	U	U	L	L	N	4/30/2024	N				
17037 HEAD AVENUE	N/A	N	N	Unknown		Age of Home / Statistical Model	U	U	L	L	N	4/30/2024	N				
17023 WINCHESTER AVENUE 17080 ORCHARD RIDGE AVENUE	N/A N/A	N	N	Unknown		Age of Home / Statistical Model Age of Home / Statistical Model	U	UNL	L	L	N	4/30/2024 4/30/2024	N N				
17026 BULGER AVENUE	N/A	N	N	Unknown		Age of Home / Statistical Model	IJ	U	L	L	N	4/30/2024	N				
17042 JODAVE AVENUE	N/A	N	N	Unknown		Age of Home / Statistical Model	U	U	L	L	N	4/30/2024	N				
17035 ORCHARD RIDGE AVENUE	N/A	N	N	Unknown	1968	Age of Home / Statistical Model	U	UNL	L	L	N	4/30/2024	N				
17056 WOOD STREET	N/A	N	N	Unknown	1922	Age of Home / Statistical Model	U	U	L	L	N	4/30/2024	N				
17046 SHEA AVENUE	N/A	N	N	Unknown		Age of Home / Statistical Model	U	U	L	L	N	4/30/2024	N				
17058 ANTHONY AVENUE	N/A	N	N	Unknown		Age of Home / Statistical Model	U	U	<u>L</u>	L	N	4/30/2024	N				
16926 WOOD STREET 16939 CRANE AVENUE	N/A N/A	N	N	Unknown Unknown		Age of Home / Statistical Model Age of Home / Statistical Model	U	U	L	L	N	4/30/2024 4/30/2024	N				
16930 BULGER AVENUE	N/A	N	N	Unknown		Age of Home / Statistical Model	IJ	U		L	N	4/30/2024	N				
2000 170TH STREET	N/A	N	N	Unknown	Unknown	<null> / Statistical Model</null>	U	U	L	L	N	4/30/2024	N				
16930 WINCHESTER AVENUE	N/A	N	N	Unknown	1951	Age of Home / Statistical Model	U	U	L	L	N	4/30/2024	N				
16965 WINCHESTER AVENUE	N/A	N	N	Unknown	1894	Age of Home / Statistical Model	U	U	L	L	N	4/30/2024	N				
16901 SHEA AVENUE	N/A	N	N	Unknown	Unknown	<null> / Statistical Model</null>	U	U	L	L	N	4/30/2024	N				
16826 LINCOLN STREET	N/A	N	N	Unknown		Age of Home / Statistical Model	U	U	L	L	N 	4/30/2024	N				
16910 BULGER AVENUE 16918 WOOD STREET	N/A N/A	N	N	Unknown		Age of Home / Statistical Model Age of Home / Statistical Model	U	U	L	L	N	4/30/2024 4/30/2024	N				
16918 WOOD STREET	N/A N/A	N	N	Unknown		Age of Home / Statistical Model Age of Home / Statistical Model	U	U	L	L	N	4/30/2024	N				
16958 HEAD AVENUE	N/A	N	N	Unknown		Age of Home / Statistical Model	U	U	L	L	N	4/30/2024	N				
16873 HEAD AVENUE	N/A	N	N	Unknown	1951	Age of Home / Statistical Model	υ	U	L	L	N	4/30/2024	N				
16861 ANTHONY AVENUE	N/A	N	N	Unknown	1952	Age of Home / Statistical Model	U	U	L	L	N	4/30/2024	N				
16843 WOOD STREET	N/A	N	N	Unknown	1926	Age of Home / Statistical Model	U	U	L	L	N	4/30/2024	N				
16832 SHEA AVENUE	N/A	N	N	Unknown		Age of Home / Statistical Model	U	U	L	L	N	4/30/2024	N				
16864 SHEA AVENUE	N/A	N	N	Unknown		Age of Home / Statistical Model	U	U	L	L	N	4/30/2024	N				
16861 SHEA AVENUE 1802 WEST 169TH STREET	N/A N/A	N	N	Unknown		Age of Home / Statistical Model Age of Home / Statistical Model	U	U	L	L	N	4/30/2024 4/30/2024	N				
16947 ORCHARD RIDGE AVENUE	N/A	N	N	Unknown		Age of Home / Statistical Model	U	UNL	L	L	N	4/30/2024	N				
16965 SHEA AVENUE	N/A	N	N	Unknown		Age of Home / Statistical Model	U	U	L	L	N	4/30/2024	N				
16809 SHEA AVENUE	N/A	N	N	Unknown	1953	Age of Home / Statistical Model	U	U	L	L	N	4/30/2024	N				
16910 WINCHESTER AVENUE	N/A	N	N	Unknown	1927	Age of Home / Statistical Model	U	U	L	L	N	4/30/2024	N				
16910 HEAD AVENUE	N/A	N	N	Unknown		Age of Home / Statistical Model	U	U	L	L	N	4/30/2024	N				
16959 BULGER AVENUE	N/A	N	N 	Unknown		Age of Home / Statistical Model	U 	U	<u>L</u>	L	N 	4/30/2024	N 				
16949 WOOD STREET 16918 WINCHESTER AVENUE	N/A N/A	N N	N N	Unknown		Age of Home / Statistical Model Age of Home / Statistical Model	U II	U II	L	L	N	4/30/2024 4/30/2024	N N				
1918 WEST 169TH STREET	N/A	N	N	Unknown		Age of Home / Statistical Model	U	U	L	L	N	4/30/2024	N				
16955 SHEA AVENUE	N/A	N	N	Unknown		Age of Home / Statistical Model	U	U	L	L	N	4/30/2024	N				
16963 SHEA AVENUE	N/A	N	N	Unknown	1951	Age of Home / Statistical Model	U	U	L	L	N	4/30/2024	N				
16912 ORCHARD RIDGE AVENUE	N/A	N	N	Unknown	1972	Age of Home / Statistical Model	U	UNL	L	L	N	4/30/2024	N				
16922 LINCOLN STREET	N/A	N	N	Unknown		Age of Home / Statistical Model	U	U	L	L	N	4/30/2024	N				
16965 WESTERN AVENUE	N/A	N	N	Unknown		Age of Home / Statistical Model	U	U	L	L	N	4/30/2024	N				
2308 WEST 170TH STREET 3707 GLYNWOOD LN	N/A N/A	N	N	Unknown		Age of Home / Statistical Model Age of Home / Statistical Model	U	UNL	L	L	N	4/30/2024 4/30/2024	N				
2801 TURTLE CREEK DR	N/A N/A	N	N	Unknown		Age of Home / Statistical Model Age of Home / Statistical Model	U	UNL	L	L	N	4/30/2024	N				
17341 PALMER BLVD	N/A	N	N	Unknown		Age of Home / Statistical Model	U	UNL	L	L	N	4/30/2024	N				
2121 W 171ST ST	N/A	N	N	Unknown		Age of Home / Statistical Model	U	UNL	L	L	N	4/30/2024	N				
2155 W 171ST ST	N/A	N	N	Unknown	1964	Age of Home / Statistical Model	U	UNL	L	L	N	4/30/2024	N				
17403 WELLINGTON DR	N/A	N	N	Unknown		Age of Home / Statistical Model	U	UNL	L	L	N	4/30/2024	N				
3614 TAMARIND LN	N/A	N	N	Unknown		Age of Home / Statistical Model	U	UNL	L	L	N	4/30/2024	N				
3705 TAMARIND LN	N/A	N	N	Unknown		Age of Home / Statistical Model	U	UNL	L	L	N	4/30/2024	N				
3702 GLYNWOOD LN 3408 MONTMARTE AVE	N/A N/A	IN N	N	Unknown Unknown		Age of Home / Statistical Model Age of Home / Statistical Model	U II	UNL	L	L	N	4/30/2024 4/30/2024	N				
17500 CARRIAGEWAY DR	N/A	N	N	Unknown		Age of Home / Statistical Model	U	UNL	L	L	N N	4/30/2024	N				
3604 WELLINGTON CT	N/A	N	N	Unknown		Age of Home / Statistical Model	U	UNL	L	L	N	4/30/2024	N				
17824 RIDGEWOOD DR	N/A	N	N	Unknown		Age of Home / Statistical Model	U	UNL	L	L	N	4/30/2024	N				
18013 CHANTILLY LN	N/A	Υ	N	Unknown	1974	Age of Home / Statistical Model	U	UNL	L	L	N	4/30/2024	N				
3409 FOUNTAINEBLEAU DR	N/A	N	N	Unknown		Age of Home / Statistical Model	U	UNL	L	L	N	4/30/2024	N				
3401 FOUNTAINEBLEAU DR	N/A	N	N	Unknown		Age of Home / Statistical Model	U	UNL	L	L	N	4/30/2024	N				
17680 KEDZIE AVE	N/A	N	N	Unknown		Age of Home / Statistical Model	U	UNL	L	L	N	4/30/2024	N				
17712 STONEBRIDGE DR 17908 CHARTRES CT	N/A N/A	N N	N	Unknown		Age of Home / Statistical Model Age of Home / Statistical Model	II .	UNL	L	L	N	4/30/2024 4/30/2024	N				
17500 CHARTRES CT	IN/M	IA	IN	OHKHOWH	19/1	Age of Hottle / Statistical Model	U	ONL	L	-	IN	4/30/2024	IV				

March Marc																	
March Marc		Lead and Copper	Servio	ice Line Newly	ear PWS-Owned Year Custo	mer Control of the co	Caranash/	DIVIC Occurs d Compile	Customer Side	Classification for		Date Customer	Was a Lead Service Line	Bata Land Comban No.	**************************************	Has the customer	
Company Comp	Service Address		is this a high-risk			Line Identification											customer refused access
March Marc		number.	Subilli	itted inventory	installed was instal	ea			Material	Line	Lead?	Service Line	this Location?			property:	to property
March Marc	17612 SURREY LN	N/A	N N	ı	Inknown	1993 Age of Home / Statistical Model	U	UNL	L	L	N	4/30/2024	N				
March Marc			N N				U	UNL	L	L	N		N				
Commons	17720 STONEBRIDGE DR	N/A	N N	ι	Inknown	1971 Age of Home / Statistical Model	U	UNL	L	L	N	4/30/2024	N				
Section Column		· ·	N N				U	UNL	L	L	N		N				
20 1			N N				U	UNL	L	<u>L</u>	N		N				
State		1471	N N				U	U	L	L	N N		N				
Appendix Color C			N N				U	UNI	L	L	N		N				
Commonstrate Comm		.,,	N N				U	UNL	L	L	N		N				
Company	18005 CHANTILLY LN	N/A	N N	ι	Inknown	1974 Age of Home / Statistical Model	U	UNL	L	L	N	4/30/2024	N				
Manual Control Manu	3509 BORDEAUX CT	N/A	N N	ι	Inknown	1976 Age of Home / Statistical Model	U	UNL	L	L	N	4/30/2024	N				ļ
Manual M		,	N N			-	U	UNL	L	L	N		N				
Misselformarker March Ma			N N				U 	UNL	L .		N 		N 				
March Marc		.,,	N N				11	UNL	L	L	N N		N				
March Marc		.,,	N N				U	UNL	L	L	N		N				
March Marc		N/A	N N	Ĺ			U	UNL	L	L	N		N				
Mathematical Math	3506 FOUNTAINEBLEAU DR	N/A	N N	ι	Inknown	1974 Age of Home / Statistical Model	U	UNL	L	L	N	4/30/2024	N				
Section Sect	18115 FOUNTAINEBLEAU DR	N/A	N N	ι	Inknown	1976 Age of Home / Statistical Model	U	UNL	L	L	N		N				<u> </u>
STATESTICATE STAT		,	N N		-		U	UNL	L	L	N		N				
Second Control Second Se			N N				U	UNL	L	L	N N		N				
2015 2015			N N				U U	LINI	ı	<u>L</u>	N		N				
Second Content		.,,	N N				U	U	L	L	N		N				
2000 2000	17069 WOOD STREET	N/A	N N	L	Inknown	1952 Age of Home / Statistical Model	U	U	L	L	N	4/30/2024	N				
Part	17064 SHEA AVENUE	N/A	N N	ι	Inknown	1927 Age of Home / Statistical Model	U	U	L	L	N	4/30/2024	N				
Second Control Second Se		N/A	N N	L			U	U	L	L	N		N				
Second S		1471	N N				U	U 	L .	<u>L</u>	N 	•	N 				
Second Principle Second Prin		<u>'</u>	N N			·	U	U	L	L	N N		N				
Separate		,	N N				U	U	L	L	N		N				
Section Sect		N/A	N N	L			U	U	L	L	N		N				
Section of the sect	16930 JODAVE AVENUE	N/A	N N	ι	Inknown	1920 Age of Home / Statistical Model	U	U	L	L	N	4/30/2024	N				
Seed Confessional Confessiona	16756 CRANE AVENUE	N/A	N N	ι	Inknown	1955 Age of Home / Statistical Model	U	U	L	L	N	4/30/2024	N				
100 100			N N			,	U	U	L	L	N		N				
See No. See		.,,	N N			,	U	U	L	L	N N	•	N				
1985 1985		.,,	N N				II	U U	ı		N		N				
1922 1922		,	N N			,	U	U	L	L	N	, ,	N				
SEAT MATERIAL NA	1937 WEST 170TH STREET	N/A	N N	ι	Inknown	1929 Age of Home / Statistical Model	U	U	L	L	N	4/30/2024	N				
2009 WEST 170TH STREET	16923 SHEA AVENUE	N/A	N N	ι	Jnknown Unknown	<null> / Statistical Model</null>	U	U	L	L	N	4/30/2024	N				
1977 BATHOMY AVPNUE	1917 WEST 170TH STREET	N/A	N N	ι		•	U	U	L	L	N		N				
1975 ALFORD AVENUE			N N			,	U	U	L	L	N		N				
1906 UNCOLN STREET			N N				U	UNI	L	I.	N		N				
1907 CRANE AVENUE		.,,.,	N N			-	U	U	L	L	N		N				
17057 BULGER AVENUE N/A N N Unknown 1993 Age of Home / Statistical Model U U U L L N N 4/30/2024 N N N 1/30/2024 N N N N Unknown 1993 Age of Home / Statistical Model U U UNL L N N 4/30/2024 N N N N N UNKNOWN 1993 Age of Home / Statistical Model U U U U L N N N 1/30/2024 N N N N N UNKNOWN 1993 Age of Home / Statistical Model U U U U L N N N 1/30/2024 N N N N UNKNOWN 1993 Age of Home / Statistical Model U U U U L N N 1/30/2024 N N N N UNKNOWN 1995 Age of Home / Statistical Model U U U U L N N 1/30/2024 N N N N N UNKNOWN 1995 Age of Home / Statistical Model U U U N L L N N 1/30/2024 N N N N N UNKNOWN 1995 Age of Home / Statistical Model U U U U L N N 1/30/2024 N N N N N UNKNOWN 1995 Age of Home / Statistical Model U U U U L N N 1/30/2024 N N N N N UNKNOWN 1995 Age of Home / Statistical Model U U U U L L N N 1/30/2024 N N N N N UNKNOWN 1995 Age of Home / Statistical Model U U U U L L N N 1/30/2024 N N N N N UNKNOWN 1995 Age of Home / Statistical Model U U U U L L N N 1/30/2024 N N N N N UNKNOWN 1993 Age of Home / Statistical Model U U U U L L N N 1/30/2024 N N N N N UNKNOWN 1993 Age of Home / Statistical Model U U U U L L N N 1/30/2024 N N N N N UNKNOWN 1993 Age of Home / Statistical Model U U U U L L N N 1/30/2024 N N N N N UNKNOWN 1993 Age of Home / Statistical Model U U U U L L N N 1/30/2024 N N N N N UNKNOWN 1993 Age of Home / Statistical Model U U U U L L N N 1/30/2024 N N N N N UNKNOWN 1995 Age of Home / Statistical Model U U U L L N N 1/30/2024 N N N N N UNKNOWN 1995 Age of Home / Statistical Model U U U L L N N 1/30/2024 N N N N N UNKNOWN 1995 Age of Home / Statistical Model U U U L L N N 1/30/2024 N N N N N UNKNOWN 1995 Age of Home / Statistical Model U U U U L N N 1/30/2024 N N N N N N UNKNOWN 1995 Age of Home / Statistical Model U U U U N N 1/30/2024 N N N N N N N N N N UNKNOWN 1995 Age of Home / Statistical Model U U U N N 1/30/2024 N N N N N N N N N N N N N N N N N N N		,	N N				U	U	L	L	N	•	N				
17068 SHEA AVENUE N/A N N Unknown 1969 Age of Home / Statistical Model U UNL L N 4/30/2024 N	17093 WINCHESTER AVENUE	N/A	N N	ι	Inknown	1948 Age of Home / Statistical Model	U	U	L	L	N	4/30/2024	N				
1705 WINCHESTER AVENUE		N/A	N N	L			U	U	L	L	N		N				
17063 ORCHARD RIDGE AVENUE N/A N N N Unknown 1995 Age of Home / Statistical Model U U U L L N N 4/30/2024 N N 17063 ORCHARD RIDGE AVENUE N/A N N N Unknown 1996 Age of Home / Statistical Model U U U L L N N 4/30/2024 N N N N N N N N N N N N N N N N N N N		.,,	N N				U	UNL	L	L	N		N				
17080 ANTHONY AVENUE N/A N N Unknown 1996 Age of Home / Statistical Model U UNL L L N N 4/30/2024 N N 17081 CRANE AVENUE N/A N N N Unknown 1993 Age of Home / Statistical Model U U U L L N N 4/30/2024 N N 17081 CRANE AVENUE N/A N N N Unknown 1913 Age of Home / Statistical Model U U U L L N N 4/30/2024 N N N N N N Unknown 1913 Age of Home / Statistical Model U U U U L N N 4/30/2024 N N N N N N N N N N N N N N N N N N N			N N				U	U	L	L	N		N				
17063 BULGER AVENUE N/A N N Unknown 1939 Age of Home / Statistical Model U U U L L L N A 4/30/2024 N N N N N Unknown 1925 Age of Home / Statistical Model U U U L L L N N A/30/2024 N N N N N N Unknown 1933 Age of Home / Statistical Model U U U L L N N A/30/2024 N N N N N N Unknown 1933 Age of Home / Statistical Model U U U L L N N A/30/2024 N N N N N N Unknown 1898 Age of Home / Statistical Model U U U L L N N A/30/2024 N N N N N Unknown 1935 Age of Home / Statistical Model U U U L L N N A/30/2024 N N N N N N Unknown 1955 Age of Home / Statistical Model U U U U L L N N A/30/2024 N N N N N N Unknown 1953 Age of Home / Statistical Model U U U U L L N N A/30/2024 N N N N N Unknown 1954 Age of Home / Statistical Model U U U U L L N N A/30/2024 N N N N N N Unknown 1954 Age of Home / Statistical Model U U U U L L N N A/30/2024 N N N N N Unknown 1954 Age of Home / Statistical Model U U U U L L N N A/30/2024 N N N N N N Unknown 1954 Age of Home / Statistical Model U U U U L L N N A/30/2024 N N N N N N Unknown 1954 Age of Home / Statistical Model U U U U L L N N A/30/2024 N N N N N Unknown 1954 Age of Home / Statistical Model U U U U L L N N A/30/2024 N N N N N N Unknown 1955 Age of Home / Statistical Model U U U U L L N N A/30/2024 N N N N N Unknown 1955 Age of Home / Statistical Model U U U U L L N N A/30/2024 N N N N N Unknown 1955 Age of Home / Statistical Model U U U U L L N N A/30/2024 N N N N N Unknown 1955 Age of Home / Statistical Model U U U U L L N N A/30/2024 N N N N N Unknown 1955 Age of Home / Statistical Model U U U U U L L N N A/30/2024 N N N N N Unknown 1955 Age of Home / Statistical Model U U U U U L L N N A/30/2024 N N N N N N U Unknown 1955 Age of Home / Statistical Model U U U U U L L N N A/30/2024 N N N N N N U Unknown 1955 Age of Home / Statistical Model U U U U U L L N N A/30/2024 N N N N N N N U Unknown 1955 Age of Home / Statistical Model U U U U U L L N N A/30/2024 N N N N N N N N N N U U N N N N N N N		•	N N				U	UNI	L	L L	N		N				
17081 CRANE AVENUE N/A N N Unknown 1925 Age of Home / Statistical Model U U U L L N A/30/2024 N S STATE OF THE NORTH OF TH		,,,,	N N				U	U	L	L	N		N				
16737 LINCOLN STREET N/A N N N Unknown 1898 Age of Home / Statistical Model U U U L L L N N 4/30/2024 N S STATE OF HOME / Statistical Model U U U U L L L N N 4/30/2024 N S STATE OF HOME / Statistical Model U U U U U U U U U U U U U U U U U U U			N N			_	U	U	L	L	N		N				
16830 BULGER AVENUE N/A N N Unknown 1957 Age of Home / Statistical Model U U U L L L N N 4/30/2024 N	17077 WINCHESTER AVENUE	N/A	N N	ι	Inknown	1913 Age of Home / Statistical Model	U	U	L	L	N	4/30/2024	N				
16827 HEAD AVENUE N/A N N Unknown 1948 Age of Home / Statistical Model U U U L L L N N 4/30/2024 N		•	N N			,	U	U	L	L	N		N				
16732 SHEA AVENUE N/A N N Unknown 1951 Age of Home / Statistical Model U U U L L L N 4/30/2024 N		,	N N				U	U	L	L	N		N				
16825 LINCOLN STREET N/A N N Unknown 1934 Age of Home / Statistical Model U U L L N 4/30/2024 N N Image: Control of the		.,,	N N				U	U	L	L	N		N				
16832 BULGER AVENUE N/A N N Unknown 1955 Age of Home / Statistical Model U U L L N 4/30/2024 N		,	N N				U	U	L	L	N		N				
			N N				U	U	L	L	N		N				
		· ·	N N			_	U	U	L	L	N		N				

	Lead and Copper	Is this a high-risk	vice Line Newly	Year PWS-Owned	Year Customer	Source of Information Used for Service Line	Gooseneck/	PWS-Owned Service	Customer Side	Classification for	Was Galvanized Service Line Material	Date Customer	Was a Lead Service Line	Data Load Sarvice Line	Material of Service Line	Has the customer	Date of customer waiver
Service Address	Sample site number.	Facility or Area?	ntified Since Last	Service Line was Installed	Side Service Line was Installed	Identification	Pigtail	Line Material	Service Line Material	Entire Serivice Line	ever downstream of	Notified of Lead Service Line	Previously Replaced at this Location?	Replaced	Replacement	refused access to the property?	or IDPH notification, if customer refused access
	number.	503.1	,,,,,,,,,,,,,,,,,,,,,,,,,,,,,,,,,,,,,,,	mstalleu	was ilistalled				iviateriai	Line	Lead?	Service Line	tilis Location:			property:	to property
16739 WESTERN AVENUE	N/A	N N		Unknown	1954	Age of Home / Statistical Model	U	U	L	L	N	4/30/2024	N				
16738 BULGER AVENUE	N/A	N N	l	Unknown		Age of Home / Statistical Model	U	U	L	L	N	4/30/2024	N				
1802 WEST 170TH STREET	N/A	N N	l	Unknown	1984	Age of Home / Statistical Model	U	UNL	L	L	N .	4/30/2024	N				
2033 WEST 170TH STREET	N/A	N N		Unknown		Age of Home / Statistical Model	U	U	L	L	N	4/30/2024	N				
16931 WINCHESTER AVENUE	N/A	N N		Unknown		Age of Home / Statistical Model	U	U 	L		N	4/30/2024	N				
2123 WEST 170TH STREET 16931 SHEA AVENUE	N/A N/A	N N		Unknown Unknown		Age of Home / Statistical Model Age of Home / Statistical Model	11	П	L I	L	N N	4/30/2024 4/30/2024	N				
2135 WEST 170TH STREET	N/A	N N		Unknown		Age of Home / Statistical Model	U	U	L	L	N	4/30/2024	N				
2221 WEST 170TH STREET	N/A	N N		Unknown		Age of Home / Statistical Model	U	U	L	L	N	4/30/2024	N				
17026 WINCHESTER AVENUE	N/A	N N	ı	Unknown	1952	Age of Home / Statistical Model	U	U	L	L	N	4/30/2024	N				
16947 SHEA AVENUE	N/A	N N		Unknown		Age of Home / Statistical Model	U	U	L	L	N	4/30/2024	N				
17023 LINCOLN STREET	N/A	N N		Unknown		Age of Home / Statistical Model	U	U	L		N	4/30/2024	N 				
17038 WOOD STREET 2121 WEST 170TH STREET	N/A N/A	N N		Unknown Unknown		Age of Home / Statistical Model Age of Home / Statistical Model	11	U	L I	L .	N	4/30/2024 4/30/2024	N				
17029 JODAVE AVENUE	N/A	N N		Unknown		Age of Home / Statistical Model	U	U	L	L	N	4/30/2024	N				
17022 TRAPET AVENUE	N/A	N N	ı	Unknown		Age of Home / Statistical Model	U	U	L	L	N	4/30/2024	N				
17034 LINCOLN STREET	N/A	N N	l	Unknown	Unknown	<null> / Statistical Model</null>	U	U	L	L	N	4/30/2024	N				
17039 LINCOLN STREET	N/A	N N	l	Unknown		Age of Home / Statistical Model	U	U	L	L	N	4/30/2024	N				
17059 WOOD STREET	N/A	N N		Unknown		Age of Home / Statistical Model	U	U	L	L	N .	4/30/2024	N				
17054 TRAPET AVENUE 17022 WINCHESTER AVENUE	N/A N/A	N N		Unknown Unknown		Age of Home / Statistical Model Age of Home / Statistical Model	U	U		L	N	4/30/2024 4/30/2024	N				
17042 TRAPET AVENUE	N/A	N N		Unknown		Age of Home / Statistical Model	U U	LINI	l I	ı	N	4/30/2024	N				
16901 JODAVE AVENUE	N/A	N N		Unknown		Age of Home / Statistical Model	U	U	L	L	N	4/30/2024	N				
1709 WEST 169TH STREET	N/A	N N	l	Unknown	1947	Age of Home / Statistical Model	U	U	L	L	N	4/30/2024	N				
16728 WINCHESTER AVENUE	N/A	N N	l	Unknown	1952	Age of Home / Statistical Model	U	U	L	L	N .	4/30/2024	N				
16776 ANTHONY AVENUE	N/A	N N		Unknown		Age of Home / Statistical Model	U	UNL	L	L	N	4/30/2024	N				
1710 CHARLESTON LANE	N/A	N N		Unknown		Age of Home / Statistical Model	U	U	L	L	N	4/30/2024	N				
16750 HEAD AVENUE 16923 JODAVE AVENUE	N/A N/A	N N		Unknown Unknown		Age of Home / Statistical Model Age of Home / Statistical Model	U	U	L	L	N ·	4/30/2024 4/30/2024	N				
16839 WESTERN AVENUE	N/A	N N		Unknown		Age of Home / Statistical Model	U	U	L	L	N	4/30/2024	N				
16846 CRANE AVENUE	N/A	N N		Unknown		Age of Home / Statistical Model	U	U	L	L	N	4/30/2024	N				
16861 ORCHARD RIDGE AVENUE	N/A	N N	l	Unknown	1954	Age of Home / Statistical Model	U	U	L	L	N	4/30/2024	N				
1728 WEST 169TH STREET	N/A	N N	l	Unknown		Age of Home / Statistical Model	U	U	L	L	N	4/30/2024	N				
1810 WEST 169TH STREET	N/A	N N		Unknown		Age of Home / Statistical Model	U	U	L	L	N ·	4/30/2024	N				
16872 TRAPET AVENUE	N/A N/A	N N		Unknown		Age of Home / Statistical Model	U	U	L	L	N	4/30/2024	N				
16953 PAGE AVENUE 16769 SHEA AVENUE	N/A N/A	N N		Unknown Unknown		Age of Home / Statistical Model Age of Home / Statistical Model	U	U	L	L	N N	4/30/2024 4/30/2024	N				
16805 ORCHARD RIDGE AVENUE	N/A	N N		Unknown		Age of Home / Statistical Model	U	U	L	L	N .	4/30/2024	N				
1724 CHARLESTON LANE	N/A	N N	l	Unknown	1923	Age of Home / Statistical Model	U	U	L	L	N	4/30/2024	N				
16779 ORCHARD RIDGE AVENUE	N/A	N N	l	Unknown	1950	Age of Home / Statistical Model	U	U	L	L	N .	4/30/2024	N				
16843 ANTHONY AVENUE	N/A	N N		Unknown		Age of Home / Statistical Model	U	U	L	L	N	4/30/2024	N				
16867 CRANE AVENUE	N/A	N N		Unknown		Age of Home / Statistical Model	U	U 	L	<u>.</u>	N	4/30/2024	N				
17031 CRANE AVENUE 16825 WOOD STREET	N/A N/A	N N		Unknown Unknown		Age of Home / Statistical Model Age of Home / Statistical Model	11	UNL	L I	L	N N	4/30/2024 4/30/2024	N				
17030 WOOD STREET	N/A	N N		Unknown		Age of Home / Statistical Model	U	U	L	L	N	4/30/2024	N				
2233 WEST 167TH STREET	N/A	N N		Unknown		Age of Home / Statistical Model	U	U	L	L	N	4/30/2024	N				
2217 WEST 170TH STREET	N/A	N N	l	Unknown	1982	Age of Home / Statistical Model	U	UNL	L	L	N	4/30/2024	N				
1709 WEST 168TH STREET	N/A	N N		Unknown		Age of Home / Statistical Model	U	U	L	L	N	4/30/2024	N				
17031 HEAD AVENUE	N/A	N N		Unknown		Age of Home / Statistical Model	U	U	L	L	N	4/30/2024	N				
16780 SHEA AVENUE	N/A	N N		Unknown		Age of Home / Statistical Model	U	U	L	L	N	4/30/2024	N				
17030 ANTHONY AVENUE 16723 WESTERN AVENUE	N/A N/A	N N		Unknown Unknown	Unknown 1950	<null> / Statistical Model Age of Home / Statistical Model</null>	U	U	L	L	N	4/30/2024 4/30/2024	N				
1913 WEST 170TH STREET	N/A	N N		Unknown		Age of Home / Statistical Model	U	U	L	L	N	4/30/2024	N				
16905 SHEA AVENUE	N/A	N N		Unknown	Unknown	<null> / Statistical Model</null>	U	U	L	L	N	4/30/2024	N				
2101 WEST 170TH STREET	N/A	N N	l	Unknown	1924	Age of Home / Statistical Model	U	U	L	L	N	4/30/2024	N				
16958 DIXIE HIGHWAY	N/A	N N		Unknown	Unknown	<null> / Statistical Model</null>	U	U	L	L	N	4/30/2024	N				
17025 CRANE AVENUE	N/A	N N		Unknown		Age of Home / Statistical Model	U	UNL	L .	L .	N	4/30/2024	N 				
1932 WEST 169TH STREET	N/A N/A	N N		Unknown		Age of Home / Statistical Model	U	U	L	L	N	4/30/2024	N				
2313 WEST 167TH STREET 16962 BULGER AVENUE	N/A N/A	N N		Unknown Unknown		Age of Home / Statistical Model Age of Home / Statistical Model	U	U	L	L	N	4/30/2024 4/30/2024	N				
17068 WOOD STREET	N/A	N N		Unknown		Age of Home / Statistical Model	U	U	L	L	N	4/30/2024	N				
16903 HEAD AVENUE	N/A	N N		Unknown		Age of Home / Statistical Model	U	U	L	L	N	4/30/2024	N				
17089 CRANE AVENUE	N/A	lu lu		Unknown		Age of Home / Statistical Model	lu	LINI			N	4/30/2024	N				

	Lead and Copper			Year PWS-Owned Y		Source of Information Used for Service Line	Gooseneck/	PWS-Owned Service	Customer Side	Classification for	Was Galvanized Service Line Material		Was a Lead Service Line	Date Lead Service Line	Material of Service Line	Has the customer	Date of customer waiver or IDPH notification, if
Service Address	Sample site number.	Facility or Area? Subn	ntified Since Last mitted Inventory	Service Line was Si Installed	de Service Line was Installed	Identification	Pigtail	Line Material	Service Line Material	Entire Serivice Line	ever downstream of	Notified of Lead Service Line	Previously Replaced at this Location?	Replaced	Replacement	refused access to the property?	customer refused access to property
											Lead?						to property
16914 ANTHONY AVENUE	N/A	N N		Unknown	1955	Age of Home / Statistical Model	U	U	L	L	N	4/30/2024	N				
16914 HEAD AVENUE	N/A	N N		Unknown		Age of Home / Statistical Model	U	U	L	L	N	4/30/2024	N				
2117 WEST 167TH STREET	N/A	N N		Unknown		Age of Home / Statistical Model	U	U	L	L	N	4/30/2024	N				
16924 ORCHARD RIDGE AVENUE 16724 SHEA AVENUE	N/A N/A	N N		Unknown		Age of Home / Statistical Model Age of Home / Statistical Model	U II	UNL	L	L	N N	4/30/2024 4/30/2024	N N				
1727 WEST 170TH STREET	N/A	N N		Unknown		Age of Home / Statistical Model	U	U	L	L	N	4/30/2024	N				
17050 WOOD STREET	N/A	N N		Unknown	1908	Age of Home / Statistical Model	U	U	L	L	N	4/30/2024	N				
1907 WEST 170TH STREET	N/A	N N		Unknown	1996	Age of Home / Statistical Model	U	UNL	L	L	N .	4/30/2024	N				
16830 ANTHONY AVENUE	N/A	N N		Unknown		Age of Home / Statistical Model	U	UNL	L	L	N	4/30/2024	N				
2111 WEST 170TH STREET	N/A	N N		Unknown		Age of Home / Statistical Model	U	U	L	L	N	4/30/2024	N				
16833 HEAD AVENUE 16803 CRANE AVENUE	N/A N/A	N N		Unknown Unknown		Age of Home / Statistical Model Age of Home / Statistical Model	U	U	L	L	N ·	4/30/2024 4/30/2024	N N				
2039 WEST 170TH STREET	N/A	N N		Unknown		Age of Home / Statistical Model	U	U	L	L	N	4/30/2024	N				
16822 WOOD STREET	N/A	N N		Unknown		Age of Home / Statistical Model	U	U	L	L	N	4/30/2024	N				
2235 WEST 170TH STREET	N/A	N N		Unknown	1952	Age of Home / Statistical Model	U	U	L	L	N	4/30/2024	N				
17034 ORCHARD RIDGE AVENUE	N/A	N N		Unknown	1926	Age of Home / Statistical Model	U	U	L	L	N	4/30/2024	N				
2309 WEST 170TH STREET	N/A	N N		Unknown		Age of Home / Statistical Model	U	U	L	L	N	4/30/2024	N				
2229 WEST 170TH STREET 17065 TRAPET AVENUE	N/A	N N		Unknown		Age of Home / Statistical Model	U	U 	L		N	4/30/2024	N N				
2239 WEST 170TH STREET	N/A N/A	N N		Unknown		Age of Home / Statistical Model Age of Home / Statistical Model	U U	U U	L	L	N N	4/30/2024 4/30/2024	N N				
16950 BULGER AVENUE	N/A	N N		Unknown		Age of Home / Statistical Model	U	U	L	L	N .	4/30/2024	N				
16786 WOOD STREET	N/A	N N		Unknown	1994	Age of Home / Statistical Model	U	UNL	L	L	N	4/30/2024	N				
16963 TRAPET AVENUE	N/A	N N		Unknown	1971	Age of Home / Statistical Model	U	UNL	L	L	N	4/30/2024	N				
16744 BULGER AVENUE	N/A	N N		Unknown	1948	Age of Home / Statistical Model	U	U	L	L	N	4/30/2024	N				
16969 ORCHARD RIDGE AVENUE	N/A	N N		Unknown		Age of Home / Statistical Model	U	U	L	L	N ·	4/30/2024	N				
16751 BULGER AVENUE 2322 WEST 170TH STREET	N/A N/A	N N		Unknown		Age of Home / Statistical Model Age of Home / Statistical Model	U	U	L	L	N	4/30/2024 4/30/2024	N				
1925 WEST 170TH STREET	N/A	N N		Unknown		Age of Home / Statistical Model	П	LINI	L I	ı	N	4/30/2024	N				
16927 JODAVE AVENUE	N/A	N N		Unknown		Age of Home / Statistical Model	U	U	L	L	N	4/30/2024	N				
16954 HEAD AVENUE	N/A	N N		Unknown	1939	Age of Home / Statistical Model	U	U	L	L	N	4/30/2024	N				
16759 ANTHONY AVENUE	N/A	N N		Unknown		Age of Home / Statistical Model	U	U	L	L	N	4/30/2024	N				
16964 SHEA AVENUE	N/A	N N		Unknown		Age of Home / Statistical Model	U	U	L	L	N	4/30/2024	N				
16765 HEAD AVENUE 2139 WEST 170TH STREET	N/A N/A	N N		Unknown		Age of Home / Statistical Model Age of Home / Statistical Model	U	U	L	L	N .	4/30/2024 4/30/2024	N N				
17023 BULGER AVENUE	N/A	N N		Unknown		Age of Home / Statistical Model	U	U	L	L	N	4/30/2024	N N				
16750 ANTHONY AVENUE	N/A	N N		Unknown		Age of Home / Statistical Model	U	U	L	L	N	4/30/2024	N				
17043 BULGER AVENUE	N/A	N N		Unknown	1924	Age of Home / Statistical Model	U	U	L	L	N	4/30/2024	N				
16726 ORCHARD RIDGE AVENUE	N/A	N N		Unknown		Age of Home / Statistical Model	U	U	L	L	N	4/30/2024	N				
17026 SHEA AVENUE	N/A	N N		Unknown		Age of Home / Statistical Model	U	U	L	L	N ·	4/30/2024	N				
2011 WEST 170TH STREET	N/A	N N		Unknown		Age of Home / Statistical Model	U	U	L		N	4/30/2024	N N				
17054 CRANE AVENUE 1701 WEST 168TH STREET	N/A N/A	N N		Unknown		Age of Home / Statistical Model Age of Home / Statistical Model	11	LINI	L	L	N N	4/30/2024 4/30/2024	N N				
16883 CRANE AVENUE	N/A	N N		Unknown		Age of Home / Statistical Model	U	U	L	L	N	4/30/2024	N				
16903 WINCHESTER AVENUE	N/A	N N		Unknown		Age of Home / Statistical Model	U	U	L	L	N	4/30/2024	N				
16840 BULGER AVENUE	N/A	N N		Unknown	1951	Age of Home / Statistical Model	U	U	L	L	N	4/30/2024	N				
16877 HEAD AVENUE	N/A	N N		Unknown		Age of Home / Statistical Model	U	U	L	L	N	4/30/2024	N				
16962 LINCOLN STREET	N/A	N N		Unknown		Age of Home / Statistical Model	U	U	L	L	N	4/30/2024	N				
16732 TRAPET AVENUE 16826 WOOD STREET	N/A N/A	N N		Unknown		Age of Home / Statistical Model Age of Home / Statistical Model	11	11	L I	l .	N	4/30/2024 4/30/2024	N N				
16826 WOOD STREET 16821 ORCHARD RIDGE AVENUE	N/A N/A	N N		Unknown		Age of Home / Statistical Model Age of Home / Statistical Model	U	U	L	L	N	4/30/2024 4/30/2024	N				
16969 LINCOLN STREET	N/A	N N		Unknown		Age of Home / Statistical Model	U	U	L	L	N	4/30/2024	N				
16841 BULGER AVENUE	N/A	N N		Unknown		Age of Home / Statistical Model	U	UNL	L	L	N	4/30/2024	N				
16876 DIXIE HIGHWAY	N/A	N N		Unknown		Age of Home	U	U	L	L	N	4/30/2024	N				
16907 ORCHARD RIDGE AVENUE	N/A	N N		Unknown		Age of Home / Statistical Model	U	UNL	L	L	N	4/30/2024	N				
16937 ANTHONY AVENUE	N/A	N N		Unknown		Age of Home / Statistical Model	U	U	L	L	N	4/30/2024	N				
2102 WEST 170TH STREET 2014 WEST 170TH STREET	N/A N/A	N N		Unknown Unknown		Age of Home / Statistical Model Age of Home / Statistical Model	U II	LINI	l	I	N	4/30/2024 4/30/2024	N				
17059 ANTHONY AVENUE	N/A	N N		Unknown		Age of Home / Statistical Model	U	U	L	L	N	4/30/2024	N .				
16930 LINCOLN STREET	N/A	N N		Unknown		Age of Home / Statistical Model	U	U	L	L	N	4/30/2024	N				
16962 TRAPET AVENUE	N/A	N N		Unknown	1913	Age of Home / Statistical Model	U	U	L	L	N	4/30/2024	N				
16826 ORCHARD RIDGE AVENUE	N/A	N N		Unknown		Age of Home / Statistical Model	U	U	L	L	N	4/30/2024	N				
16964 ORCHARD RIDGE AVENUE	N/A	N N		Unknown		Age of Home / Statistical Model	U	U	L	L .	N	4/30/2024	N				
16733 BULGER AVENUE	N/A	N N		Unknown	1948	Age of Home / Statistical Model	U	U	L	L	N	4/30/2024	N				

	Lead and Copper			ear PWS-Owned		Source of Information Used for Service Line	Gooseneck/	PWS-Owned Service	Customer Side	Classification for	Was Galvanized Service Line Material			Date Lead Service Line	Material of Service Line	Has the customer	Date of customer waiver or IDPH notification, if
Service Address	Sample site number.	Facility or Area? Identific	ied Since Last Se	ervice Line was Installed	Side Service Line was Installed	Identification	Pigtail	Line Material	Service Line Material	Entire Serivice Line	ever downstream of	Notified of Lead Service Line	Previously Replaced at this Location?	Replaced	Replacement	refused access to the property?	customer refused access
	number.			mistaneu	was mstaneu				iviaterial	Lille	Lead?	Jei vice Lille	1115 25 64 15 11			property.	to property
16972 ANTHONY AVENUE	N/A	N N	Uni	nknown	1950	Age of Home / Statistical Model	U	U	L	L	N	4/30/2024	N				
17055 SHEA AVENUE	N/A	N N	Uni	nknown	Unknown	<null> / Statistical Model</null>	U	U	L	L	N	4/30/2024	N				
2326 WEST 170TH STREET	N/A	N N	Uni	nknown		Age of Home / Statistical Model	U	U	L	L	N	4/30/2024	N				
17031 DIXIE HIGHWAY	N/A	N N		nknown		Age of Home / Statistical Model	U	U	L	L	N	4/30/2024	N				
1921 WEST 170TH STREET 17031 ORCHARD RIDGE AVENUE	N/A N/A	N N		nknown		Age of Home / Statistical Model Age of Home / Statistical Model	U	U	L	L	N	4/30/2024 4/30/2024	N				
16969 TRAPET AVENUE	N/A	N N		nknown		Age of Home / Statistical Model	U	U	L	L	N	4/30/2024	N				
1733 WEST 170TH STREET	N/A	N N		nknown	Unknown	<null> / Statistical Model</null>	U	U	L	L	N	4/30/2024	N				
1939 WEST 170TH STREET	N/A	N N	Uni	nknown	1952	Age of Home / Statistical Model	U	U	L	L	N	4/30/2024	N				
2131 WEST 170TH STREET	N/A	N N	Uni	nknown	1936	Age of Home / Statistical Model	U	U	L	L	N	4/30/2024	N				
17031 JODAVE AVENUE	N/A	N N		nknown		Age of Home / Statistical Model	U	U	L	L	N	4/30/2024	N				
17072 BULGER AVENUE	N/A	N N		nknown		Age of Home / Statistical Model	U	U 	L	L .	N 	4/30/2024	N 				
17043 JODAVE AVENUE 16903 ANTHONY AVENUE	N/A N/A	N N		nknown		Age of Home / Statistical Model Age of Home / Statistical Model	11	U	L	L .	N	4/30/2024 4/30/2024	N				
16937 CRANE AVENUE	N/A	N N		nknown		Age of Home / Statistical Model	U	U	L	L	N	4/30/2024	N				
16947 BULGER AVENUE	N/A	N N		nknown		Age of Home / Statistical Model	U	U	L	L	N	4/30/2024	N				
2319 WEST 170TH STREET	N/A	N N	Uni	nknown	1950	Age of Home / Statistical Model	U	U	L	L	N	4/30/2024	N				
16901 ORCHARD RIDGE AVENUE	N/A	N N	Uni	nknown	1973	Age of Home / Statistical Model	U	UNL	L	L	N	4/30/2024	N				
16929 WOOD STREET	N/A	N N		nknown		Age of Home / Statistical Model	U	U	L	L	N	4/30/2024	N				
17031 ANTHONY AVENUE	N/A	N N		nknown		Age of Home / Statistical Model	U	U	L	L	N	4/30/2024	N				
16969 BULGER AVENUE	N/A N/A	N N		nknown		Age of Home / Statistical Model Age of Home / Statistical Model	U	U	L	L	N	4/30/2024 4/30/2024	N				
17043 ORCHARD RIDGE AVENUE 16943 CRANE AVENUE	N/A	N N		nknown		Age of Home / Statistical Model	II	II	ı	ı	N	4/30/2024	N				
16872 SHEA AVENUE	N/A	N N		nknown		Age of Home / Statistical Model	U	U	L	L	N	4/30/2024	N				
16927 CRANE AVENUE	N/A	N N	Uni	nknown	1924	Age of Home / Statistical Model	U	U	L	L	N	4/30/2024	N				
16946 HEAD AVENUE	N/A	N N	Uni	nknown	1927	Age of Home / Statistical Model	U	U	L	L	N	4/30/2024	N				
16814 ORCHARD RIDGE AVENUE	N/A	N N	Uni	nknown	1951	Age of Home / Statistical Model	U	U	L	L	N	4/30/2024	N				
16814 CRANE AVENUE	N/A	N N		nknown		Age of Home / Statistical Model	U	U	L	L	N	4/30/2024	N				
16860 TRAPET AVENUE	N/A	N N		nknown		Age of Home / Statistical Model	U	U	L	L	N	4/30/2024	N				
16853 CRANE AVENUE 16861 HEAD AVENUE	N/A	N N		nknown		Age of Home / Statistical Model Age of Home / Statistical Model	U	U	L	L	N	4/30/2024 4/30/2024	N				
16810 BULGER AVENUE	N/A	N N		nknown		Age of Home / Statistical Model	U	II	1	I	N	4/30/2024	N				
16861 CRANE AVENUE	N/A	N N		nknown		Age of Home / Statistical Model	U	U	L	L	N	4/30/2024	N				
2106 WEST 170TH STREET	N/A	N N	Uni	nknown	1971	Age of Home / Statistical Model	U	UNL	L	L	N	4/30/2024	N				
16930 HEAD AVENUE	N/A	N N	Uni	nknown	1947	Age of Home / Statistical Model	U	U	L	L	N	4/30/2024	N				
16931 ANTHONY AVENUE	N/A	N N	Uni	nknown	1928	Age of Home / Statistical Model	U	U	L	L	N	4/30/2024	N				
2316 WEST 170TH STREET	N/A	N N		nknown		Age of Home / Statistical Model	U	U	L	L	N	4/30/2024	N				
16905 CRANE AVENUE	N/A	N N		nknown		Age of Home / Statistical Model	U	U	L	L .	N	4/30/2024	N				
16918 SHEA AVENUE 16935 HEAD AVENUE	N/A N/A	N N		nknown		Age of Home / Statistical Model Age of Home / Statistical Model	11	U	L	L .	N	4/30/2024 4/30/2024	N				
16954 CRANE AVENUE	N/A	N N		nknown		Age of Home / Statistical Model	U	IJ	L	L	N	4/30/2024	N				
2312 WEST 170TH STREET	N/A	N N		nknown		Age of Home / Statistical Model	U	U	L	L	N	4/30/2024	N				
2340 WEST 170TH STREET	N/A	N N	Uni	nknown		Age of Home / Statistical Model	U	U	L	L	N	4/30/2024	N				
16738 ANTHONY AVENUE	N/A	N N		nknown		Age of Home / Statistical Model	U	U	L	L	N	4/30/2024	N				
16770 ORCHARD RIDGE AVENUE	N/A	N N		nknown		Age of Home / Statistical Model	U	U	L	L	N	4/30/2024	N				
16815 TRAPET AVENUE	N/A	N N		nknown		Age of Home / Statistical Model	U	U	L	L	N	4/30/2024	N				
16821 ANTHONY AVENUE 16847 BULGER AVENUE	N/A N/A	N N		nknown		Age of Home / Statistical Model Age of Home / Statistical Model	11	U II	L	L	N	4/30/2024 4/30/2024	N				
16780 HEAD AVENUE	N/A	N N		nknown		Age of Home / Statistical Model	U	U	L	L	N	4/30/2024	N				
16853 ORCHARD RIDGE AVENUE	N/A	N N		nknown		Age of Home / Statistical Model	U	U	L	L	N	4/30/2024	N				
16860 ANTHONY AVENUE	N/A	N N		nknown		Age of Home / Statistical Model	U	U	L	L	N	4/30/2024	N				
16764 ORCHARD RIDGE AVENUE	N/A	N N	Uni	nknown	1952	Age of Home / Statistical Model	U	U	L	L	N	4/30/2024	N				
16864 ORCHARD RIDGE AVENUE	N/A	N N		nknown		Age of Home / Statistical Model	U	U	L	L	N	4/30/2024	N				
16785 WESTERN AVENUE	N/A	N N		nknown		Age of Home / Statistical Model	U	UNL	L	L	N 	4/30/2024	N				
16809 TRAPET AVENUE	N/A N/A	N N		nknown		Age of Home / Statistical Model	U	U	L		N	4/30/2024	N				
16840 TRAPET AVENUE 16847 HEAD AVENUE	N/A N/A	N N		nknown		Age of Home / Statistical Model Age of Home / Statistical Model	U U	U U	L	I	N	4/30/2024 4/30/2024	N				
16825 TRAPET AVENUE	N/A	N N		nknown		Age of Home / Statistical Model	U	U	L	L	N	4/30/2024	N				
16826 DIXIE HIGHWAY	N/A	N N		nknown		Age of Home / Statistical Model	U	U	L	L	N	4/30/2024	N				
16880 ORCHARD RIDGE AVENUE	N/A	N N	Uni	nknown	1954	Age of Home / Statistical Model	U	U	L	L	N	4/30/2024	N			-	
16779 BULGER AVENUE	N/A	N N	Uni	nknown		Age of Home / Statistical Model	U	U	L	L	N	4/30/2024	N				
16874 HEAD AVENUE	N/A	N N		nknown		Age of Home / Statistical Model	U	U	L	L	N	4/30/2024	N				
16818 DIXIE HIGHWAY	N/A	N N	Un	nknown	1957	Age of Home / Statistical Model	U	U	L	L	N	4/30/2024	N				

Lead and Copper Is this a high-								Was Galvanized						
Service Address Sample site	risk	Year PWS-Owned Year Customer Service Line was Side Service Line	Source of Information Used for Service Line Identification	Gooseneck/ Pigtail	PWS-Owned Service Line Material	Customer Side Service Line	Classification for Entire Serivice	Service Line Material		Was a Lead Service Line Previously Replaced at	Date Lead Service Line Replaced	Material of Service Line Replacement	Has the customer refused access to the	Date of customer waiver or IDPH notification, if customer refused access
number.	ea? Identified Since Last Submitted Inventory	Installed was Installed	identification	rigiaii	Line Waterial	Material	Line	Lead?	Service Line	this Location?	Replaceu	Replacement	property?	to property
16785 HEAD AVENUE N/A N	N	Unknown 1949	Age of Home / Statistical Model	U	U		L	N 4	4/30/2024	N				
16855 WESTERN AVENUE N/A N	N	Unknown 1950	Age of Home / Statistical Model	U	U	L	L	N 4	4/30/2024	N				
16880 CRANE AVENUE N/A N	N	Unknown 1973	Age of Home / Statistical Model	U	UNL	L	L	N 4	4/30/2024	N				
16847 CRANE AVENUE N/A N	N	Unknown 1954	Age of Home / Statistical Model	U	U	_	L	N 4	4/30/2024	N				
16938 CRANE AVENUE N/A N	N		Age of Home / Statistical Model	U	U	L	L	N 4	4/30/2024	N				
16820 SHEA AVENUE N/A N	N		Age of Home / Statistical Model	U	U 	<u>.</u>	L	N 4	4/30/2024	N				
16888 SHEA AVENUE N/A N	N N		Age of Home / Statistical Model			_	L	N 4	4/30/2024	N N				
16863 WESTERN AVENUE N/A N 17065 WESTERN AVENUE N/A N	N N		Age of Home / Statistical Model Age of Home / Statistical Model	11	U U	_	L	N 4	4/30/2024 4/30/2024	N N				
16742 SHEA AVENUE N/A N	N		Age of Home / Statistical Model	U	IJ		L.	N 4	4/30/2024	N .				
2225 WEST 167TH STREET N/A N	N		Age of Home / Statistical Model	U	UNL	L	L	N 4	4/30/2024	N				
2033 WEST 167TH STREET N/A N	N	Unknown 1955	Age of Home / Statistical Model	U	U	L	L	N 4	4/30/2024	N				
16711 WESTERN AVENUE N/A N	N	Unknown 1951	Age of Home / Statistical Model	U	U	L	L	N 4	4/30/2024	N				
16726 CRANE AVENUE N/A N	N	Unknown 1951	Age of Home / Statistical Model	U	U	_	L	N 4	4/30/2024	N				
16750 SHEA AVENUE N/A N	N	Unknown 1953	Age of Home / Statistical Model	U	U	L	L	N 4	4/30/2024	N				
16770 TRAPET AVENUE N/A N	N		Age of Home / Statistical Model	U	U	L	L	N 4	4/30/2024	N				
16780 ANTHONY AVENUE N/A N	N		Age of Home / Statistical Model	U	U	L	L	N 4	4/30/2024	N				
2201 WEST 167TH STREET N/A N	N		Age of Home / Statistical Model	U	U 	L	L	N 4	4/30/2024	N				
16764 CRANE AVENUE N/A N	N		Age of Home / Statistical Model Age of Home / Statistical Model	U	U		L	N 4	4/30/2024	N N				_
16768 BULGER AVENUE N/A N 16722 BULGER AVENUE N/A N	N N		Age of Home / Statistical Model Age of Home / Statistical Model	U	U	_	L	N 4	4/30/2024 4/30/2024	N N				
16725 BULGER AVENUE N/A N	N N		Age of Home / Statistical Model	U	11		ı	N 4	4/30/2024	N N				
16727 BULGER AVENUE N/A N	N		Age of Home / Statistical Model	U	IJ	_	L		4/30/2024	N .				
2029 WEST 167TH STREET N/A N	N		Age of Home / Statistical Model	U	U	L	L	N 4	4/30/2024	N				
16745 SHEA AVENUE N/A N	N		Age of Home / Statistical Model	U	U	L	L	N 4	4/30/2024	N				
16745 CRANE AVENUE N/A N	N	Unknown 1951	Age of Home / Statistical Model	U	U	L	L	N 4	4/30/2024	N				
16777 HEAD AVENUE N/A N	N	Unknown 1948	Age of Home / Statistical Model	U	U	L	L	N 4	4/30/2024	N				
16770 HEAD AVENUE N/A N	N	Unknown 1947	Age of Home / Statistical Model	U	U	L	L	N 4	4/30/2024	N				
16759 ORCHARD RIDGE AVENUE N/A N	N		Age of Home / Statistical Model	U	U	L	L	N 4	4/30/2024	N				
16764 BULGER AVENUE N/A N	N		Age of Home / Statistical Model	U	U	L	L	N 4	4/30/2024	N				
16784 HEAD AVENUE N/A N	N		Age of Home / Statistical Model	U	U	L	L	N 4	4/30/2024	N				
16784 CRANE AVENUE N/A N	N 		Age of Home / Statistical Model	U 	U 	_	L	N 4	4/30/2024	N 				
16726 BULGER AVENUE N/A N 16758 SHEA AVENUE N/A N	N N		Age of Home / Statistical Model Age of Home / Statistical Model	U	U	_	L	N 4	4/30/2024 4/30/2024	N N				
16758 ORCHARD RIDGE AVENUE N/A N	N		Age of Home / Statistical Model	11	11	_	1	N -	4/30/2024	N N				
16744 SHEA AVENUE N/A N	N		Age of Home / Statistical Model	U	IJ		L	N 4	4/30/2024	N				
16764 TRAPET AVENUE N/A N	N		Age of Home / Statistical Model	U	U	L	L	N 4	4/30/2024	N				
16784 BULGER AVENUE N/A N	N	Unknown 1954	Age of Home / Statistical Model	U	U	L	L	N 4	4/30/2024	N				
16745 TRAPET AVENUE N/A N	N	Unknown 1982	Age of Home / Statistical Model	U	UNL	L	L	N 4	4/30/2024	N				
16775 WESTERN AVENUE N/A N	N	Unknown 1950	Age of Home / Statistical Model	U	U	L	L	N 4	4/30/2024	N				
16780 BULGER AVENUE N/A N	N	Unknown 1953	Age of Home / Statistical Model	U	U	L	L	N 4	4/30/2024	N				
16804 TRAPET AVENUE N/A N	N		Age of Home / Statistical Model	U	U	L	L	N 4	4/30/2024	N				
16802 ORCHARD RIDGE AVENUE N/A N	N		Age of Home / Statistical Model	U	U	L	L	N 4	4/30/2024	N				
16808 ANTHONY AVENUE N/A N	N		Age of Home / Statistical Model	U	U		L		4/30/2024	N				
16783 ANTHONY AVENUE N/A N 16729 ANTHONY AVENUE N/A N	N		Age of Home / Statistical Model Age of Home / Statistical Model	U	U		L		4/30/2024 4/30/2024	N N				
16729 ANTHONY AVENUE N/A N 16730 ANTHONY AVENUE N/A N	N		Age of Home / Statistical Model Age of Home / Statistical Model	II	U	-	ı	N A	4/30/2024 4/30/2024	N				
16751 SHEA AVENUE N/A N	N		Age of Home / Statistical Model	U	U		L	N A	4/30/2024	N				
16751 TRAPET AVENUE N/A N	N		Age of Home / Statistical Model	U	U		L	N	4/30/2024	N				
16785 CRANE AVENUE N/A N	N		Age of Home / Statistical Model	U	U	L _	L	N 4	4/30/2024	N				
16803 BULGER AVENUE N/A N	N		Age of Home / Statistical Model	U	U	L.	L		4/30/2024	N				
16719 LINCOLN STREET N/A N	N	Unknown 1903	Age of Home / Statistical Model	U	U		L	N 4	4/30/2024	N			_	
16788 WOOD STREET N/A N	N		Age of Home / Statistical Model	U	U	L	L		4/30/2024	N				
16864 HEAD AVENUE N/A N	N		Age of Home / Statistical Model	U	U	L	L	N 4	4/30/2024	N				
16815 HEAD AVENUE N/A N	N		Age of Home / Statistical Model	U	U	L	L	N 4	4/30/2024	N				
16815 ANTHONY AVENUE N/A N	N		Age of Home / Statistical Model	U	U 	L	L		4/30/2024	N				
16830 CRANE AVENUE N/A N	N		Age of Home / Statistical Model	U	U		L	N 4	4/30/2024	N N				
17041 WESTERN AVENUE N/A N 17049 WESTERN AVENUE N/A N	N N		Age of Home / Statistical Model Age of Home / Statistical Model	U II	U	L .	L	N A	4/30/2024 4/30/2024	N N				
17049 WESTERN AVENUE N/A N 17059 WESTERN AVENUE N/A N	N		Age of Home / Statistical Model	IJ	U		L	N .	4/30/2024 4/30/2024	N				
17015 WESTERN AVENUE N/A N	N		Age of Home / Statistical Model	U	UNL		L	N	4/30/2024	N				
17031 WESTERN AVENUE N/A N	N		Age of Home / Statistical Model	U	U	L	L	N	4/30/2024	N				
16874 ORCHARD RIDGE AVENUE N/A N	N		Age of Home / Statistical Model	U	U	L	L		4/30/2024	N				

	Lead and Copper				Year Customer	Source of Information Used for Service Line	Gooseneck/	PWS-Owned Service	Customer Side	Classification for	Was Galvanized Service Line Material		Was a Lead Service Line	Date Lead Service Line	Material of Service Line	Has the customer	Date of customer waiver or IDPH notification, if
Service Address	Sample site number.	Facility or Area?	Identified Since Last Submitted Inventory	Service Line was S Installed	Side Service Line was Installed	Identification	Pigtail	Line Material	Service Line Material	Entire Serivice Line	ever downstream of	Notified of Lead Service Line	Previously Replaced at this Location?	Replaced	Replacement	refused access to the property?	customer refused access
	number.			mstaneu	was mstaneu				Iviaterial	Line	Lead?	Service Line	20000000			ргорелту.	to property
16872 ANTHONY AVENUE	N/A	N	N	Unknown	1962	Age of Home / Statistical Model	U	UNL	L	L	N	4/30/2024	N				
16801 WESTERN AVENUE	N/A	N N	N	Unknown	1950	Age of Home / Statistical Model	U	U	L	L	N .	4/30/2024	N				
16808 BULGER AVENUE	N/A	N N	N	Unknown		Age of Home / Statistical Model	U	U	L	L	N .	4/30/2024	N				
16884 ORCHARD RIDGE AVENUE	N/A	N N	N	Unknown		Age of Home / Statistical Model	U	U	L	L	N	4/30/2024	N				
16733 TRAPET AVENUE	N/A	N N	N .	Unknown		Age of Home / Statistical Model	U	<u>U</u>	L		N .	4/30/2024	N N				
16733 CRANE AVENUE 16826 HEAD AVENUE	N/A N/A	N N	N N	Unknown Unknown		Age of Home / Statistical Model Age of Home / Statistical Model	U II	11		L	N A	4/30/2024 4/30/2024	N N				
16733 HEAD AVENUE	N/A	N N	N	Unknown		Age of Home / Statistical Model	U	U	L	L	N 4	4/30/2024	N				
16736 HEAD AVENUE	N/A	N	N	Unknown		Age of Home / Statistical Model	U	U	L	L	N	4/30/2024	N				
2221 WEST 167TH STREET	N/A	N N	N	Unknown	1949	Age of Home / Statistical Model	U	U	L	L	N	4/30/2024	N				
16724 TRAPET AVENUE	N/A	N N	N	Unknown		Age of Home / Statistical Model	U	U	L	L	N 4	4/30/2024	N				
16751 CRANE AVENUE	N/A	N N	N	Unknown		Age of Home / Statistical Model	U	U 	L	L	N	4/30/2024	N				
16764 HEAD AVENUE	N/A N/A	N N	N	Unknown		Age of Home / Statistical Model Age of Home / Statistical Model	U	U	L	L	N .	4/30/2024 4/30/2024	N				
16780 TRAPET AVENUE 16802 BULGER AVENUE	N/A N/A	N N	N N	Unknown Unknown		Age of Home / Statistical Model Age of Home / Statistical Model	U II	11		L	N A	4/30/2024	N N				
16808 CRANE AVENUE	N/A	N N	N	Unknown		Age of Home / Statistical Model	U	U	L	L	N 4	4/30/2024	N				
16802 SHEA AVENUE	N/A	N	N	Unknown	1948	Age of Home / Statistical Model	U	U	L	L	N	4/30/2024	N				
16886 ANTHONY AVENUE	N/A	N N	N	Unknown	1975	Age of Home / Statistical Model	U	UNL	L	L	N	4/30/2024	N				
16962 ANNETTA AVENUE	N/A	N N	N	Unknown		Age of Home / Statistical Model	U	U	L	L		4/30/2024	N				
16777 TRAPET AVENUE	N/A	N N	N	Unknown		Age of Home / Statistical Model	U	U	L	L		4/30/2024	N				
1840 WEST 170TH STREET 1813 WEST 170TH STREET	N/A	N N	N	Unknown		Age of Home / Statistical Model	U 	UNL	L		N	4/30/2024	N				
16880 WESTERN AVENUE	N/A N/A	N N	N N	Unknown		Age of Home / Statistical Model Age of Home / Statistical Model	U II	11		L	N A	4/30/2024 4/30/2024	N N				
16949 MURPHY AVENUE	N/A	N N	N	Unknown		Age of Home / Statistical Model	U	UNL	L	L	N	4/30/2024	N				
17041 ANNETTA AVENUE	N/A	N N	N	Unknown		Age of Home / Statistical Model	U	UNL	L	L	N	4/30/2024	N				
16935 MURPHY AVENUE	N/A	N	N	Unknown	1961	Age of Home / Statistical Model	U	UNL	L	L	N .	4/30/2024	N				
16919 PAGE AVENUE	N/A	N	N	Unknown	1924	Age of Home / Statistical Model	U	U	L	L	N	4/30/2024	N				
17080 DIXIE HIGHWAY	N/A	N N	N	Unknown		Age of Home / Statistical Model	U	UNL	L	L	N .	4/30/2024	N				
17000 ANNETTA STREET	N/A	N N	N	Unknown		Age of Home / Statistical Model	U	UNL	L	L	N	4/30/2024	N				
16942 WOOD STREET	N/A	N N	N	Unknown		Age of Home / Statistical Model	U 	U 	L		N	4/30/2024	N 				
2025 WEST 170TH STREET 16856 WESTERN AVENUE	N/A N/A	N N	N N	Unknown Unknown		Age of Home / Statistical Model Age of Home / Statistical Model	U	U	L	L .	N A	4/30/2024 4/30/2024	N N				
2405 SUNSET ROAD	N/A	N N	N	Unknown		Age of Home / Statistical Model	U	IJ	L	L	N	4/30/2024	N				
2412 SUNSET ROAD	N/A	N N	N	Unknown		Age of Home / Statistical Model	U	U	L	L	N 4	4/30/2024	N				
16900 WESTERN AVENUE	N/A	Y	N	Unknown U	Inknown	<null> / Statistical Model</null>	U	U	L	L	N	4/30/2024	N				
16943 WESTERN AVENUE	N/A	N N	N	Unknown	1951	Age of Home / Statistical Model	U	U	L	L	N .	4/30/2024	N				
16765 BULGER AVENUE	N/A	N N	N	Unknown		Age of Home / Statistical Model	U	U	L	L	N .	4/30/2024	N				
17043 ANTHONY AVENUE	N/A	N N	N	Unknown		Age of Home / Statistical Model	U	U 	L	L	N	4/30/2024	N				
17015 ANNETTA AVENUE 16970 PAGE AVENUE	N/A	N N	N	Unknown		Age of Home / Statistical Model Age of Home / Statistical Model	U	U	L	L	N .	4/30/2024 4/30/2024	N				
2225 WEST 170TH STREET	N/A N/A	N N	N	Unknown		Age of Home / Statistical Model	11	11	L	ı	N A	4/30/2024	N				
16915 HEAD AVENUE	N/A	N N	N	Unknown		Age of Home / Statistical Model	U	U	L	L	N	4/30/2024	N				
17030 ORCHARD RIDGE AVENUE	N/A	N N	N	Unknown		Age of Home / Statistical Model	U	UNL	L	L		4/30/2024	N				
2101 WEST 167TH STREET	N/A	N N	N	Unknown	1948	Age of Home / Statistical Model	U	U	L	L	N	4/30/2024	N				-
16725 HEAD AVENUE	N/A	N N	N	Unknown		Age of Home / Statistical Model	U	U	L	L	N	4/30/2024	N				
16744 ANTHONY AVENUE	N/A	N N	N	Unknown		Age of Home / Statistical Model	U	U	L	L	N	4/30/2024	N				
16769 BULGER AVENUE	N/A	N N	N	Unknown		Age of Home / Statistical Model	U	U	L	L		4/30/2024	N				
16751 ORCHARD RIDGE AVENUE 16759 WESTERN AVENUE	N/A N/A	N N	N .	Unknown Unknown		Age of Home / Statistical Model Age of Home / Statistical Model	II .	U II	L	L	N A	4/30/2024 4/30/2024	N N				
16703 WESTERN AVENUE	N/A N/A	N	N	Unknown		Age of Home / Statistical Model	U	U	L	L	N	4/30/2024	N				
16745 ANTHONY AVENUE	N/A	N N	N	Unknown		Age of Home / Statistical Model	U	UNL	L	L		4/30/2024	N				
16727 HEAD AVENUE	N/A	N	N	Unknown		Age of Home / Statistical Model	U	U	L	L	N	4/30/2024	N				
16963 BULGER AVENUE	N/A	N N	N	Unknown	2004	Age of Home / Statistical Model	U	UNL	L	L	N	4/30/2024	N				
16784 TRAPET AVENUE	N/A	N N	N	Unknown		Age of Home / Statistical Model	U	U	L	L	N 4	4/30/2024	N				
16969 ANTHONY AVENUE	N/A	N N	N	Unknown		Age of Home / Statistical Model	U	U 	L	L	N	4/30/2024	N				
16784 ANTHONY AVENUE	N/A N/A	N N	N	Unknown		Age of Home / Statistical Model Age of Home / Statistical Model	U	U	L	L		4/30/2024	N				
16776 ARTESIAN AVENUE 16783 ARTESIAN AVENUE	N/A N/A	N N	N	Unknown Unknown		Age of Home / Statistical Model Age of Home / Statistical Model	II	U	L	I	N	4/30/2024 4/30/2024	N				
16833 ARTESIAN AVENUE	N/A	N N	N	Unknown		Age of Home / Statistical Model	U	U	L .	L	N	4/30/2024	N				
16832 WESTERN AVENUE	N/A	N N	N	Unknown		Age of Home / Statistical Model	U	U	L	L	N .	4/30/2024	N				
16784 WESTERN AVENUE	N/A	N	N	Unknown		Age of Home / Statistical Model	U	U	L	L	N .	4/30/2024	N				
16759 ARTESIAN AVENUE	N/A	N N	N	Unknown		Age of Home / Statistical Model	U	U	L	L		4/30/2024	N				
16760 WESTERN AVENUE	N/A	N N	N	Unknown	1955	Age of Home / Statistical Model	U	U	L	L	N	4/30/2024	N				

	Lead and Copper	Is this a high-risk	Service Line Newly	Year PWS-Owned	Year Customer	Course of Information Head for Coming Line	Consonack	DIA/C Ourned Comice	Customer Side	Classification for	Was Galvanized	Date Customer	Was a Lead Service Line	Date Lead Service Line	Adamaial of Comica Line	Has the customer	Date of customer waiver
Service Address	Sample site	Facility or Area?	Identified Since Last Submitted Inventory	Service Line was Installed	Side Service Line was Installed	Source of Information Used for Service Line Identification	Gooseneck/ Pigtail	PWS-Owned Service Line Material	Service Line Material	Entire Serivice Line	Service Line Material ever downstream of	Notified of Lead Service Line	Previously Replaced at this Location?	Replaced	Replacement	refused access to the property?	or IDPH notification, if customer refused access
	number.		Judinitica intentory	installed	was ilistalleu				iviateriai	Line	Lead?	Service Line	tilis Location:			property:	to property
16760 ARTESIAN AVENUE	N/A	N	N	Unknown	1955	Age of Home / Statistical Model	U	U	L	L	N	4/30/2024	N				
16752 ARTESIAN AVENUE	N/A	N	N	Unknown	1955	Age of Home / Statistical Model	U	U	L	L	N	4/30/2024	N				
16776 WESTERN AVENUE	N/A	N	N	Unknown	Unknown	<null> / Statistical Model</null>	U	U	L	L	N	4/30/2024	N				
16768 ARTESIAN AVENUE	N/A	N	N	Unknown		Age of Home / Statistical Model	U	U	L	L	N	4/30/2024	N				
16848 WESTERN AVENUE	N/A	N	N	Unknown		Age of Home / Statistical Model	U	U	L	L	N	4/30/2024	N				
16855 ARTESIAN AVENUE	N/A	N	N N	Unknown		Age of Home / Statistical Model Age of Home / Statistical Model	U	U	L	<u>L</u>	N	4/30/2024 4/30/2024	N				
16955 MURPHY AVENUE 2406 SUNSET ROAD	N/A N/A	N	N	Unknown		Age of Home / Statistical Model		11	ı	l .	N	4/30/2024	N				
2410 SUNSET ROAD	N/A	N	N	Unknown		Age of Home / Statistical Model	U	U	L	<u>-</u> L	N	4/30/2024	N				
2426 WEST 170TH STREET	N/A	N	N	Unknown		Age of Home / Statistical Model	U	U	L	L	N	4/30/2024	N				
16933 DIXIE HIGHWAY	N/A	Υ	N	Unknown	Unknown	<null> / Statistical Model</null>	U	U	L	L	N	4/30/2024	N				
16858 PARK AVENUE	N/A	N	N	Unknown	1968	Age of Home / Statistical Model	U	UNL	L	L	N	4/30/2024	N				
1837 WEST 170TH STREET	N/A	N	N	Unknown		Age of Home / Statistical Model	U	U	L	L	N	4/30/2024	N				
1833 WEST 170TH STREET	N/A	N	N	Unknown		Age of Home / Statistical Model	U	U	L	L	N	4/30/2024	N				
16842 PARK AVENUE	N/A	N	N	Unknown	Unknown	<null> / Statistical Model</null>	U	U	L	L	N	4/30/2024	N				
16800 ARTESIAN AVENUE 2414 CIRCLE DRIVE	N/A N/A	N	N	Unknown		Age of Home / Statistical Model Age of Home / Statistical Model	U II	U	L	L	N	4/30/2024 4/30/2024	N N				
16809 ARTESIAN AVENUE	N/A	N	N	Unknown		Age of Home / Statistical Model Age of Home / Statistical Model	U	U	L	L	N	4/30/2024	N				
2415 SUNSET ROAD	N/A	N	N	Unknown		Age of Home / Statistical Model	U	U	L	<u> </u>	N	4/30/2024	N				
2409 SUNSET ROAD	N/A	N	N	Unknown		Age of Home / Statistical Model	U	U	L	L	N	4/30/2024	N				
2413 SUNSET ROAD	N/A	N	N	Unknown	1955	Age of Home / Statistical Model	U	U	L	L	N	4/30/2024	N				
16901 ANNETTA AVENUE	N/A	Υ	N	Unknown	Unknown	<null> / Statistical Model</null>	U	U	L	L	N	4/30/2024	N				
16911 MURPHY AVENUE	N/A	N	N	Unknown	1962	Age of Home / Statistical Model	U	UNL	L	L	N	4/30/2024	N				
2432 WEST 170TH STREET	N/A	N	N	Unknown		Age of Home / Statistical Model	U	U	L	L	N	4/30/2024	N				
16801 ARTESIAN AVENUE	N/A	N 	N 	Unknown		Age of Home / Statistical Model	<u>U</u>	U 	L	<u>L</u>	N	4/30/2024	N				
2407 SUNSET ROAD 16919 MURPHY AVENUE	N/A N/A	N	N	Unknown		Age of Home / Statistical Model Age of Home / Statistical Model	U	UNL	L	L	N	4/30/2024 4/30/2024	N				
16919 MORPHY AVENUE	N/A	N	N	Unknown		Age of Home / Statistical Model		II	ı	L L	N	4/30/2024	N				
16824 WESTERN AVENUE	N/A	N	N	Unknown		Age of Home / Statistical Model	U	U	L	L	N	4/30/2024	N				
16918 ANNETTA AVENUE	N/A	N	N	Unknown	1956	Age of Home / Statistical Model	U	U	L	L	N	4/30/2024	N				
16910 ANNETTA AVENUE	N/A	N	N	Unknown	1956	Age of Home / Statistical Model	U	U	L	L	N	4/30/2024	N				
16791 ARTESIAN AVENUE	N/A	N	N	Unknown	1955	Age of Home / Statistical Model	U	U	L	L	N	4/30/2024	N				
16802 WESTERN AVENUE	N/A	N	N	Unknown		Age of Home / Statistical Model	U	U	L	L	N	4/30/2024	N				
16817 ARTESIAN AVENUE	N/A	N	N	Unknown		Age of Home / Statistical Model	U	U	L	L	N	4/30/2024	N				
16775 ARTESIAN AVENUE	N/A	N	N	Unknown		Age of Home / Statistical Model Age of Home / Statistical Model	<u>U</u>	U 	L	L	N	4/30/2024 4/30/2024	N				
2415 CIRCLE DRIVE 16768 WESTERN AVENUE	N/A N/A	N	N N	Unknown Unknown		Age of Home / Statistical Model Age of Home / Statistical Model	II	U U	L I	<u> </u>	N	4/30/2024	N				
16784 ARTESIAN AVENUE	N/A	N	N	Unknown		Age of Home / Statistical Model	U	U	L	L	N	4/30/2024	N				
2413 CIRCLE DRIVE	N/A	N	N	Unknown		Age of Home / Statistical Model	U	U	L	 L	N	4/30/2024	N				
16840 WESTERN AVENUE	N/A	N	N	Unknown	1954	Age of Home / Statistical Model	U	U	L	L	N	4/30/2024	N				
16902 ANNETTA AVENUE	N/A	N	N	Unknown	1956	Age of Home / Statistical Model	U	U	L	L	N	4/30/2024	N				
16927 MURPHY AVENUE	N/A	N	N	Unknown	1962	Age of Home / Statistical Model	U	UNL	L	L	N	4/30/2024	N				
16875 WOOD STREET	N/A	N	N	Unknown		Age of Home / Statistical Model	U	U	L	L	N	4/30/2024	N				
16890 PARK AVENUE	N/A	N	N	Unknown		Age of Home / Statistical Model	U	U	L	L	N	4/30/2024	N				
16841 ARTESIAN AVENUE 17001 WOOD STREET	N/A N/A	N	N	Unknown		Age of Home / Statistical Model Age of Home / Statistical Model	U II	U II	L	L	N N	4/30/2024 4/30/2024	N				
16823 LINCOLN STREET	N/A	N	N	Unknown		Age of Home / Statistical Model Age of Home / Statistical Model	U	U	L	L	N	4/30/2024	N				
17042 DIXIE HIGHWAY	N/A	N	N	Unknown		Age of Home / Statistical Model	U	UNL	L	L	N	4/30/2024	N				
17034 DIXIE HIGHWAY	N/A	N	N	Unknown		Age of Home / Statistical Model	U	UNL	L	L	N	4/30/2024	N				
1838 WEST 170TH STREET	N/A	N	N	Unknown	1969	Age of Home / Statistical Model	U	UNL	L	L	N	4/30/2024	N				
1815 WEST 170TH STREET	N/A	N	N	Unknown		Age of Home / Statistical Model	U	U	L	L	N	4/30/2024	N				
17000 DIXIE HIGHWAY	N/A	N	N	Unknown		Age of Home / Statistical Model	U	UNL	L	L	N	4/30/2024	N				
16734 DIXIE HIGHWAY	N/A	N	N	Unknown		Age of Home / Statistical Model	U	U	L	L	N	4/30/2024	N				
16832 WOOD STREET 16950 ORCHARD RIDGE AVENUE	N/A N/A	N	N	Unknown Unknown		Age of Home / Statistical Model Age of Home / Statistical Model	II	U U	L	L .		4/30/2024 4/30/2024	N				
17065 SHEA AVENUE	N/A	N	N	Unknown		Age of Home / Statistical Model Age of Home / Statistical Model	U	U	L	L	N	4/30/2024	N				
2040 WEST 170TH STREET	N/A	N	N	Unknown		Age of Home / Statistical Model	U	UNL	L	L	N	4/30/2024	N				
16779 TRAPET AVENUE	N/A	N	N	Unknown	Unknown	<null> / Statistical Model</null>	U	U	L	L	N	4/30/2024	N				
16733 WOOD STREET	N/A	N	N	Unknown	1958	Age of Home / Statistical Model	U	U	L	L	N	4/30/2024	N				
16801 DIXIE HIGHWAY	N/A	Υ	N	Unknown	Unknown	<null> / Statistical Model</null>	U	U	L	L	N	4/30/2024	N				
16935 PAGE AVENUE	N/A	N	N	Unknown		Age of Home / Statistical Model	U	U	L	L	N	4/30/2024	N				
17055 WOOD STREET	N/A	N	N	Unknown		Age of Home / Statistical Model	U	U	L	L	N	4/30/2024	N				
17031 WOOD STREET	N/A	N	N	Unknown	1935	Age of Home / Statistical Model	U	U	L	L	N	4/30/2024	N				

	Lead and Copper	Is this a high-risk	Service Line Newly	Year PWS-Owned	Year Customer	Source of Information Used for Service Line	Gooseneck/	PWS-Owned Service	Customer Side	Classification for	Was Galvanized Service Line Material	Date Customer	Was a Lead Service Line	Data Load Sarvice Line	Matarial of Sarvica Lina	Has the customer	Date of customer waiver
Service Address	Sample site number.	Facility or Area?	dentified Since Last	Service Line was Installed	Side Service Line was Installed	Identification	Pigtail	Line Material	Service Line Material	Entire Serivice Line	ever downstream of	Notified of Lead Service Line	Previously Replaced at this Location?	Replaced	Material of Service Line Replacement	refused access to the property?	or IDPH notification, if customer refused access
	number.	ľ		installed	was ilistalled				Material	Line	Lead?	Service Line	tilis Location:			property:	to property
17038 DIXIE HIGHWAY	N/A	N N	ı	Unknown	1990	Age of Home / Statistical Model	U	UNL	L	L	N	4/30/2024	N				
16939 PAGE AVENUE	N/A	N N	I	Unknown		Age of Home / Statistical Model	U	U	L	L	N	4/30/2024	N				
1827 WEST 170TH STREET	N/A	N N	ı	Unknown	1946	Age of Home / Statistical Model	U	U	L	L	N	4/30/2024	N				
1819 WEST 170TH STREET	N/A	N N	<u> </u>	Unknown		Age of Home / Statistical Model	U	U	L	L	N	4/30/2024	N				
17034 PAGE AVENUE	N/A	N N		Unknown		Age of Home / Statistical Model	U	U 	L		N	4/30/2024	N				
1816 WEST 170TH STREET 16700 DIXIE HIGHWAY	N/A N/A	N N		Unknown Unknown		Age of Home / Statistical Model Age of Home / Statistical Model	11	LINI	L	L	N N	4/30/2024 4/30/2024	N				
17020 DIXIE HIGHWAY	N/A	N N	·	Unknown		Age of Home / Statistical Model	U	UNL	L	L	N	4/30/2024	N				
17016 DIXIE HIGHWAY	N/A	N N	I	Unknown		Age of Home / Statistical Model	U	UNL	L	L	N	4/30/2024	N				
1906 WEST 170TH STREET	N/A	N N	I	Unknown	1914	Age of Home / Statistical Model	U	U	L	L	N	4/30/2024	N				
17042 LINCOLN STREET	N/A	N N	l	Unknown	1923	Age of Home / Statistical Model	U	U	L	L	N	4/30/2024	N				
17087 HEAD AVENUE	N/A	N N	l	Unknown		Age of Home / Statistical Model	U	UNL	L	L	N	4/30/2024	N				
17030 DIXIE HIGHWAY 16777 DIXIE HIGHWAY	N/A N/A	N N	1	Unknown Unknown	Unknown	Age of Home / Statistical Model <null> / Statistical Model</null>	U	UNL	L	L	N	4/30/2024 4/30/2024	N				
1817 WEST 170TH STREET	N/A	N N	1	Unknown		Age of Home / Statistical Model	П	II	L	ı	N	4/30/2024	N				
2345 WEST 170TH STREET	N/A	N N	ı	Unknown		Age of Home / Statistical Model	U	UNL	L	L	N	4/30/2024	N				
16970 ANNETTA AVENUE	N/A	N N	I	Unknown	1955	Age of Home / Statistical Model	U	U	L	L	N	4/30/2024	N				
17084 CRANE AVENUE	N/A	N N	ı	Unknown	1920	Age of Home / Statistical Model	U	U	L	L	N	4/30/2024	N				
16962 ANTHONY AVENUE	N/A	N N	I	Unknown		Age of Home / Statistical Model	U	U	L	L	N	4/30/2024	N				
16842 ANTHONY AVENUE	N/A	N N		Unknown		Age of Home / Statistical Model	U	U	L	L	N	4/30/2024	N				
16889 BULGER AVENUE	N/A N/A	N N		Unknown		Age of Home / Statistical Model Age of Home / Statistical Model	U	UNL	L	L	N	4/30/2024 4/30/2024	N				
16923 BULGER AVENUE 2020 WEST 170TH STREET	N/A N/A	N N	1	Unknown		Age of Home / Statistical Model Age of Home / Statistical Model	U	U	<u> </u>	L	N N	4/30/2024	N				
16922 SHEA AVENUE	N/A	N N		Unknown		Age of Home / Statistical Model	U	U	L	L	N	4/30/2024	N				
16948 SHEA AVENUE	N/A	N N	I	Unknown		Age of Home / Statistical Model	U	U	L	L	N	4/30/2024	N				
16935 BULGER AVENUE	N/A	N N	I	Unknown	1918	Age of Home / Statistical Model	U	U	L	L	N	4/30/2024	N				
16951 SHEA AVENUE	N/A	N N	ı	Unknown	1950	Age of Home / Statistical Model	U	U	L	L	N	4/30/2024	N				
16973 WESTERN AVENUE	N/A	N N	1	Unknown		Age of Home / Statistical Model	U	U	L	L	N	4/30/2024	N				
16947 ANTHONY AVENUE	N/A	N N		Unknown		Age of Home / Statistical Model	U	U	L	L	N	4/30/2024	N 				
16887 WESTERN AVENUE 16833 TRAPET AVENUE	N/A N/A	N N	<u> </u>	Unknown Unknown		Age of Home / Statistical Model Age of Home / Statistical Model	U	U	L	L	N	4/30/2024 4/30/2024	N				
2121 WEST 167TH STREET	N/A	N N	1	Unknown		Age of Home / Statistical Model	II	li	L.	ı	N	4/30/2024	N				
16780 CRANE AVENUE	N/A	N N	· I	Unknown		Age of Home / Statistical Model	U	U	L	L	N	4/30/2024	N				
16800 HEAD AVENUE	N/A	N N	I	Unknown	1975	Age of Home / Statistical Model	U	UNL	L	L	N	4/30/2024	N				
16758 CRANE AVENUE	N/A	N N	ı	Unknown	1956	Age of Home / Statistical Model	U	U	L	L	N	4/30/2024	N				
16877 ORCHARD RIDGE AVENUE	N/A	N N	ı	Unknown		Age of Home / Statistical Model	U	U	L	L	N	4/30/2024	N				
16946 LINCOLN STREET	N/A	N N	l	Unknown		Age of Home / Statistical Model	U	U	L	L	N	4/30/2024	N				
16873 BULGER AVENUE	N/A	N N		Unknown		Age of Home / Statistical Model Age of Home / Statistical Model	U	U	<u>L</u>		N	4/30/2024	N				
16845 HEAD AVENUE 2129 WEST 167TH STREET	N/A N/A	N N	1	Unknown Unknown		Age of Home / Statistical Model	11	11	L	L	N	4/30/2024 4/30/2024	N				
16750 BULGER AVENUE	N/A	N N	· I	Unknown		Age of Home / Statistical Model	U	U	L	L	N	4/30/2024	N				
16834 DIXIE HIGHWAY	N/A	N N	l	Unknown		Age of Home / Statistical Model	U	U	L	L	N	4/30/2024	N				
1716 CHARLESTON LANE	N/A	N N	ı	Unknown		Age of Home / Statistical Model	U	U	L	L	N	4/30/2024	N				
16844 WOOD STREET	N/A	N N	ı	Unknown		Age of Home / Statistical Model	U	U	L	L	N	4/30/2024	N				
1701 CHARLESTON LANE	N/A	N N		Unknown		Age of Home / Statistical Model	U	U	L	L	N	4/30/2024	N				
16870 DIXIE HIGHWAY	N/A N/A	N N	1	Unknown		Age of Home / Statistical Model	U	U	L	L	N	4/30/2024	N				
16850 SHEA AVENUE 16865 BULGER AVENUE	N/A N/A	N N	ı	Unknown Unknown		Age of Home / Statistical Model Age of Home / Statistical Model	U	U	L	L	N	4/30/2024 4/30/2024	N				
16842 DIXIE HIGHWAY	N/A	N N	· I	Unknown		Age of Home / Statistical Model	U	U	L	L	N	4/30/2024	N				
16963 WINCHESTER AVENUE	N/A	N N	l	Unknown		Age of Home / Statistical Model	U	U	L	L	N	4/30/2024	N				
16764 SHEA AVENUE	N/A	N N	1	Unknown	1953	Age of Home / Statistical Model	U	U	L	L	N	4/30/2024	N				
16758 BULGER AVENUE	N/A	N N	l	Unknown		Age of Home / Statistical Model	U	U	L	L	N	4/30/2024	N				
17065 CRANE AVENUE	N/A	N N		Unknown		Age of Home / Statistical Model	U	U	L	L	N	4/30/2024	N				
16710 WOOD STREET 2021 WEST 167TH STREET	N/A N/A	N N	1	Unknown Unknown		Age of Home / Statistical Model Age of Home / Statistical Model	U II	li	L	L	IN N	4/30/2024 4/30/2024	N				
16751 HEAD AVENUE	N/A	N N	· · · · · · · · · · · · · · · · · · ·	Unknown		Age of Home / Statistical Model	U	U	L	L	N	4/30/2024	N				
1722 WEST 170TH STREET	N/A	N N	l _	Unknown		Age of Home / Statistical Model	U	UNL	L	L	N	4/30/2024	N				
16765 CRANE AVENUE	N/A	N N	l	Unknown	1952	Age of Home / Statistical Model	U	U	L	L	N	4/30/2024	N				
16802 CRANE AVENUE	N/A	N N	ı	Unknown	1950	Age of Home / Statistical Model	U	U	L	L	N	4/30/2024	N				
16860 ORCHARD RIDGE AVENUE	N/A	N N	ı	Unknown		Age of Home / Statistical Model	U	U	L	L	N	4/30/2024	N				
2217 WEST 167TH STREET	N/A	N N	I	Unknown		Age of Home / Statistical Model	U	U	L	L	N	4/30/2024	N				
2213 WEST 167TH STREET	N/A	N N		Unknown		Age of Home / Statistical Model	U	U	L	L	N	4/30/2024	N				
16820 ORCHARD RIDGE AVENUE	N/A	N N	1	Unknown	1951	Age of Home / Statistical Model	U	U	L	L	IN	4/30/2024	IN				

											W-01-1-1						
Service Address	Lead and Copper Sample site	is this a nigh-risk			ear Customer	Source of Information Used for Service Line	Gooseneck/	PWS-Owned Service	Customer Side Service Line	Classification for Entire Serivice	Was Galvanized Service Line Material		Was a Lead Service Line Previously Replaced at		Material of Service Line	Has the customer refused access to the	Date of customer waiver or IDPH notification, if
Jeivice Address	number.	Facility or Area?	Submitted Inventory	Installed	was Installed	Identification	Pigtail	Line Material	Material	Line	ever downstream of Lead?	Service Line	this Location?	Replaced	Replacement	property?	customer refused access to property
16860 CRANE AVENUE	N/A	N I	N	Unknown		Age of Home / Statistical Model	U	U 	L	L	N .	1/30/2024	N N				
16725 TRAPET AVENUE 16725 CRANE AVENUE	N/A N/A	N I	N N	Unknown		Age of Home / Statistical Model Age of Home / Statistical Model	U	U	L I	L	N A	1/30/2024 1/30/2024	N N				
16926 ANNETTA AVENUE	N/A	N N	N N	Unknown		Age of Home / Statistical Model	U	U	L	L	N	1/30/2024	N				
2025 WEST 167TH STREET	N/A	N N	N	Unknown		Age of Home / Statistical Model	U	U	L	L	N	1/30/2024	N				1
16792 ARTESIAN AVENUE	N/A	N N	N	Unknown	1955	Age of Home / Statistical Model	U	U	L	L	N .	1/30/2024	N				
2416 CIRCLE DRIVE	N/A	N N	N	Unknown	1955	Age of Home / Statistical Model	U	U	L	L	N -	1/30/2024	N				1
16792 WESTERN AVENUE	N/A	N I	N	Unknown	1955	Age of Home / Statistical Model	U	U	L	L	N .	4/30/2024	N				
16810 WESTERN AVENUE	N/A	N I	N	Unknown		Age of Home / Statistical Model	U	U	L	L	N	4/30/2024	N				1
2411 SUNSET ROAD	N/A	N I	N	Unknown		Age of Home / Statistical Model	U	U 	<u>L</u>	L	N 4	4/30/2024	N				1
16751 ARTESIAN AVENUE 16818 WESTERN AVENUE	N/A N/A	N r	N N	Unknown		Age of Home / Statistical Model Age of Home / Statistical Model	U	U	<u>L</u>	L	N A	1/30/2024 1/30/2024	N N				
2325 WEST 167TH STREET	N/A	N N	N	Unknown		Age of Home / Statistical Model	u	II.	l .	ı	N	1/30/2024	N				
16724 ANTHONY AVENUE	N/A	N I	N	Unknown		Age of Home / Statistical Model	U	U	L	L	N	1/30/2024	N				
16811 HEAD AVENUE	N/A	N N	N	Unknown	1951	Age of Home / Statistical Model	U	U	L	L	N	1/30/2024	N				1
2321 WEST 167TH STREET	N/A	N N	N	Unknown	1951	Age of Home / Statistical Model	U	U	L	L	N	1/30/2024	N				
17081 TRAPET AVENUE	N/A	N N	N	Unknown	1948	Age of Home / Statistical Model	U	υ	L	L	N .	1/30/2024	N				ļ
17055 TRAPET AVENUE	N/A	N I	N	Unknown		Age of Home / Statistical Model	U	U	L	L	N	1/30/2024	N				
2125 WEST 167TH STREET	N/A	N n	N	Unknown		Age of Home / Statistical Model	U	U	L	L	N .	1/30/2024	N				
16721 DIXIE HIGHWAY	N/A	N I	N	Unknown		Age of Home / Statistical Model	U	U 	L	L	N A	1/30/2024	N				
16831 ANTHONY AVENUE 16763 BULGER AVENUE	N/A N/A	N I	N N	Unknown		Age of Home / Statistical Model Age of Home / Statistical Model	U	U	L I	L	N A	1/30/2024 1/30/2024	N N				
16814 ANTHONY AVENUE	N/A	N I	N	Unknown		Age of Home / Statistical Model	u	II	l .	ı		1/30/2024	N				
16781 HEAD AVENUE	N/A	N I	N	Unknown		Age of Home / Statistical Model	U	U	L	L	N	1/30/2024	N				
16727 CRANE AVENUE	N/A	N N	N	Unknown		Age of Home / Statistical Model	U	U	L	L	N	1/30/2024	N				1
16802 ANTHONY AVENUE	N/A	N N	N	Unknown	1953	Age of Home / Statistical Model	U	U	L	L	N .	1/30/2024	N				
16750 ORCHARD RIDGE AVENUE	N/A	N N	N	Unknown	1951	Age of Home / Statistical Model	U	U	L	L	N .	4/30/2024	N				1
16826 SHEA AVENUE	N/A	N I	N	Unknown		Age of Home / Statistical Model	U	U	L	L		4/30/2024	N				
16814 HEAD AVENUE	N/A	N I	N	Unknown		Age of Home / Statistical Model	U	U	L	L	N	1/30/2024	N				
16827 SHEA AVENUE	N/A	N n	N	Unknown		Age of Home / Statistical Model	U 	U 	<u>L</u>	L .	N	1/30/2024	N				1
16726 HEAD AVENUE 16810 TRAPET AVENUE	N/A N/A	N P	N N	Unknown		Age of Home / Statistical Model Age of Home / Statistical Model	U		<u>L</u>	L	N A	1/30/2024 1/30/2024	N N				
16808 SHEA AVENUE	N/A	N I	N	Unknown		Age of Home / Statistical Model	U	IJ	L.	L	N	1/30/2024	N				
16759 SHEA AVENUE	N/A	N I	N	Unknown		Age of Home / Statistical Model	U	U	L	L	N	1/30/2024	N				
16807 WESTERN AVENUE	N/A	N I	N	Unknown	1950	Age of Home / Statistical Model	U	U	L	L	N .	1/30/2024	N				
17060 JODAVE AVENUE	N/A	N N	N	Unknown	1920	Age of Home / Statistical Model	U	U	L	L	N	1/30/2024	N				
17064 WINCHESTER AVENUE	N/A	N I	N	Unknown	1927	Age of Home / Statistical Model	U	U	L	L	N 4	4/30/2024	N				
17072 ANTHONY AVENUE	N/A	N n	N	Unknown		Age of Home / Statistical Model	U	UNL	L	L	N	4/30/2024	N				1
17049 LINCOLN STREET	N/A	N N	N	Unknown		Age of Home / Statistical Model	U	U 	<u>L</u>	L	N 4	1/30/2024	N				
17073 SHEA AVENUE 17051 ANTHONY AVENUE	N/A N/A	N I	N	Unknown		Age of Home / Statistical Model Age of Home / Statistical Model	U	U	L	L	N A	1/30/2024 1/30/2024	N				
17080 LINCOLN STREET	N/A N/A	N I	N N	Unknown		Age of Home / Statistical Model	Ш	11	l .	ı	N A	4/30/2024 4/30/2024	N				
17063 HEAD AVENUE	N/A	N N	N	Unknown		Age of Home / Statistical Model	U	U	L	L	N	1/30/2024	N				
16742 HEAD AVENUE	N/A	N N	N	Unknown		Age of Home / Statistical Model	U	U	L	L	N	1/30/2024	N				<u> </u>
16832 HEAD AVENUE	N/A	N N	N	Unknown	1948	Age of Home / Statistical Model	U	U	L	L	N .	1/30/2024	N			-	
17026 HEAD AVENUE	N/A	N I	N	Unknown		Age of Home / Statistical Model	U	U	L	L	N	1/30/2024	N				
17022 CRANE AVENUE	N/A	N I	N	Unknown		Age of Home / Statistical Model	U	U	L	L	N 4	1/30/2024	N				-
17056 BULGER AVENUE	N/A	Y	N	Unknown		Age of Home / Statistical Model	U	U	L	L	N .	1/30/2024	N				
17046 BULGER AVENUE	N/A	N I	N N	Unknown		Age of Home / Statistical Model	U	U	L	L	N .	1/30/2024	N				
17080 HEAD AVENUE 16825 BULGER AVENUE	N/A N/A	N I	N	Unknown		Age of Home / Statistical Model Age of Home / Statistical Model	11	UNL	l .	L I	1	1/30/2024 1/30/2024	N				
16973 JODAVE AVENUE	N/A N/A	N N	N .	Unknown		Age of Home / Statistical Model	U	U	L	L	N	4/30/2024 4/30/2024	N				
16841 TRAPET AVENUE	N/A	N N	N	Unknown		Age of Home / Statistical Model	U	U	L	L	N	1/30/2024	N				
16877 CRANE AVENUE	N/A	N I	N	Unknown		Age of Home / Statistical Model	U	U	L	L		1/30/2024	N				
17054 DIXIE HIGHWAY	N/A	N I	N	Unknown	1952	Age of Home / Statistical Model	U	U	L	L	N .	1/30/2024	N				
1820 WEST 169TH STREET	N/A	N N	N	Unknown		Age of Home / Statistical Model	U	U	L	L		1/30/2024	N				
16800 WOOD STREET	N/A	N n	N	Unknown		Age of Home / Statistical Model	U	U	L	L	N	1/30/2024	N				
16730 DIXIE HIGHWAY	N/A	N I	N	Unknown		Age of Home / Statistical Model	U	U 	L	L	N A	1/30/2024	N				
16750 DIXIE HIGHWAY	N/A N/A	N I	N N	Unknown		Age of Home / Statistical Model Age of Home / Statistical Model	U	U	L I	L	IN A	1/30/2024 1/30/2024	N N				
1904 LINCOLN STREET 16930 CRANE AVENUE	N/A N/A	N N	N	Unknown		Age of Home / Statistical Model Age of Home / Statistical Model	U	U	L	L	N	1/30/2024 1/30/2024	N				
16815 SHEA AVENUE	N/A	N N	N	Unknown		Age of Home / Statistical Model	U	U	L .	L	N	4/30/2024 4/30/2024	N				
16875 SHEA AVENUE	N/A	N N	N	Unknown		Age of Home / Statistical Model	U	U	L	L		1/30/2024	N				
								•						•	•		

											W. O.L. C. I						
Service Address	Lead and Copper Sample site	Is this a high-risk	Service Line Newly Y Identified Since Last			Source of Information Used for Service Line	Gooseneck/	PWS-Owned Service	Customer Side Service Line	Classification for Entire Serivice	Was Galvanized Service Line Material		Was a Lead Service Line Previously Replaced at		Material of Service Line	Has the customer refused access to the	Date of customer waiver or IDPH notification, if
Service Address	number.	Facility or Area?	Submitted Inventory	Installed	was Installed	Identification	Pigtail	Line Material	Material	Line	ever downstream of Lead?	Service Line	this Location?	Replaced	Replacement	property?	customer refused access to property
16968 ORCHARD RIDGE AVENUE 16733 LINCOLN STREET	N/A N/A	N		Jnknown Jnknown		Age of Home / Statistical Model Age of Home / Statistical Model	U	U	L	L	N	4/30/2024 4/30/2024	N				
16733 LINCOLN STREET	N/A N/A	N		Jnknown		Age of Home / Statistical Model Age of Home / Statistical Model	U II	U U	L I		N	4/30/2024	N N				
1915 WEST 167TH STREET	N/A	N		Jnknown		Age of Home / Statistical Model	U	U	L	L	N	4/30/2024	N				
16846 DIXIE HIGHWAY	N/A	N	N U	Jnknown	1980	Age of Home / Statistical Model	U	UNL	L	L	N	4/30/2024	N				
16945 WOOD STREET	N/A	N	N U	Jnknown	Unknown	<null> / Statistical Model</null>	U	U	L	L	N	4/30/2024	N				
16862 DIXIE HIGHWAY	N/A	N	N U	Jnknown		Age of Home / Statistical Model	U	U	L	L	N	4/30/2024	N				
2302 WEST 170TH STREET 16863 BULGER AVENUE	N/A N/A	N		Jnknown		Age of Home / Statistical Model	U	UNL	L	<u>L</u>	N 	4/30/2024	N 				
17043 TRAPET AVENUE	N/A N/A	N		Jnknown Jnknown		Age of Home / Statistical Model Age of Home / Statistical Model	U II	U U	L	L	N	4/30/2024 4/30/2024	N N				
16765 TRAPET AVENUE	N/A	N		Jnknown		Age of Home / Statistical Model	U	U	L	L	N	4/30/2024	N				
1902 WEST 169TH STREET	N/A	N	N U	Jnknown	1926	Age of Home / Statistical Model	U	U	L	L	N	4/30/2024	N				
17046 WINCHESTER AVENUE	N/A	N	N U	Jnknown	1924	Age of Home / Statistical Model	U	U	L	L	N	4/30/2024	N				
2222 WEST 170TH STREET	N/A	N	N U	Jnknown		Age of Home / Statistical Model	U	U	L	L	N	4/30/2024	N				
16968 CRANE AVENUE	N/A	N		Jnknown		Age of Home / Statistical Model	U	U	L	<u>L</u>	N	4/30/2024	N				
17051 TRAPET AVENUE 17074 SHEA AVENUE	N/A N/A	N		Jnknown Jnknown		Age of Home / Statistical Model Age of Home / Statistical Model	U	U	L	L	N	4/30/2024 4/30/2024	N N				
1806 WEST 169TH STREET	N/A	N		Jnknown		Age of Home / Statistical Model	IJ	U	L	L	N	4/30/2024	N				
16950 SHEA AVENUE	N/A	N			Unknown	<null> / Statistical Model</null>	U	U	L	L	N	4/30/2024	N				
1822 WEST 170TH STREET	N/A	N	N U	Jnknown	1965	Age of Home / Statistical Model	U	UNL	L	L	N	4/30/2024	N				
1922 WEST 170TH STREET	N/A	N	N U	Jnknown	1963	Age of Home / Statistical Model	U	UNL	L	L	N	4/30/2024	N				
17046 DIXIE HIGHWAY	N/A	N		Jnknown		Age of Home / Statistical Model	U	UNL	L	L	N	4/30/2024	N				
1918 WEST 170TH STREET	N/A	N		Jnknown		Age of Home / Statistical Model	U	UNL	L .	<u>L</u>	N	4/30/2024	N 				
1829 WEST 170TH STREET 17050 DIXIE HIGHWAY	N/A N/A	N		Jnknown Jnknown		Age of Home / Statistical Model Age of Home / Statistical Model	U	UNL	L	L	N	4/30/2024 4/30/2024	N N				
16732 ANTHONY AVENUE	N/A	N		Jnknown		Age of Home / Statistical Model	U	U	L	L	N	4/30/2024	N				
16833 ORCHARD RIDGE AVENUE	N/A	N		Jnknown		Age of Home / Statistical Model	U	U	L	L	N	4/30/2024	N				
16737 ORCHARD RIDGE AVENUE	N/A	N	N U	Jnknown	1955	Age of Home / Statistical Model	U	U	L	L	N	4/30/2024	N				
1831 WEST 170TH STREET	N/A	N	N U	Jnknown	1970	Age of Home / Statistical Model	U	UNL	L	L	N	4/30/2024	N				
16944 DIXIE HIGHWAY	N/A	N		Jnknown	Unknown	<null> / Statistical Model</null>	U	U	L	L	N	4/30/2024	N				
2404 CRESCENT DRIVE 2406 CRESCENT DRIVE	N/A N/A	N		Jnknown		Age of Home / Statistical Model Age of Home / Statistical Model	U	U	L	L	N	4/30/2024 4/30/2024	N				
2405 CRESCENT DRIVE 2402 CRESCENT DRIVE	N/A N/A	N		Jnknown Jnknown		Age of Home / Statistical Model Age of Home / Statistical Model	U II	u	L		N	4/30/2024	N N				
2408 CRESCENT DRIVE	N/A	N		Jnknown		Age of Home / Statistical Model	U	U	L	L	N	4/30/2024	N				
2412 CRESCENT DRIVE	N/A	N		Jnknown	1955	Age of Home / Statistical Model	U	U	L	L	N	4/30/2024	N				
16743 ARTESIAN AVENUE	N/A	N	N U	Jnknown	1955	Age of Home / Statistical Model	U	U	L	L	N	4/30/2024	N				
16744 ARTESIAN AVENUE	N/A	N	N U	Jnknown		Age of Home / Statistical Model	U	U	L	L	N	4/30/2024	N				
2407 CRESCENT DRIVE	N/A	N		Jnknown		Age of Home / Statistical Model	U	U 	L	L	N	4/30/2024	N				
2410 CRESCENT DRIVE 2414 CRESCENT DRIVE	N/A N/A	N		Jnknown		Age of Home / Statistical Model Age of Home / Statistical Model	U	U	L	L	N	4/30/2024 4/30/2024	N N				
2414 CRESCENT DRIVE 2411 CRESCENT DRIVE	N/A N/A	N		Jnknown Jnknown		Age of Home / Statistical Model Age of Home / Statistical Model	U	U	L	L	N	4/30/2024	N				
16748 WESTERN AVENUE	N/A	N		Jnknown		Age of Home / Statistical Model	U	U	L	L	N	4/30/2024	N				
2403 CRESCENT DRIVE	N/A	N		Jnknown		Age of Home / Statistical Model	U	U	L	L	N	4/30/2024	N				
16847 DIXIE HIGHWAY	N/A	N	N U	Jnknown	1954	Age of Home / Statistical Model	U	U	L	L	N	4/30/2024	N				
17004 PAGE AVENUE	N/A	N				<null> / Statistical Model</null>	U	U	L	L	N	4/30/2024	N				
16843 DIXIE HIGHWAY	N/A	N		Jnknown		Age of Home / Statistical Model	U	U	L	L	N	4/30/2024	N				
17027 JODAVE AVENUE 2405 CRESCENT DRIVE	N/A N/A	N		Jnknown Jnknown		Age of Home / Statistical Model Age of Home / Statistical Model	II	U U	L	I	N	4/30/2024 4/30/2024	N				
2405 CRESCENT DRIVE 2416 CRESCENT DRIVE	N/A	N		Jnknown		Age of Home / Statistical Model	U	U	L	L	N	4/30/2024	N .				
17008 PAGE AVENUE	N/A	N			Unknown	<null> / Statistical Model</null>	U	U	L	L	N	4/30/2024	N				
1721 WEST 170TH STREET	N/A	N	N U	Jnknown	Unknown	<null> / Statistical Model</null>	U	U	L	L	N	4/30/2024	N	-		-	
16723 SHEA AVENUE	N/A	N	N U	Jnknown	1955	Age of Home / Statistical Model	U	U	L	L	N	4/30/2024	N				
16736 WESTERN AVENUE	N/A	N		Jnknown		Age of Home / Statistical Model	U	U	L	L	N	4/30/2024	N				
2401 SUNSET ROAD	N/A N/A	N		Jnknown		Age of Home / Statistical Model	U	U	LUNU	L	N	4/30/2024	N				
2409 CRESCENT DRIVE 16761 LINCOLN STREET	N/A N/A	N		Jnknown Jnknown		Age of Home / Statistical Model Age of Home / Statistical Model	II	U U	UNL	II	N	N/R N/R	N				
2216 WEST 170TH STREET	N/A N/A	N		Jnknown		Age of Home / Statistical Model Age of Home / Statistical Model	U	U	UNL	U	N	N/R	N				
16900 CRANE AVENUE	N/A	N		Jnknown		Age of Home / Statistical Model	U	U	UNL	U	N	N/R	N				
17034 CRANE AVENUE	N/A	N		Jnknown		Age of Home / Statistical Model	U	U	UNL	U	N	N/R	N				
2229 WEST 167TH STREET	N/A	N	N U	Jnknown	1955	Age of Home / Statistical Model	U	U	UNL	υ	N	N/R	N				
16803 ANTHONY AVENUE	N/A	N	N U	Jnknown		Age of Home / Statistical Model	U	U	UNL	U	N	N/R	N				
16718 LINCOLN STREET	N/A	N		Jnknown		Age of Home / Statistical Model	U	U	UNL	U 	N	N/R	N				
16764 ANTHONY AVENUE	N/A	N	N U	Jnknown	1953	Age of Home / Statistical Model	U	U	UNL	U	N	N/R	N				

											Was Galvanized						
Service Address	Lead and Copper Sample site number.	Is this a high-risk Facility or Area?	Identified Since Last			Source of Information Used for Service Line Identification	Gooseneck/ Pigtail	PWS-Owned Service Line Material	Customer Side Service Line Material	Classification for Entire Serivice Line	Service Line Material ever downstream of Lead?	Date Customer Notified of Lead Service Line	Was a Lead Service Line Previously Replaced at this Location?	Date Lead Service Line Replaced	Material of Service Line Replacement	Has the customer refused access to the property?	Date of customer waiver or IDPH notification, if customer refused access to property
16837 CRANE AVENUE	N/A	N	N L	Unknown	1952	Age of Home / Statistical Model	U	U	UNL	U	N	N/R	N				
16825 ARTESIAN AVENUE	N/A	N		Unknown		Age of Home / Statistical Model	U	U	UNL	U	N	N/R	N				
16963 MURPHY AVENUE	N/A	N	N L	Unknown	1961	Age of Home / Statistical Model	U	UNL	UNL	NL	N	N/R	N				
16767 ARTESIAN AVENUE	N/A	N	N L	Unknown	1955	Age of Home / Statistical Model	U	U	UNL	U	N	N/R	N				
16951 JODAVE AVENUE	N/A	N	N L	Unknown		Age of Home / Statistical Model	U	U	UNL	U	N	N/R	N				
2415 WEST 170TH STREET	N/A	N		Unknown		Age of Home / Statistical Model	U	U	UNL	U	N	N/R	N				
2422 WEST 170TH STREET	N/A	N 		Unknown		Age of Home / Statistical Model	U 	U	UNL	U	N	N/R	N				
17043 ANNETTA AVENUE	N/A N/A	N		Unknown		Age of Home / Statistical Model	U	UNL	UNL	NL 	N	N/R N/R	N				
16903 BULGER AVENUE 16827 ANTHONY AVENUE	N/A N/A	N		Unknown Unknown		Age of Home / Statistical Model Age of Home / Statistical Model	U II	Ш	UNL	11	N	N/R	N				
16853 HEAD AVENUE	N/A	N		Unknown		Age of Home / Statistical Model	U	U	UNL	U	N	N/R	N				
1818 WEST 169TH STREET	N/A	N		Unknown		Age of Home / Statistical Model	U	U	UNL	U	N	N/R	N				
16864 CRANE AVENUE	N/A	N	1	Unknown	1957	Age of Home / Statistical Model	U	U	UNL	U	N	N/R	N				
16807 ANTHONY AVENUE	N/A	N	N L	Unknown	1953	Age of Home / Statistical Model	U	U	UNL	U	N	N/R	N				
16810 HEAD AVENUE	N/A	N	N L	Unknown	1958	Age of Home / Statistical Model	U	U	UNL	U	N	N/R	N				
16801 HEAD AVENUE	N/A	N	N L	Unknown	1963	Age of Home / Statistical Model	U	UNL	UNL	NL	N	N/R	N				
16934 ANTHONY AVENUE	N/A	N	N L	Unknown		Age of Home / Statistical Model	U	U	UNL	U	N	N/R	N				
16959 HEAD AVENUE	N/A	N		Unknown		Age of Home / Statistical Model	U	UNL	UNL	NL	N	N/R	N				
17064 LINCOLN STREET	N/A	N		Unknown		Age of Home / Statistical Model	U	U	UNL	U	N	N/R	N				
16746 LINCOLN STREET	N/A	N		Unknown		Age of Home / Statistical Model	U	U	UNL	U	N	N/R	N				
16777 ANTHONY AVENUE 16889 ANTHONY AVENUE	N/A N/A	N		Unknown Unknown		Age of Home / Statistical Model Age of Home / Statistical Model	U	LINI	UNL	NI	N	N/R N/R	N				
16939 JODAVE AVENUE	N/A	N		Unknown		Age of Home / Statistical Model	U	II	UNL	II	N	N/R	N				
16739 HEAD AVENUE	N/A	N		Unknown		Age of Home / Statistical Model	U	U	UNL	U	N	N/R	N				
2301 WEST 167TH STREET	N/A	N	N L	Unknown		Age of Home / Statistical Model	U	U	UNL	U	N	N/R	N				
17016 ORCHARD RIDGE AVENUE	N/A	N	N L	Unknown	1974	Age of Home / Statistical Model	U	UNL	UNL	NL	N	N/R	N				
17058 HEAD AVENUE	N/A	N	N L	Unknown	1954	Age of Home / Statistical Model	U	U	UNL	U	N	N/R	N				
3327 LAUREL LN	N/A	N	N L	Unknown	1964	Age of Home / Statistical Model	U	UNL	UNL	NL	N	N/R	N				
3612 TAMARIND LN	N/A	N	N L	Unknown	1972	Age of Home / Statistical Model	U	UNL	UNL	NL	N	N/R	N				<u> </u>
3628 PEACH GROVE LN	N/A	N	N L	Unknown		Age of Home / Statistical Model	U	UNL	UNL	NL	N	N/R	N				
17020 MAGNOLIA DR	N/A	N		Unknown		Age of Home / Statistical Model	U	UNL	UNL	NL	N	N/R	N				
17100 MAGNOLIA DR	N/A	N		Unknown		Age of Home / Statistical Model	U	UNL	UNL	NL 	N	N/R	N				
17018 MAGNOLIA DR 17803 RIDGEWOOD DR	N/A N/A	N		Unknown Unknown		Age of Home / Statistical Model Age of Home / Statistical Model	U	UNL	UNL	NL	N	N/R N/R	N				
17016 MAGNOLIA DR	N/A	N	1	Unknown	+	Age of Home / Statistical Model	11	LINI	UNL	NI	N	N/R	N				
17022 MAGNOLIA DR	N/A	N		Unknown		Age of Home / Statistical Model	U	UNL	UNL	NL	N	N/R	N				
3309 CHARLEMAGNE AVE	N/A	N		Unknown		Age of Home / Statistical Model	U	UNL	UNL	NL	N	N/R	N				
18104 ORLEANS DR	N/A	N	N L	Unknown	1975	Age of Home / Statistical Model	U	UNL	UNL	NL	N	N/R	N				
3406 SEINE CT	N/A	N	N L	Unknown	1975	Age of Home / Statistical Model	U	UNL	UNL	NL	N	N/R	N				
3402 MONTMARTE AVE	N/A	N	N L	Unknown	1973	Age of Home / Statistical Model	U	UNL	UNL	NL	N	N/R	N				
18109 CHARLEMAGNE AVE	N/A	N	N L	Unknown	1974	Age of Home / Statistical Model	U	UNL	UNL	NL	N	N/R	N				
3432 ELYSEES CT	N/A	N		Jnknown	+	Age of Home / Statistical Model	U	UNL	UNL	NL	N	N/R	N				
3316 CHARLEMAGNE AVE	N/A	N		Unknown		Age of Home / Statistical Model	U	UNL	UNL	NL 	N	N/R	N				
3407 MONTMARTE AVE	N/A	N	1	Unknown		Age of Home / Statistical Model	U	UNL	UNL	NL NI	N	N/R	N				
3508 FOUNTAINEBLEAU DR 3430 ELYSEES CT	N/A N/A	N N		Unknown Unknown		Age of Home / Statistical Model Age of Home / Statistical Model	U	UNL	UNL	NI.	N	N/R N/R	N				
3430 ELYSEES CT 3405 MONTMARTE AVE	N/A	N		Unknown	+	Age of Home / Statistical Model Age of Home / Statistical Model	U	UNL	UNL	NI.	N	N/R	N				
3307 CHARLEMAGNE AVE	N/A	N		Unknown		Age of Home / Statistical Model	U	UNL	UNL	NL	N	N/R	N				
3323 TULIP DR	N/A	N		Unknown		Age of Home / Statistical Model	U	UNL	UNL	NL	N	N/R	N				
3318 CHARLEMAGNE AVE	N/A	N		Unknown		Age of Home / Statistical Model	U	UNL	UNL	NL	N	N/R	N				
3310 CHAMBORD LN	N/A	N	N L	Unknown	+	Age of Home / Statistical Model	U	UNL	UNL	NL	N	N/R	N				
17808 PEBBLEWOOD LN	N/A	N	N L	Unknown	1969	Age of Home / Statistical Model	U	UNL	UNL	NL	N	N/R	N				
18003 CHANTILLY LN	N/A	N	N U	Unknown		Age of Home / Statistical Model	U	UNL	UNL	NL	N	N/R	N				
17904 ROYALE LN	N/A	N		Unknown		Age of Home / Statistical Model	U	UNL	UNL	NL	N	N/R	N				
17722 STONEBRIDGE DR	N/A	N		Unknown		Age of Home / Statistical Model	U	UNL	UNL	NL	N	N/R	N				
17825 STONEBRIDGE DR	N/A	N		Unknown		Age of Home / Statistical Model	U	UNL	UNL	NL 	N	N/R	N				
17902 CHARTRES CT	N/A	N		Unknown		Age of Home / Statistical Model	U	UNL	UNL	NL NI	N	N/R	N				
17802 TANGLEWOOD CT	N/A	N N	1	Unknown	+	Age of Home / Statistical Model	U	UNL	UNL	NL NI	N	N/R	N				
17807 STONEBRIDGE DR 3007 SURREY LN	N/A N/A	N N		Unknown Unknown		Age of Home / Statistical Model Age of Home / Statistical Model	U	UNL	UNL	NI.	N	N/R N/R	N N				
17605 BALMORAL LN	N/A N/A	N		Unknown Unknown	+	Age of Home / Statistical Model Age of Home / Statistical Model	U	UNL	UNL	NI	N	N/R	N				
17719 STONEBRIDGE DR	N/A	N		Unknown		Age of Home / Statistical Model	U	UNL	UNL	NL	N	N/R	N				
3204 FOUNTAINEBLEAU DR	N/A	N		Unknown		Age of Home / Statistical Model	U	UNL	UNL	NL	N	N/R	N				
	1 7	n -			13/3	G	1-	1			1	1					

											Was Galvanized						
Service Address	Lead and Copper Sample site	Is this a high-risk Facility or Area?	Identified Since Last	Service Line was		Source of Information Used for Service Line Identification	Gooseneck/ Pigtail	PWS-Owned Service Line Material	Customer Side Service Line	Classification for Entire Serivice	Service Line Material ever downstream of	Date Customer Notified of Lead	Was a Lead Service Line Previously Replaced at	Date Lead Service Line Replaced	Material of Service Line Replacement	Has the customer refused access to the	Date of customer waiver or IDPH notification, if customer refused access
	number.	raciity of Area:	Submitted Inventory	Installed	was Installed	identification	rigian	Line Material	Material	Line	Lead?	Service Line	this Location?	Replaceu	Replacement	property?	to property
3009 SURREY LN	N/A	N	N U	Jnknown	1993	Age of Home / Statistical Model	U	UNL	UNL	NL	N	N/R	N				
17610 BALMORAL LN	N/A	N	N U	Jnknown	1993	Age of Home / Statistical Model	U	UNL	UNL	NL	N	N/R	N				
17604 SURREY LN	N/A	N	N U	Jnknown	1992	Age of Home / Statistical Model	U	UNL	UNL	NL	N	N/R	N				
3428 ELYSEES CT	N/A	N	N U	Jnknown	1974	Age of Home / Statistical Model	U	UNL	UNL	NL	N	N/R	N				
3312 CHAMBORD LN	N/A	N	N U	Jnknown	1972	Age of Home / Statistical Model	U	UNL	UNL	NL	N	N/R	N				
3206 FOUNTAINEBLEAU DR	N/A	N	N U	Jnknown		Age of Home / Statistical Model	U	UNL	UNL	NL	N	N/R	N				
3407 FOUNTAINEBLEAU DR	N/A	N	N U	Jnknown		Age of Home / Statistical Model	U	UNL	UNL	NL	N	N/R	N				
3316 CHAMBORD LN	N/A	N		Jnknown		Age of Home / Statistical Model	U	UNL	UNL	NL	N	N/R	N				
3309 FOUNTAINEBLEAU DR	N/A	N		Jnknown		Age of Home / Statistical Model	U	UNL	UNL	NL	N	N/R	N				
3424 ELYSEES CT	N/A	N	-	Jnknown		Age of Home / Statistical Model	U	UNL	UNL	NL	N	N/R	N				
3317 FOUNTAINEBLEAU DR	N/A	N		Jnknown		Age of Home / Statistical Model	U 	UNL	UNL	NL 	N	N/R	N 				
3311 MONTMARTE AVE	N/A N/A	N		Jnknown Jnknown		Age of Home / Statistical Model		UNL	UNL	NL NI	N	N/R N/R	N N				
3315 CHESTNUT CT 17506 DANIELLE CT	N/A N/A	N	_	Jnknown		Age of Home / Statistical Model Age of Home / Statistical Model	0	UNL	UNL	NL NI	N N	N/R	N N				
17475 PALMER BLVD	N/A	N		Jnknown		Age of Home	11	LINI	UNL	NI	N	N/R	N N				
17002 LOCUST DR	N/A	N		Jnknown		Age of Home / Statistical Model	U	LINI	LINI	NI	N	N/R	N N				
17508 DANIELLE CT	N/A	N		Jnknown		Age of Home / Statistical Model	U	UNL	UNL	NL NL	N	N/R	N				
17510 DANIELLE CT	N/A	N		Jnknown		Age of Home / Statistical Model	U	UNL	UNL	NL	N	N/R	N				
17509 DANIELLE CT	N/A	N		Jnknown		Age of Home / Statistical Model	U	UNL	UNL	NL	N	N/R	N				
3212 BIRCHWOOD DR	N/A	N	N U	Jnknown	1971	Age of Home / Statistical Model	U	UNL	UNL	NL	N	N/R	N				
17813 GRANDVIEW DR	N/A	N	N U	Jnknown	1963	Age of Home / Statistical Model	U	UNL	UNL	NL	N	N/R	N				
17708 PEBBLEWOOD LN	N/A	N	N U	Jnknown	1969	Age of Home / Statistical Model	U	UNL	UNL	NL	N	N/R	N				
2902 GREENWOOD RD	N/A	N	N U	Jnknown	1970	Age of Home / Statistical Model	U	UNL	UNL	NL	N	N/R	N				
3002 BUTTONWOOD WALK	N/A	N	N U	Jnknown	1969	Age of Home / Statistical Model	U	UNL	UNL	NL	N	N/R	N				
17704 DOGWOOD LN	N/A	N	N U	Jnknown	1964	Age of Home / Statistical Model	U	UNL	UNL	NL	N	N/R	N				
17807 GRANDVIEW DR	N/A	N	N U	Jnknown	1962	Age of Home / Statistical Model	υ	UNL	UNL	NL	N	N/R	N				
17721 DOGWOOD LN	N/A	N	N U	Jnknown	1975	Age of Home / Statistical Model	U	UNL	UNL	NL	N	N/R	N				
3004 GREENWOOD RD	N/A	N	N U	Jnknown		Age of Home / Statistical Model	U	UNL	UNL	NL		N/R	N				
17805 PEBBLEWOOD LN	N/A	N		Jnknown		Age of Home / Statistical Model	U	UNL	UNL	NL	N	N/R	N				
2800 GREENWOOD RD	N/A	N		Jnknown		Age of Home / Statistical Model	U	UNL	UNL	NL	N	N/R	N				
17716 GRANDVIEW DR	N/A	N		Jnknown		Age of Home / Statistical Model	U	UNL	UNL	NL 	N 	N/R	N				4
17801 PEBBLEWOOD LN	N/A	N		Jnknown		Age of Home / Statistical Model	U 	UNL	UNL	NL 	N 	N/R	N 				
2801 GREENWOOD RD	N/A N/A	N		Jnknown		Age of Home / Statistical Model	U 	UNL	UNL	NL NI	N 	N/R	N N				
17714 DOGWOOD LN 17828 RIDGEWOOD DR	N/A N/A	N		Jnknown Jnknown		Age of Home / Statistical Model Age of Home / Statistical Model		UNL	UNL	NL	N N	N/R N/R	N N				
17805 STONEBRIDGE DR	N/A	N		Jnknown		Age of Home / Statistical Model	11	UNL	UNL	NI	N	N/R	N N				
17808 RIDGEWOOD DR	N/A	N		Jnknown		Age of Home / Statistical Model	U	LINI	UNL	NI	N	N/R	N				
17810 RIDGEWOOD DR	N/A	N		Jnknown		Age of Home / Statistical Model	U	UNL	UNL	NI.	N N	N/R	N N				
17017 MAGNOLIA DR	N/A	N	-	Jnknown		Age of Home / Statistical Model	U	UNL	UNL	NL	N	N/R	N				
17804 RIDGEWOOD DR	N/A	N		Jnknown		Age of Home / Statistical Model	U	UNL	UNL	NL	N	N/R	N				
17806 RIDGEWOOD DR	N/A	N		Jnknown		Age of Home / Statistical Model	U	UNL	UNL	NL	N	N/R	N				
17105 MAGNOLIA DR	N/A	N	N U	Jnknown	1969	Age of Home / Statistical Model	U	UNL	UNL	NL	N	N/R	N				
17806 STONEBRIDGE DR	N/A	N	N U	Jnknown	1973	Age of Home / Statistical Model	U	UNL	UNL	NL	N	N/R	N				
17803 STONEBRIDGE DR	N/A	N	N U	Jnknown	1971	Age of Home / Statistical Model	U	UNL	UNL	NL	N	N/R	N				
17023 MAGNOLIA DR	N/A	N	N U	Jnknown	1969	Age of Home / Statistical Model	U	UNL	UNL	NL	N	N/R	N				
17101 MAGNOLIA DR	N/A	N	N U	Jnknown		Age of Home / Statistical Model	U	UNL	UNL	NL	N	N/R	N				
17826 RIDGEWOOD DR	N/A	N		Jnknown	1971	Age of Home / Statistical Model	U	UNL	UNL	NL	N	N/R	N				
17019 MAGNOLIA DR	N/A	N		Jnknown		Age of Home / Statistical Model	U	UNL	UNL	NL	N	N/R	N				
17104 MAGNOLIA DR	N/A	N		Jnknown		Age of Home / Statistical Model	U	UNL	UNL	NL	N	N/R	N				
17103 MAGNOLIA DR	N/A	N		Jnknown		Age of Home / Statistical Model	U	UNL	UNL	NL 	N	N/R	N				
17805 RIDGEWOOD DR	N/A	N		Jnknown		Age of Home / Statistical Model	U	UNL	UNL	NL 	N	N/R	N				
17021 MAGNOLIA DR	N/A	N		Jnknown		Age of Home / Statistical Model	U	UNL	UNL	NL	N	N/R	N				
17102 MAGNOLIA DR	N/A N/A	N		Jnknown		Age of Home / Statistical Model	U	UNL	UNL	NL NI		N/R	N				
17825 RIDGEWOOD DR 17827 RIDGEWOOD DR	N/A N/A	N		Jnknown Jnknown		Age of Home / Statistical Model Age of Home / Statistical Model	11	UNL	UNL	NI	N N	N/R N/R	N N				
17827 RIDGEWOOD DR 17823 RIDGEWOOD DR	N/A N/A	N		Jnknown		Age of Home / Statistical Model Age of Home / Statistical Model	11	UNL	UNL	NI	N	N/R	N				
3308 WOODWORTH PL	N/A N/A	N		Jnknown		Age of Home / Statistical Model Age of Home / Statistical Model	II .	II	UNL	11		N/R	N				
3011 GREENWOOD RD	N/A	N		Jnknown		Age of Home / Statistical Model	U	UNL	UNL	NL	N	N/R	N				
3411 FOUNTAINEBLEAU DR	N/A	N		Jnknown		Age of Home / Statistical Model	U	UNL	UNL	NL	N	N/R	N .				
17834 RIDGEWOOD DR	N/A	N		Jnknown		Age of Home / Statistical Model	U	UNL	UNL	NL	N	N/R	N				
18113 FOUNTAINEBLEAU DR	N/A	N		Jnknown		Age of Home / Statistical Model	U	UNL	UNL	NL	N	N/R	N				
3705 PEACH GROVE LN	N/A	N		Jnknown		Age of Home / Statistical Model	U	UNL	UNL	NL	N	N/R	N				
3327 TULIP DR	N/A	N		Jnknown		Age of Home / Statistical Model	U	UNL	UNL	NL	N	N/R	N				

											Was Galvanized						
Service Address	Lead and Copper Sample site	is this a nigh-risk			ear Customer e Service Line	Source of Information Used for Service Line Identification	Gooseneck/	PWS-Owned Service Line Material	Customer Side Service Line	Classification for Entire Serivice	Service Line Material		Was a Lead Service Line Previously Replaced at	Date Lead Service Line Replaced	Material of Service Line Replacement	Has the customer refused access to the	Date of customer waiver or IDPH notification, if customer refused access
	number.	Facility or Area?	Submitted Inventory	Installed w	as Installed	identification	Pigtail	Line Material	Material	Line	Lead?	Service Line	this Location?	nepiaceu	керіасетет	property?	to property
17111 CENTRAL PARK AVE	N/A	N N	N	Unknown	1967	Age of Home / Statistical Model	U	UNL	UNL	NL	N	N/R	N				
17504 DANIELLE CT	N/A	N N	N.	Unknown	2006	Age of Home / Statistical Model	U	UNL	UNL	NL	N	N/R	N				
3616 TAMARIND LN	N/A	N N	N	Unknown		Age of Home / Statistical Model	U	UNL	UNL	NL	N	N/R	N				
2717 LARKSPUR LN	N/A	N N	N .	Unknown		Age of Home / Statistical Model	U	U	UNL	U	N	N/R	N				1
2804 GREENWOOD RD	N/A	N N		Unknown		Age of Home / Statistical Model Age of Home / Statistical Model	U	UNL	UNL	NL 	N	N/R N/R	N N				
17502 OAKWOOD DR 2712 TURTLE CREEK DR	N/A N/A	N N	<u> </u>	Unknown Unknown		Age of Home / Statistical Model	II	U II	UNL	U	N I	N/R	N N				
2706 TURTLE CREEK DR	N/A	N N	·	Unknown		Age of Home / Statistical Model	U	U	UNL	U	N	N/R	N				
3312 WOODWORTH PL	N/A	N N	V	Unknown		Age of Home / Statistical Model	U	UNL	UNL	NL	N	N/R	N				
17019 CENTRAL PARK AVE	N/A	N N	N	Unknown	1967	Age of Home / Statistical Model	U	UNL	UNL	NL	N	N/R	N				
2802 GREENWOOD RD	N/A	N N	N .	Unknown	1969	Age of Home / Statistical Model	U	UNL	UNL	NL	N	N/R	N				1
2712 CHERRYWOOD LN	N/A	N N	l .	Unknown		Age of Home / Statistical Model	U	U	UNL	U	N I	N/R	N				1
17605 STONEBRIDGE DR	N/A	N N	l .	Unknown		Age of Home / Statistical Model	U	UNL	UNL	NL	N	N/R	N				
2707 KNOLLWOOD PL	N/A	N N		Unknown		Age of Home / Statistical Model	<u>U</u>	U	UNL	U	N	N/R	N				1
2803 KNOLLWOOD PL 17708 DOGWOOD LN	N/A N/A	N N	J	Unknown		Age of Home / Statistical Model Age of Home / Statistical Model	U	UNL	UNL	NI.	N	N/R N/R	N				
2701 KNOLLWOOD PL	N/A N/A	N N		Unknown		Age of Home / Statistical Model	U	U	UNL	U	N	N/R	N				
2714 TURTLE CREEK DR	N/A	N N	N	Unknown		Age of Home / Statistical Model	U	U	UNL	U	N .	N/R	N				
17705 OAKWOOD DR	N/A	N N	١	Unknown	1969	Age of Home / Statistical Model	U	UNL	UNL	NL	N	N/R	N				
16906 ANTHONY AVENUE	N/A	N N	N	Unknown	1955	Age of Home / Statistical Model	U	U	UNL	U	N	N/R	N				
2122 WEST 170TH STREET	N/A	N N	N	Unknown		Age of Home / Statistical Model	U	U	UNL	U	N I	N/R	N				
3216 LAUREL LN	N/A	N N	N	Unknown		Age of Home / Statistical Model	U	UNL	UNL	NL	N I	N/R	N				
3316 MONTMARTE AVE	N/A	N N		Unknown		Age of Home / Statistical Model	U 	UNL	UNL	NL	N	N/R	N				
17721 GRANDVIEW DR 17717 RIDGEWOOD DR	N/A N/A	N N		Unknown Unknown		Age of Home / Statistical Model Age of Home / Statistical Model	U	UNL	UNL	NL NI	N I	N/R N/R	N N				
2920 BUTTONWOOD WALK	N/A N/A	N N	d .	Unknown		Age of Home / Statistical Model	II	LINI	UNL	NI NI	N	N/R	N				
3322 MONTMARTE AVE	N/A	N N	·	Unknown		Age of Home / Statistical Model	U	UNL	UNL	NL	N	N/R	N				
17916 NORMANDY LN	N/A	N N	١	Unknown		Age of Home / Statistical Model	U	UNL	UNL	NL	N	N/R	N				ĺ
3511 LAUREL LN	N/A	N N	V	Unknown	1967	Age of Home / Statistical Model	U	UNL	UNL	NL	N	N/R	N				
17115 ELM DR	N/A	N N	N	Unknown	1960	Age of Home / Statistical Model	U	U	UNL	U	N	N/R	N				1
3415 BIRCHWOOD DR	N/A	N N	N	Unknown		Age of Home / Statistical Model	U	UNL	UNL	NL	N I	N/R	N				—
3502 CHESTNUT DR	N/A	N N		Unknown		Age of Home / Statistical Model	U	UNL	UNL	NL	N I	N/R	N				
3413 LAUREL LN	N/A N/A	N N		Unknown		Age of Home / Statistical Model Age of Home / Statistical Model	U	UNL	UNL	NL	N	N/R N/R	N				
3305 MAPLE LN 3313 CHESTNUT CT	N/A N/A	N N	<u> </u>	Unknown		Age of Home / Statistical Model	II	LINI	LINI	NI.	N I	N/R	N N				
17103 ELM DR	N/A	N N	· · · · · · · · · · · · · · · · · · ·	Unknown		Age of Home / Statistical Model	U	UNL	UNL	NL	N	N/R	N				
3508 LAUREL LN	N/A	N N	١	Unknown		Age of Home / Statistical Model	U	UNL	UNL	NL	N	N/R	N				
3426 ELYSEES CT	N/A	N N	ı	Unknown	1974	Age of Home / Statistical Model	U	UNL	UNL	NL	N	N/R	N				
3300 TULIP DR	N/A	N N	N	Unknown	1965	Age of Home / Statistical Model	U	UNL	UNL	NL	N	N/R	N				1
17110 ELM DR	N/A	N N	١	Unknown		Age of Home / Statistical Model	U	UNL	UNL	NL	N I	N/R	N				1
3210 CHARLEMAGNE AVE	N/A	N N	l .	Unknown		Age of Home / Statistical Model	U	UNL	UNL	NL	N	N/R	N				<u> </u>
17808 TANGLEWOOD CT	N/A	N N		Unknown		Age of Home / Statistical Model	U	UNL	UNL	NL	N	N/R	N				
17817 OAKWOOD DR 17703 PEBBLEWOOD LN	N/A N/A	N N	d .	Unknown Unknown		Age of Home / Statistical Model Age of Home / Statistical Model	II .	LINI	UNL	NI	N	N/R N/R	N				
2918 GREENWOOD RD	N/A	N N	1	Unknown		Age of Home / Statistical Model	U	UNL	UNL	NL		N/R	N				
17706 GRANDVIEW DR	N/A	N N	١	Unknown		Age of Home / Statistical Model	U	UNL	UNL	NL	N	N/R	N				
2914 GREENWOOD RD	N/A	N N	N	Unknown	1971	Age of Home / Statistical Model	U	UNL	UNL	NL	N	N/R	N				
2641 W 175TH ST	N/A	N N	N .	Unknown		Age of Home / Statistical Model	U	U	UNL	U	N	N/R	N				1
2801 KNOLLWOOD PL	N/A	N N	N .	Unknown		Age of Home / Statistical Model	U	UNL	UNL	NL	N	N/R	N				
17901 OLD TRAIL RD	N/A	N N		Unknown		Age of Home / Statistical Model	U	UNL	UNL	NL	N	N/R	N				1
3101 SHAGBARK LN 2615 TURTLE CREEK DR	N/A N/A	N N	N .	Unknown		Age of Home / Statistical Model Age of Home / Statistical Model	U	UNL	UNL	NL	IN N	N/R N/R	N N				
17708 GRANDVIEW DR	N/A N/A	N N	· · · · · · · · · · · · · · · · · · ·	Unknown		Age of Home / Statistical Model	U	UNL	UNL	NL	N	N/R	N				1
17622 STONEBRIDGE DR	N/A	N N	N .	Unknown		Age of Home / Statistical Model	U	UNL	UNL	NL	N	N/R	N				
2617 KNOLLWOOD PL	N/A	N N	1	Unknown		Age of Home / Statistical Model	U	U	UNL	U	N	N/R	N				
17715 RIDGEWOOD DR	N/A	N N	1	Unknown	1970	Age of Home / Statistical Model	U	UNL	UNL	NL	N	N/R	N				
2806 GREENWOOD RD	N/A	N N	N .	Unknown		Age of Home / Statistical Model	U	UNL	UNL	NL	N	N/R	N				
2916 GREENWOOD RD	N/A	N N	l .	Unknown		Age of Home / Statistical Model	U	UNL	UNL	NL	N	N/R	N				+
17703 GRANDVIEW DR	N/A	N N		Unknown		Age of Home / Statistical Model	U	UNL	UNL	NL	N	N/R	N				
17608 BALMORAL LN 3010 HAWTHORNE LN	N/A N/A	N N	N .	Unknown Unknown		Age of Home / Statistical Model Age of Home / Statistical Model	II	UNL	UNL	NL	N I	N/R N/R	N N				
3322 LAUREL LN	N/A N/A	N N	v V	Unknown		Age of Home / Statistical Model Age of Home / Statistical Model	U	UNL	UNL	NL	N	N/R	N				
3414 BIRCHWOOD DR	N/A	N N	1	Unknown		Age of Home / Statistical Model	U	UNL	UNL	NL		N/R	N				
	1 *				13.0	, , , , , , , , , , , , , , , , , , , ,					ı I						

											Was Galvanized						
Service Address	Lead and Copper Sample site number.	Is this a high-risk Facility or Area?	Identified Since Last			Source of Information Used for Service Line Identification	Gooseneck/ Pigtail	PWS-Owned Service Line Material	Customer Side Service Line Material	Classification for Entire Serivice Line	Service Line Material ever downstream of Lead?	Date Customer Notified of Lead Service Line	Was a Lead Service Line Previously Replaced at this Location?	Date Lead Service Line Replaced	Material of Service Line Replacement	Has the customer refused access to the property?	Date of customer waiver or IDPH notification, if customer refused access to property
3428 MAPLE LN	N/A	N	N I	Unknown	1962	Age of Home / Statistical Model	U	UNL	UNL	NI	N	N/R	N				
3308 BIRCHWOOD DR	N/A	N		Unknown		Age of Home / Statistical Model	IJ	UNI	UNL	NL	N	N/R	N				
3309 BIRCHWOOD DR	N/A	N		Unknown		Age of Home / Statistical Model	U	UNL	UNL	NL	N	N/R	N				
17117 ELM DR	N/A	N	N U	Unknown	1962	Age of Home / Statistical Model	U	UNL	UNL	NL	N	N/R	N				
17016 ELM DR	N/A	N	N (Unknown	1966	Age of Home / Statistical Model	U	UNL	UNL	NL	N	N/R	N				
3426 BIRCHWOOD DR	N/A	N	N U	Unknown	1970	Age of Home / Statistical Model	U	UNL	UNL	NL	N	N/R	N				
16815 LINCOLN STREET	N/A	N	N L	Unknown		Age of Home / Statistical Model	U	U	UNL	U	N	N/R	N				
16832 CRANE AVENUE	N/A	N		Unknown		Age of Home / Statistical Model	U	U	UNL	U	N	N/R	N				
3421 CHESTNUT DR	N/A	N		Unknown		Age of Home / Statistical Model	U	UNL	UNL	NL	N	N/R	N				
3308 MAPLE LN	N/A	N		Unknown		Age of Home / Statistical Model	U	UNL	UNL	NL 	N 	N/R	N				
3320 MAPLE LN 3300 LAUREL LN	N/A N/A	N		Unknown Unknown		Age of Home / Statistical Model Age of Home / Statistical Model	U	UNL	UNL	NL NI	N	N/R N/R	N				
2810 GREENWOOD RD	N/A	N		Unknown		Age of Home / Notified by Customer	U	UNL	C	NI	N	N/R	N				
2808 GREENWOOD RD	N/A	N		Unknown		Age of Home / Notified by Customer	IJ	UNI	c	NL	N	N/R	N				
3321 WOODWORTH PL	N/A	N		Unknown		Age of Home / Notified by Customer	U	UNL	С	NL	N	N/R	N				
17013 PINE CT	N/A	N		Unknown		Age of Home / Notified by Customer	U	UNL	С	NL	N	N/R	N				
17801 OAKWOOD DR	N/A	N		Unknown	1968	Age of Home / Notified by Customer	U	UNL	С	NL	N	N/R	N				
2707 TURTLE CREEK DR	N/A	N	N L	Unknown	1960	Age of Home / Notified by Customer	U	U	С	U	N	N/R	N				
2910 BUTTONWOOD WALK	N/A	N	N L	Unknown	1969	Age of Home / Notified by Customer	U	UNL	С	NL	N	N/R	N				
2704 LARKSPUR LN	N/A	N	N L	Unknown	1960	Age of Home / Notified by Customer	U	U	С	U	N	N/R	N				
3606 LAUREL LN	N/A	N	N L	Unknown	1969	Age of Home / Notified by Customer	U	UNL	С	NL	N	N/R	N				
3300 WOODWORTH PL	N/A	N		Unknown		Age of Home / Notified by Customer	U	U	С	U	N	N/R	N				
3410 WOODWORTH PL	N/A	N		Unknown		Age of Home / Notified by Customer	U	U	С	U	N	N/R	N				
3406 CANNES CT	N/A	N		Unknown		Age of Home / Notified by Customer	U	UNL	С	NL	N	N/R	N				
3318 WOODWORTH PL	N/A	N		Unknown		Age of Home / Notified by Customer	U	U	C	U	N	N/R	N				
17501 OAKWOOD DR 17005 MAGNOLIA DR	N/A N/A	N		Unknown Unknown		Age of Home / Notified by Customer Age of Home / Notified by Customer	U	UNL	C	NL	N N	N/R N/R	N				
3402 WOODWORTH PL	N/A	N		Unknown		Age of Home / Notified by Customer Age of Home / Notified by Customer	U	UNL	<u> </u>	II	N	N/R	N N				
2804 CHERRYWOOD LN	N/A	N		Unknown		Age of Home / Notified by Customer	IJ	UNL	GRR	GRR	Y	4/30/2024	N				
16961 KEDZIE AVE	N/A	N		Unknown		Existing Records	U	L	L	L	N	4/30/2024	N				
17007 KEDZIE AVE	N/A	N		Unknown		Existing Records	U	L	L	L	N	4/30/2024	N				
3340 W 177TH ST	N/A	N	N U	Unknown	1946	Age of Home / Statistical Model	U	U	L	L	N	4/30/2024	N				
3300 W 183RD ST	N/A	N	N L	Unknown	1990	Age of Home / Statistical Model	U	UNL	L	L	N	4/30/2024	N				
3706 TAMARIND LN	N/A	N	N L	Unknown	1971	Age of Home / Statistical Model	U	UNL	L	L	N	4/30/2024	N				
18121 VERSAILLES LN	N/A	N	N L	Unknown	1973	Age of Home / Statistical Model	U	UNL	L	L	N	4/30/2024	N				
18161 VERSAILLES LN	N/A	N	N (Unknown		Age of Home / Statistical Model	υ	UNL	L	L	N	4/30/2024	N				
3712 GLYNWOOD LN	N/A	N		Unknown		Age of Home / Statistical Model	U	UNL	L	L	N	4/30/2024	N				
3619 PEACH GROVE LN	N/A	N		Unknown		Age of Home / Statistical Model	U	UNL	<u>L</u>	L	N 	4/30/2024	N				
18103 VERSAILLES LN	N/A	N		Jnknown		Age of Home / Statistical Model	U	UNL	_		N N	4/30/2024	N				
3706 GLYNWOOD LN 18135 VERSAILLES LN	N/A N/A	N		Unknown Unknown		Age of Home / Statistical Model Age of Home / Statistical Model	U	UNL	L	L	N	4/30/2024 4/30/2024	N N				
3608 WELLINGTON CT	N/A N/A	N		Unknown	+	Age of Home / Statistical Model Age of Home / Statistical Model	II	UNL	1	ı	N	4/30/2024	N				
17804 STONEBRIDGE DR	N/A	N		Unknown		Age of Home / Statistical Model	U	UNL	L	L	N	4/30/2024	N.				
18101 VERSAILLES LN	N/A	N		Jnknown		Age of Home / Statistical Model	U	UNL	L	L	N	4/30/2024	N				
17615 CENTRAL PARK AVE	N/A	N		Unknown		Age of Home / Statistical Model	U	UNL	L	L	N	4/30/2024	N				
3626 TAMARIND LN	N/A	N	N U	Unknown		Age of Home / Statistical Model	U	UNL	L	L	N	4/30/2024	N				
18515 MEADOW LN	N/A	N	N L	Unknown	1975	Age of Home / Statistical Model	U	UNL	L	L	N	4/30/2024	N				
3501 W 175TH ST	N/A	N	N L	Unknown	1946	Age of Home / Statistical Model	U	U	L	L	N	4/30/2024	N				
17504 CARRIAGEWAY DR	N/A	N	N L	Unknown		Age of Home / Statistical Model	U	UNL	L	L	N	4/30/2024	N				
18035 VERSAILLES LN	N/A	N	N L	Unknown		Age of Home / Statistical Model	U	UNL	L	L	N	4/30/2024	N				
3610 WELLINGTON CT	N/A	N		Unknown	+	Age of Home / Statistical Model	U	UNL	L	L	N	4/30/2024	N				
3209 CHARLEMAGNE AVE	N/A	N		Unknown		Age of Home / Statistical Model	U	UNL	L	L	N	4/30/2024	N				
17709 DOGWOOD LN	N/A	N		Unknown		Age of Home / Statistical Model	U	UNL	L	L	N	4/30/2024	N				
3616 COVENTRY CT	N/A N/A	N		Unknown		Age of Home / Statistical Model	U	UNL	L	L	N N	4/30/2024	N				
3211 CHARLEMAGNE AVE 17010 KEDZIE AVE	N/A N/A	N		Unknown Unknown	+	Age of Home / Statistical Model Age of Home / Statistical Model	II.	UNL	L	L	N	4/30/2024 4/30/2024	N				
17010 KEDZIE AVE 18537 MEADOW LN	N/A N/A	N		Unknown Unknown		Age of Home / Statistical Model Age of Home / Statistical Model	II	UNL	L.	1	N	4/30/2024	N N				
18537 MEADOW LN 18511 MEADOW LN	N/A N/A	N		Unknown	+	Age of Home / Statistical Model Age of Home / Statistical Model	IJ	UNL	L	L	N	4/30/2024	N				
3434 GOLFVIEW DR	N/A	N		Unknown		Age of Home / Statistical Model	U	UNL	L	L	N	4/30/2024	N.				
18452 CARRINGTON CT	N/A	N		Unknown		Age of Home / Statistical Model	U	UNL	L	L	N	4/30/2024	N				
3704 EDGEWATER DR	N/A	N		Unknown		Age of Home / Statistical Model	U	UNL	L	L	N	4/30/2024	N				
18112 VERSAILLES LN	N/A	N		Jnknown		Age of Home / Statistical Model	U	UNL	L	L	N	4/30/2024	N				
3313 HAZEL LN	N/A	N				<null> / Statistical Model</null>	U	U	L	L	N	4/30/2024	N				

											Was Galvanized						
Service Address	Lead and Copper Sample site number.	Is this a high-risk Facility or Area?	Identified Since Last			Source of Information Used for Service Line Identification	Gooseneck/ Pigtail	PWS-Owned Service Line Material	Customer Side Service Line Material	Classification for Entire Serivice Line	Service Line Material ever downstream of Lead?	Date Customer Notified of Lead Service Line	Was a Lead Service Line Previously Replaced at this Location?	Date Lead Service Line Replaced	Material of Service Line Replacement	Has the customer refused access to the property?	Date of customer waiver or IDPH notification, if customer refused access to property
3405 CANNES CT	N/A	N	N L	Jnknown	1978	Age of Home / Statistical Model	U	UNL	L	L	N	4/30/2024	N				
3801 VILLAGE DR	N/A	N		Jnknown		Age of Home / Statistical Model	U	UNL	L	L	N	4/30/2024	N				
18120 CHARLEMAGNE AVE	N/A	N	i i	Jnknown		Age of Home / Statistical Model	U	UNL	L	L	N	4/30/2024	N				
3504 MARSEILLE LN	N/A	N	N L	Jnknown	1976	Age of Home / Statistical Model	U	UNL	L	L	N	4/30/2024	N				
3951 W 183RD ST	N/A	N	N L	Jnknown	1996	Age of Home / Statistical Model	U	UNL	L	L	N	4/30/2024	N				
18507 RIVER RD	N/A	N	N L	Jnknown	1998	Age of Home / Statistical Model	U	UNL	L	L	N	4/30/2024	N				
18425 STONECREEK DR	N/A	N	N L	Jnknown		Age of Home / Statistical Model	U	UNL	L	L	N	4/30/2024	N				
18024 KEDZIE AVE	N/A	N	N L	Jnknown		Age of Home / Statistical Model	U	UNL	L	L	N	4/30/2024	N				
17517 CENTRAL PARK AVE	N/A	N		Jnknown		Age of Home / Statistical Model	U	UNL	L	L	N	4/30/2024	N				
3710 STREAMWOOD DR	N/A	N		Jnknown		Age of Home / Statistical Model	U	UNL	<u>L</u>	<u>L</u>	N	4/30/2024	N				
18566 MEADOW LN 3108 SHAGBARK LN	N/A N/A	N N		Jnknown Jnknown		Age of Home / Statistical Model Age of Home / Statistical Model	U	UNL	L	L	N	4/30/2024 4/30/2024	N				
3806 EDGEWATER DR	N/A	N		Jnknown		Age of Home / Statistical Model	li	UNL	1	1	N	4/30/2024	N				
18601 EMILY CT	N/A	N		Jnknown		<null> / Statistical Model</null>	U	II	1	1	N	4/30/2024	N				
3450 W 177TH ST	N/A	N		Jnknown		<null> / Statistical Model</null>	U	U	L	L	N	4/30/2024	N				
18504 RIVER RD	N/A	N	N L	Jnknown	1998	Age of Home / Statistical Model	U	UNL	L	L	N	4/30/2024	N				
3500 W 177TH ST	N/A	N	N L	Jnknown	1953	Age of Home / Statistical Model	U	U	L	L	N	4/30/2024	N				
18611 AUGUSTA LN	N/A	N	N L	Jnknown	2003	Age of Home / Statistical Model	U	UNL	L	L	N	4/30/2024	N				
18020 KEDZIE AVE	N/A	N	N L	Jnknown	1973	Age of Home / Statistical Model	U	UNL	L	L	N	4/30/2024	N				
3125 SHAGBARK LN	N/A	N	N L	Jnknown	1978	Age of Home / Statistical Model	U	UNL	L	L	N	4/30/2024	N				
3451 W 175TH ST	N/A	Υ	N L	Jnknown	Unknown	<null> / Statistical Model</null>	U	U	L	L	N	4/30/2024	N				
18119 ORLEANS DR	N/A	N	N L	Jnknown	1973	Age of Home / Statistical Model	U	UNL	L	L	N	4/30/2024	N				
18502 RIVER RD	N/A	N	N L	Jnknown		Age of Home / Statistical Model	U	UNL	L	L	N	4/30/2024	N				
17126 CENTRAL PARK AVE	N/A	N		Jnknown		Age of Home / Statistical Model	U	UNL	L	L	N	4/30/2024	N				
3700 STREAMWOOD DR	N/A	N 		Jnknown		Age of Home / Statistical Model	U	UNL	<u>L</u>		N	4/30/2024	N				
18115 ORLEANS DR	N/A	N 		Jnknown		Age of Home / Statistical Model	U	UNL		<u>.</u>	N	4/30/2024	N 				
17314 PEACH GROVE LN	N/A N/A	N N		Jnknown		Age of Home / Statistical Model	U	UNL		L	N	4/30/2024 4/30/2024	N				
18531 MEADOW LN 18104 VERSAILLES LN	N/A N/A	N N		Jnknown Jnknown		Age of Home / Statistical Model Age of Home / Statistical Model	U	UNL	L.	L L	N	4/30/2024	N N				
17220 PEACH GROVE LN	N/A	N		Jnknown		Age of Home / Statistical Model	U	LINI	1	1	N	4/30/2024	N				
18108 FOUNTAINEBLEAU DR	N/A	N		Jnknown		Age of Home / Statistical Model	U	UNL	L	L	N	4/30/2024	N				
18116 VERSAILLES LN	N/A	N	N L	Jnknown		Age of Home / Statistical Model	U	UNL	L	L	N	4/30/2024	N				
18106 FOUNTAINEBLEAU DR	N/A	N	N L	Jnknown	1976	Age of Home / Statistical Model	U	UNL	L	L	N	4/30/2024	N				
3501 MARSEILLE LN	N/A	N	N L	Jnknown	1978	Age of Home / Statistical Model	U	UNL	L	L	N	4/30/2024	N				
17306 PEACH GROVE LN	N/A	N	N L	Jnknown	1972	Age of Home / Statistical Model	U	UNL	L	L	N	4/30/2024	N				
18104 FOUNTAINEBLEAU DR	N/A	N	N L	Jnknown	1976	Age of Home / Statistical Model	U	UNL	L	L	N	4/30/2024	N				
17212 PEACH GROVE LN	N/A	N	N L	Jnknown	1973	Age of Home / Statistical Model	U	UNL	L	L	N	4/30/2024	N				
3538 GOLFVIEW DR	N/A	N	N L	Jnknown		Age of Home / Statistical Model	U	UNL	L	L	N	4/30/2024	N				
18624 GOLFVIEW DR	N/A	N		Jnknown		Age of Home / Statistical Model	U	UNL	L	L	N	4/30/2024	N				
3400 CANNES CT	N/A	N		Jnknown		Age of Home / Statistical Model	U	UNL	<u>L</u>	<u>L</u>	N	4/30/2024	N				
3110 SHAGBARK LN	N/A N/A	N		Jnknown		Age of Home / Statistical Model	U	UNL	L	L	N N	4/30/2024 4/30/2024	N N				
3703 VILLAGE DR 3626 PEACH GROVE LN	N/A N/A	N N		Jnknown Jnknown		Age of Home / Statistical Model Age of Home / Statistical Model	11	UNL	L.	L.	IN N	4/30/2024	N.				
18108 VERSAILLES LN	N/A N/A	N		Jnknown		Age of Home / Statistical Model Age of Home / Statistical Model	U	UNL	1	I.	N	4/30/2024	N				
3712 VILLAGE DR	N/A	N		Jnknown		Age of Home / Statistical Model	U	UNL	L	L	N	4/30/2024	N				
3803 STREAMWOOD DR	N/A	N		Jnknown		Age of Home / Statistical Model	U	UNL	L	L	N	4/30/2024	N				
3552 MARSEILLE LN	N/A	N		Jnknown	+	Age of Home / Statistical Model	U	UNL	L	L	N	4/30/2024	N				
18600 VILLAGE DR	N/A	N		Jnknown		<null> / Statistical Model</null>	U	U	L	L	N	4/30/2024	N				
18160 KEDZIE AVE	N/A	N	N L	Jnknown	1973	Age of Home / Statistical Model	U	UNL	L	L	N	4/30/2024	N				
3715 STREAMWOOD DR	N/A	N	N L	Jnknown	1995	Age of Home / Statistical Model	U	UNL	L	L	N	4/30/2024	N				
3600 ROBERT CT	N/A	N	N L	Jnknown	Unknown	<null> / Statistical Model</null>	U	U	L	L	N	4/30/2024	N				
18118 ORLEANS DR	N/A	N	N L	Jnknown	1974	Age of Home / Statistical Model	U	UNL	L	L	N	4/30/2024	N				
18602 EMILY CT	N/A	N		Jnknown	Unknown	<null> / Statistical Model</null>	U	U	L	L	N	4/30/2024	N				
3554 MARSEILLE LN	N/A	N		Jnknown		Age of Home / Statistical Model	U	UNL	L	L	N	4/30/2024	N				
3701 VILLAGE DR	N/A	N		Jnknown		Age of Home / Statistical Model	U	UNL	L	L	N	4/30/2024	N				
17941 LAWNDALE AVE	N/A	N 		Jnknown		Age of Home	U	U	L .	L .	N	4/30/2024	N				
17913 OLD TRAIL RD	N/A	N		Jnknown		Age of Home / Statistical Model	U	UNL	L	L	N	4/30/2024	N				
3403 CANNES CT	N/A N/A	IN N		Jnknown		Age of Home / Statistical Model <null> / Statistical Model</null>	11	UNL	L	ı	IN N	4/30/2024	IN N				
18604 EMILY CT 3546 MARSEILLE LN	N/A N/A	N		Jnknown Jnknown	Unknown 1976	<null> / Statistical Model Age of Home / Statistical Model</null>	U U	UNI	L	ı	N	4/30/2024 4/30/2024	N N				
3546 MARSEILLE LN 3553 MARSEILLE LN	N/A N/A	N		Jnknown	+	Age of Home / Statistical Model Age of Home / Statistical Model	II.	UNL	ı	I	N	4/30/2024	N				
3817 EDGEWATER DR	N/A	N N		Jnknown		Age of Home / Statistical Model	U	UNL	L	L	N	4/30/2024	N.				
3624 PEACH GROVE LN	N/A	N		Jnknown		Age of Home / Statistical Model	U	UNL	L	L	N	4/30/2024	N				
2222.0 0.10 12 21	1.4	1	r- 19		1370		1-	1	-	=	L.	., 30, 202 7					

											Was Galvanized						
Service Address	Lead and Copper Sample site number.	Is this a high-risk Facility or Area?	Identified Since Last			Source of Information Used for Service Line Identification	Gooseneck/ Pigtail	PWS-Owned Service Line Material	Customer Side Service Line Material	Classification for Entire Serivice Line	Service Line Material ever downstream of Lead?	Date Customer Notified of Lead Service Line	Was a Lead Service Line Previously Replaced at this Location?	Date Lead Service Line Replaced	Material of Service Line Replacement	Has the customer refused access to the property?	Date of customer waiver or IDPH notification, if customer refused access to property
17521 CENTRAL PARK AVE	N/A	N	l N	Unknown	2001	Age of Home / Statistical Model	U	UNL	L	L	N	4/30/2024	N				
3807 STREAMWOOD DR	N/A	N		Unknown		Age of Home / Statistical Model	U	UNL	L	L	N	4/30/2024	N				
3629 TAMARIND LN	N/A	N	N L	Unknown	1971	Age of Home / Statistical Model	U	UNL	L	L	N	4/30/2024	N				
17915 OLD TRAIL RD	N/A	N	N L	Unknown	1990	Age of Home / Statistical Model	U	UNL	L	L	N	4/30/2024	N				
3819 EDGEWATER DR	N/A	N	N L	Unknown	1995	Age of Home / Statistical Model	U	UNL	L	L	N	4/30/2024	N				
17850 KEDZIE AVE	N/A	N	N L	Unknown	1990	Age of Home / Statistical Model	U	UNL	L	L	N	4/30/2024	N				
3548 MARSEILLE LN	N/A	N	N L	Unknown		Age of Home / Statistical Model	U	UNL	L	L	N	4/30/2024	N				
3705 VILLAGE DR	N/A	N		Unknown		Age of Home / Statistical Model	U	UNL	L	L	N	4/30/2024	N				
3707 VILLAGE DR	N/A	N		Unknown		Age of Home / Statistical Model	U	UNL	L		N	4/30/2024	N				
3543 MARSEILLE LN	N/A N/A	N		Unknown		Age of Home / Statistical Model	U	UNL	L	L	N	4/30/2024 4/30/2024	N				
3418 MONTMARTE AVE 18106 VERSAILLES LN	N/A	N		Unknown Unknown		Age of Home / Statistical Model Age of Home / Statistical Model	U	UNL	L	L	N N	4/30/2024	N				
3702 VILLAGE DR	N/A	N		Unknown		Age of Home / Statistical Model	II	UNL	1		N	4/30/2024	N				
3701 TAMARIND LN	N/A	N		Unknown		Age of Home / Statistical Model	U	UNL	L	L	N	4/30/2024	N				
18603 AUGUSTA LN	N/A	N		Unknown		Age of Home / Statistical Model	U	UNL	L	L	N	4/30/2024	N				
3800 VILLAGE DR	N/A	N	N L	Unknown	1993	Age of Home / Statistical Model	U	UNL	L	L	N	4/30/2024	N				
17908 NORMANDY LN	N/A	N	N L	Unknown	1974	Age of Home / Statistical Model	U	UNL	L	L	N	4/30/2024	N				
3626 GLYNWOOD LN	N/A	N	N L	Unknown	1970	Age of Home / Statistical Model	U	UNL	L	L	N	4/30/2024	N				
3709 PEACH GROVE LN	N/A	N	N L	Unknown	1971	Age of Home / Statistical Model	U	UNL	L	L	N	4/30/2024	N				
18610 AUGUSTA LN	N/A	N	N L	Unknown	2001	Age of Home / Statistical Model	U	UNL	L	L	N	4/30/2024	N				
3815 EDGEWATER DR	N/A	N	N L	Unknown		Age of Home / Statistical Model	U	UNL	L	L	N	4/30/2024	N				
18162 KEDZIE AVE	N/A	N		Unknown		Age of Home / Statistical Model	U	UNL	L	L	N	4/30/2024	N				
18202 CHARLEMAGNE AVE	N/A	N		Unknown		Age of Home / Statistical Model	U	UNL	L		N	4/30/2024	N				
3622 PEACH GROVE LN	N/A	N		Unknown		Age of Home / Statistical Model	U 	UNL	L	<u>L</u>	N 	4/30/2024	N 				
18575 MEADOW LN 17814 OLD TRAIL RD	N/A N/A	N		Unknown		Age of Home / Statistical Model Age of Home / Statistical Model	U	UNL	L	L	N	4/30/2024 4/30/2024	N				
3708 VILLAGE DR	N/A	N		Unknown Unknown		Age of Home / Statistical Model	U	LINI	ı	L	N N	4/30/2024	N				
3803 VILLAGE DR	N/A	N		Unknown		Age of Home / Statistical Model	II	LINI	ı	I	N	4/30/2024	N				
3707 STREAMWOOD DR	N/A	N		Unknown		Age of Home / Statistical Model	U	UNL	L	L	N	4/30/2024	N				
17937 KEDZIE AVE	N/A	N	N L	Unknown	+	Age of Home / Statistical Model	U	UNL	L	L	N	4/30/2024	N				
3802 VILLAGE DR	N/A	N	N L	Unknown	1993	Age of Home / Statistical Model	U	UNL	L	L	N	4/30/2024	N				
3811 EDGEWATER DR	N/A	N	N L	Unknown	1993	Age of Home / Statistical Model	U	UNL	L	L	N	4/30/2024	N				
17010 LOCUST DR	N/A	N	N L	Unknown	1968	Age of Home / Statistical Model	U	UNL	L	L	N	4/30/2024	N				
18414 RIVER RD	N/A	N	N L	Unknown	1998	Age of Home / Statistical Model	U	UNL	L	L	N	4/30/2024	N				
3319 MONTMARTE AVE	N/A	N	N L	Unknown	1971	Age of Home / Statistical Model	U	UNL	L	L	N	4/30/2024	N				
3802 EDGEWATER DR	N/A	N		Unknown		Age of Home / Statistical Model	U	UNL	L	L	N	4/30/2024	N				
18122 VERSAILLES LN	N/A	N		Unknown	+	Age of Home / Statistical Model	U	UNL	L .	L	N	4/30/2024	N				
3816 CARRINGTON DR 3800 EDGEWATER DR	N/A N/A	N		Unknown		Age of Home / Statistical Model Age of Home / Statistical Model	U	UNL		L	N	4/30/2024 4/30/2024	N				
3814 CARRINGTON DR	N/A	N		Unknown Unknown		Age of Home / Statistical Model	U	UNL	L	L	N N	4/30/2024	N				
18538 MEADOW LN	N/A	N		Unknown		Age of Home / Statistical Model		LINI			N	4/30/2024	N				
3403 CHAMBORD LN	N/A	N		Unknown	+	Age of Home / Statistical Model	U	UNL	L	L	N	4/30/2024	N				
3713 STREAMWOOD DR	N/A	N		Unknown		Age of Home / Statistical Model	U	UNL	L	L	N	4/30/2024	N				
3805 VILLAGE DR	N/A	N	N U	Unknown	1993	Age of Home / Statistical Model	U	UNL	L	L	N	4/30/2024	N				
17611 CENTRAL PARK AVE	N/A	N	N L	Unknown	1995	Age of Home / Statistical Model	U	UNL	L	L	N	4/30/2024	N				
3601 GLYNWOOD LN	N/A	N	N L	Unknown	1971	Age of Home / Statistical Model	U	UNL	L	L	N	4/30/2024	N				
3818 STREAMWOOD DR	N/A	N	1 1	Unknown	+	Age of Home / Statistical Model	U	UNL	L	L	N	4/30/2024	N				
3701 PEACH GROVE LN	N/A	N		Unknown		Age of Home / Statistical Model	U	UNL	L	L	N	4/30/2024	N				
3621 PEACH GROVE LN	N/A	N		Unknown		Age of Home / Statistical Model	U	UNL	L	L	N	4/30/2024	N				
3609 TAMARIND LN	N/A	N		Unknown		Age of Home / Statistical Model	U	UNL	L	L	N	4/30/2024	N				
17505 KEDZIE AVE	N/A	N		Unknown	+	Age of Home / Statistical Model	U	UNL	L	L	N	4/30/2024	N				
3700 TAMARIND LN	N/A N/A	N		Unknown Unknown		Age of Home / Statistical Model Age of Home / Statistical Model	U	UNL	L	L	N N	4/30/2024 4/30/2024	N N				
3221 WOODWORTH PL 3605 TAMARIND LN	N/A N/A	N		Unknown Unknown		Age of Home / Statistical Model Age of Home / Statistical Model	II	UNL	ı	ı	N	4/30/2024	N				
16700 KEDZIE AVE	N/A	N		Unknown		Age of Home / Statistical Model	U	UNL	L	L	N	4/30/2024	N .				
3609 PEACH GROVE LN	N/A	N		Unknown	+	Age of Home / Statistical Model	U	UNL	L	L	N	4/30/2024	N				
3815 RIVER RD	N/A	N		Unknown		Age of Home / Statistical Model	U	UNL	L	L	N	4/30/2024	N				
3614 WHEELWOOD CT	N/A	N		Unknown		Age of Home / Statistical Model	U	UNL	L	L	N	4/30/2024	N				
17610 ARLINGTON LN	N/A	N		Unknown		Age of Home / Statistical Model	U	UNL	L	L	N	4/30/2024	N				
18451 STONECREEK DR	N/A	N		Unknown	1999	Age of Home / Statistical Model	U	UNL	L	L	N	4/30/2024	N				
3905 STREAMWOOD DR	N/A	N	N L	Unknown	1995	Age of Home / Statistical Model	U	UNL	L	L	N	4/30/2024	N				
17211 PEACH GROVE LN	N/A	N	N L	Unknown		Age of Home / Statistical Model	U	UNL	L	L	N	4/30/2024	N				
18102 FOUNTAINEBLEAU DR	N/A	N	N L	Unknown	1976	Age of Home / Statistical Model	U	UNL	L	L	N	4/30/2024	N				

											Was Galvanized						
Service Address	Lead and Copper Sample site	is this a high-risk			ear Customer de Service Line	Source of Information Used for Service Line	Gooseneck/	PWS-Owned Service	Customer Side Service Line	Classification for Entire Serivice	Service Line Material		Was a Lead Service Line Previously Replaced at		Material of Service Line	Has the customer refused access to the	Date of customer waiver or IDPH notification, if customer refused access
	number.	Facility or Area? Sul	ubmitted Inventory	Installed	was Installed	Identification	Pigtail	Line Material	Material	Line	ever downstream of Lead?	Service Line	this Location?	Replaced	Replacement	property?	to property
3810 STREAMWOOD DR	N/A	N N		Unknown	1996	Age of Home / Statistical Model	Ш	LINI	ı	ı	N	4/30/2024	N				
17211 SPRINGTIDE LN	N/A	N N		Unknown		Age of Home / Statistical Model	U	UNL	L	L.	N	4/30/2024	N				
17301 PEACH GROVE LN	N/A	N N		Unknown		Age of Home / Statistical Model	U	UNL	L	L	N	4/30/2024	N				
3547 MARSEILLE LN	N/A	N N		Unknown	1979	Age of Home / Statistical Model	U	UNL	L	L	N	4/30/2024	N				
3710 COTTONWOOD CT	N/A	N N		Unknown	1973	Age of Home / Statistical Model	U	UNL	L	L	N 4	4/30/2024	N				ı
17800 KEDZIE AVE	N/A	N N		Unknown	1976	Age of Home / Statistical Model	U	UNL	L	L	N	4/30/2024	N				1
9 CARRINGTON CT	N/A	N N		Unknown		Age of Home / Statistical Model	U	UNL	L	L	N 4	4/30/2024	N				
3701 STREAMWOOD DR	N/A	N N		Unknown		Age of Home / Statistical Model	U	UNL	L	L	N	4/30/2024	N				1
3611 TAMARIND LN	N/A	N N		Unknown		Age of Home / Statistical Model	U 	UNL	<u>L</u>	<u>L</u>	N 4	4/30/2024	N				
3703 STREAMWOOD DR 3611 PEACH GROVE LN	N/A N/A	N N		Unknown Unknown		Age of Home / Statistical Model Age of Home / Statistical Model	U	UNL	L	L	N A	4/30/2024 4/30/2024	N N				
17302 APPLE TREE DR	N/A	N N		Unknown		Age of Home / Statistical Model	П	LINI	ı	l .	N A	4/30/2024	N N				
18206 FOUNTAINEBLEAU DR	N/A	N N		Unknown		Age of Home / Statistical Model	U	UNL	L	L	N .	4/30/2024	N				
3504 LAUREL LN	N/A	Y N		Unknown		Age of Home / Statistical Model	U	UNL	L	L	N	4/30/2024	N				ĺ
3541 MARSEILLE LN	N/A	N N		Unknown	1978	Age of Home / Statistical Model	U	UNL	L	L	N .	4/30/2024	N				ĺ
17807 TANGLEWOOD CT	N/A	N N		Unknown	1975	Age of Home / Statistical Model	U	UNL	L	L	N	4/30/2024	N				
3608 TAMARIND LN	N/A	N N		Unknown	1971	Age of Home / Statistical Model	U	UNL	L	L	N .	4/30/2024	N				
3340 W 183RD ST	N/A	N N		Unknown		Age of Home / Statistical Model	U	UNL	L	L	N	4/30/2024	N				
3622 GLYNWOOD LN	N/A	N N		Unknown		Age of Home / Statistical Model	U	UNL	L	L	N 4	4/30/2024	N				
18240 KEDZIE AVE	N/A	N N		Unknown		Age of Home / Statistical Model	U	UNL	L	L	N .	4/30/2024	N				
3113 OAKWOOD DR	N/A	N N		Unknown		Age of Home / Statistical Model	U 	UNL	L .	<u>L</u>	N .	4/30/2024	N				
17402 APPLE TREE DR	N/A N/A	N N		Unknown		Age of Home / Statistical Model Age of Home / Statistical Model	U	UNL	L	L		4/30/2024	N N				
3430 W 183RD ST 3701 GLYNWOOD LN	N/A N/A	N N		Unknown		Age of Home / Statistical Model Age of Home / Statistical Model	11	LINI	L	<u> </u>	N A	4/30/2024 4/30/2024	N N				
3414 W 183RD ST	N/A	N N		Unknown		Age of Home / Statistical Model	11	LINI	1	1	N .	4/30/2024	N N				
3418 W 183RD ST	N/A	N N		Unknown		Age of Home / Statistical Model	U	UNL	L	L	N	4/30/2024	N				
3711 GLYNWOOD LN	N/A	N N		Unknown		Age of Home / Statistical Model	U	UNL	L	L	N	4/30/2024	N				1
3450 W 183RD ST	N/A	N N		Unknown	1989	Age of Home / Statistical Model	υ	UNL	L	L	N	4/30/2024	N				
2255 W 171ST ST	N/A	N N		Unknown	1964	Age of Home / Statistical Model	U	UNL	L	L	N	4/30/2024	N				ĺ
2181 W 171ST ST	N/A	N N		Unknown	1964	Age of Home / Statistical Model	U	UNL	L	L	N	4/30/2024	N				1
17711 OAKWOOD DR	N/A	N N		Unknown	1969	Age of Home / Statistical Model	U	UNL	L	L	N 4	4/30/2024	N				1
2239 W 171ST ST	N/A	N N		Unknown		Age of Home / Statistical Model	U	UNL	L	L	N	4/30/2024	N				1
2237 W 171ST ST	N/A	N N		Unknown		Age of Home / Statistical Model	U	UNL	L	L	N	4/30/2024	N				
2125 W 171ST ST	N/A	N N		Unknown		Age of Home / Statistical Model	U 	UNL	L .	L .	N	4/30/2024	N				1
3426 W 183RD ST 17718 GRANDVIEW DR	N/A N/A	N N		Unknown		Age of Home / Statistical Model Age of Home / Statistical Model	U	UNL	L	<u> </u>	N	4/30/2024 4/30/2024	N N				
3422 W 183RD ST	N/A N/A	N N		Unknown Unknown		Age of Home / Statistical Model Age of Home / Statistical Model	11	LINI	L.	<u>L</u>	N A	4/30/2024	N N				
3000 BUTTONWOOD WALK	N/A	N N		Unknown		Age of Home / Statistical Model	U	UNL	L	L.	N	4/30/2024	N				
17310 PEACH GROVE LN	N/A	N N		Unknown		Age of Home / Statistical Model	U	UNL	L	L	N	4/30/2024	N				
3420 W 183RD ST	N/A	N N		Unknown	1989	Age of Home / Statistical Model	U	UNL	L	L	N	4/30/2024	N				
2025 W 171ST ST	N/A	N N		Unknown	1965	Age of Home / Statistical Model	U	UNL	L	L	N .	4/30/2024	N				ĺ
2105 W 171ST ST	N/A	N N		Unknown	1961	Age of Home / Statistical Model	U	UNL	L	L	N	4/30/2024	N				
3705 GLYNWOOD LN	N/A	N N		Unknown		Age of Home / Statistical Model	U	UNL	L	L	N .	4/30/2024	N				ļ
2033 W 171ST ST	N/A	N N		Unknown		Age of Home / Statistical Model	U	UNL	L	L	1	4/30/2024	N				
17404 APPLE TREE DR	N/A	N N		Unknown		Age of Home / Statistical Model	U	UNL	L	L		4/30/2024	N				
2709 TURTLE CREEK DR	N/A	N N		Unknown		Age of Home / Statistical Model	U	U	L	L	N	4/30/2024	N				1
2149 W 171ST ST	N/A	N N		Unknown		Age of Home / Statistical Model	U	UNL	L	L	IN .	4/30/2024	N N				
17312 PEACH GROVE LN 2111 W 171ST ST	N/A N/A	N N		Unknown Unknown		Age of Home / Statistical Model Age of Home / Statistical Model	II	LINI	ı	ı	N	4/30/2024 4/30/2024	N.				
3704 WELLINGTON DR	N/A N/A	Y N		Unknown		Age of Home / Statistical Model Age of Home / Statistical Model	U	U	L	L	N I	4/30/2024	N				
2137 W 171ST ST	N/A	N N		Unknown		Age of Home / Statistical Model	U	UNL	L	L	1	4/30/2024	N				
3317 W 173RD ST	N/A	N N		Unknown		Age of Home / Statistical Model	U	U	L	L	N	4/30/2024	N				ĺ
2157 W 171ST ST	N/A	N N		Unknown		Age of Home / Statistical Model	U	UNL	L	L	N .	4/30/2024	N				
17305 PEACH GROVE LN	N/A	N N		Unknown	1971	Age of Home / Statistical Model	U	UNL	L	L	N .	4/30/2024	N				
2195 W 171ST ST	N/A	N N		Unknown	1964	Age of Home / Statistical Model	U	UNL	L	L	N .	4/30/2024	N				ļ
2165 W 171ST ST	N/A	N N		Unknown		Age of Home / Statistical Model	U	UNL	L	L		4/30/2024	N				
2189 W 171ST ST	N/A	N N		Unknown		Age of Home / Statistical Model	U	UNL	L	L	N	4/30/2024	N				
17404 WELLINGTON DR	N/A	N N		Unknown		Age of Home / Statistical Model	U	UNL	L	L	N .	4/30/2024	N				
18167 VERSAILLES LN	N/A	N N		Unknown		Age of Home / Statistical Model	U	UNL	L	L	N	4/30/2024	N				
3714 WELLINGTON DR	N/A N/A	N N		Unknown Unknown		Age of Home / Statistical Model Age of Home / Statistical Model	U II	UNL	L	L	N A	4/30/2024 4/30/2024	N N				
17513 KEDZIE AVE 3615 WELLINGTON CT	N/A N/A	N N		Unknown		Age of Home / Statistical Model Age of Home / Statistical Model	IJ	UNL	L	L	N A	4/30/2024 4/30/2024	N N				
3707 TAMARIND LN	N/A	N N		Unknown		Age of Home / Statistical Model	U	UNL	L	L		4/30/2024	N				
2.0. IVINIVIIIO FIA	IN/A	IN IN		OTIKHOWH	15/1	nge of Home / Statistical Model	lo.	IONE	L	-	[·*	7/ 30/ 2024	19	I	L		l

	Lead and Copper	Is this a high-risk				Source of Information Used for Service Line	Gooseneck/	PWS-Owned Service	Customer Side	Classification for	Was Galvanized Service Line Material		Was a Lead Service Line	Date Lead Service Line	Material of Service Line	Has the customer	Date of customer waiver or IDPH notification, if
Service Address	Sample site number.	Facility or Area?	Identified Since Last	Service Line was Installed	Side Service Line was Installed	Identification	Pigtail	Line Material	Service Line Material	Entire Serivice Line	ever downstream of	Notified of Lead Service Line	Previously Replaced at this Location?	Replaced	Replacement	refused access to the property?	customer refused access to property
											Lead?						, .,,
17511 KEDZIE AVE	N/A	N	N	Unknown	1975	Age of Home / Statistical Model	U	UNL	L	L	N	4/30/2024	N				
17571 KEDZIE AVE	N/A	N	N	Unknown		Age of Home / Statistical Model	U	UNL	L	L	N	4/30/2024	N				
17400 WELLINGTON DR	N/A	N	N	Unknown		Age of Home / Statistical Model	U	UNL	L	L	N	4/30/2024	N				
2127 W 171ST ST 3709 WELLINGTON DR	N/A N/A	N	N	Unknown		Age of Home / Statistical Model Age of Home / Statistical Model	U II	UNL		L .	N N	4/30/2024 4/30/2024	N				
18133 VERSAILLES LN	N/A	N	N	Unknown		Age of Home / Statistical Model	U	UNL	L	L	N	4/30/2024	N				
18164 KEDZIE AVE	N/A	N	N	Unknown		Age of Home / Statistical Model	U	UNL	L	L	N	4/30/2024	N				
18165 VERSAILLES LN	N/A	N	N	Unknown	1973	Age of Home / Statistical Model	U	UNL	L	L	N	4/30/2024	N				
18142 KEDZIE AVE	N/A	N	N	Unknown		Age of Home / Statistical Model	U	UNL	L	L	N	4/30/2024	N				
18166 KEDZIE AVE	N/A	N	N	Unknown		Age of Home / Statistical Model	U	UNL	L	L	N	4/30/2024	N				
18163 VERSAILLES LN 17575 KEDZIE AVE	N/A N/A	N	N	Unknown		Age of Home / Statistical Model Age of Home / Statistical Model	U	UNL	L	L	N	4/30/2024 4/30/2024	N				
2716 CHERRYWOOD LN	N/A	N	N	Unknown		Age of Home / Statistical Model	U	U	L	L	N	4/30/2024	N				
17719 GRANDVIEW DR	N/A	N	N	Unknown		Age of Home / Statistical Model	U	UNL	L	L	N	4/30/2024	N				
17805 GRANDVIEW DR	N/A	N	N	Unknown	1962	Age of Home / Statistical Model	U	UNL	L	L	N	4/30/2024	N				
2806 CHERRYWOOD LN	N/A	N	N	Unknown	1960	Age of Home / Statistical Model	U	U	L	L	N	4/30/2024	N				
2712 LARKSPUR LN	N/A	N	N	Unknown		Age of Home / Statistical Model	U	U	L	L	N	4/30/2024	N				
2800 LARKSPUR LN	N/A	N	N	Unknown		Age of Home / Statistical Model	U	UNL 	L	<u>L</u>	N 	4/30/2024	N				
17000 NOVAK DR 2912 GREENWOOD RD	N/A N/A	N	N	Unknown	Unknown 1971	<null> / Statistical Model Age of Home / Statistical Model</null>	II	UNI	L .	ı	N	4/30/2024 4/30/2024	N N				
17006 NOVAK DR	N/A	N	N	Unknown	Unknown	Age of Home / Statistical Model <null> / Statistical Model</null>	U	U	L	L	N	4/30/2024	N				
16918 MAGNOLIA DR	N/A	N	N	Unknown		Age of Home / Statistical Model	U	UNL	L	L	N	4/30/2024	N				
3610 TAMARIND LN	N/A	N	N	Unknown		Age of Home / Statistical Model	U	UNL	L	L	N	4/30/2024	N				
3624 TAMARIND LN	N/A	N	N	Unknown	1971	Age of Home / Statistical Model	U	UNL	L	L	N	4/30/2024	N				
3621 TAMARIND LN	N/A	N	N	Unknown	1971	Age of Home / Statistical Model	U	UNL	L	L	N	4/30/2024	N				
3704 PEACH GROVE LN	N/A	N	N	Unknown		Age of Home / Statistical Model	U	UNL	L	L	N	4/30/2024	N				
3606 PEACH GROVE LN	N/A	N	N	Unknown		Age of Home / Statistical Model	U	UNL	L		N	4/30/2024	N				
3623 TAMARIND LN 17216 PEACH GROVE LN	N/A N/A	N	N	Unknown		Age of Home / Statistical Model Age of Home / Statistical Model	U	UNL	L	L	N	4/30/2024 4/30/2024	N				
3602 WELLINGTON CT	N/A	N	N	Unknown		Age of Home / Statistical Model	u u	UNL	L	L	N	4/30/2024	N				
17206 PEACH GROVE LN	N/A	N	N	Unknown		Age of Home / Statistical Model	U	UNL	L	L	N	4/30/2024	N				
3700 PEACH GROVE LN	N/A	N	N	Unknown	1971	Age of Home / Statistical Model	U	UNL	L	L	N	4/30/2024	N				
3627 PEACH GROVE LN	N/A	N	N	Unknown	1971	Age of Home / Statistical Model	U	UNL	L	L	N	4/30/2024	N				
3622 TAMARIND LN	N/A	N	N	Unknown		Age of Home / Statistical Model	U	UNL	L	L	N	4/30/2024	N				
3613 TAMARIND LN	N/A	N	N	Unknown		Age of Home / Statistical Model	U	UNL	L	<u>L</u>	N	4/30/2024	N				
17219 PEACH GROVE LN 2131 W 171ST ST	N/A N/A	N	N	Unknown		Age of Home / Statistical Model Age of Home / Statistical Model	U	UNL	L	L	N	4/30/2024 4/30/2024	N				
2129 W 171ST ST	N/A	N	N	Unknown		Age of Home / Statistical Model	U	UNL	L	L	N	4/30/2024	N				
2109 W 171ST ST	N/A	N	N	Unknown		Age of Home / Statistical Model	U	UNL	L	L	N	4/30/2024	N				
2177 W 171ST ST	N/A	N	N	Unknown	1964	Age of Home / Statistical Model	U	UNL	L	L	N	4/30/2024	N				
2187 W 171ST ST	N/A	N	N	Unknown	1966	Age of Home / Statistical Model	U	UNL	L	L	N	4/30/2024	N				
2101 W 171ST ST	N/A	N	N	Unknown		Age of Home / Statistical Model	U	UNL	L	L	N	4/30/2024	N				
2171 W 171ST ST	N/A	N	N	Unknown		Age of Home / Statistical Model	U	UNL	L	L	N	4/30/2024	N				
2133 W 171ST ST 2147 W 171ST ST	N/A N/A	N	N	Unknown		Age of Home / Statistical Model Age of Home / Statistical Model	U	UNL	L	L	N	4/30/2024 4/30/2024	N				
2113 W 171ST ST	N/A N/A	N	N	Unknown		Age of Home / Statistical Model Age of Home / Statistical Model	U	UNL	L	L	N	4/30/2024	N				
3610 PEACH GROVE LN	N/A	N	N	Unknown		Age of Home / Statistical Model	U	UNL	L	L	N	4/30/2024	N				
3606 WELLINGTON CT	N/A	N	N	Unknown		Age of Home / Statistical Model	U	UNL	L	L	N	4/30/2024	N				
3318 TULIP DR	N/A	Υ	N	Unknown		Age of Home / Statistical Model	U	UNL	L	L	N	4/30/2024	N				
2231 W 171ST ST	N/A	N	N	Unknown		Age of Home / Statistical Model	U	UNL	L	L	N	4/30/2024	N				
2167 W 171ST ST	N/A	N	N	Unknown		Age of Home / Statistical Model	U	UNL	L .	L .	N 	4/30/2024	N				
2233 W 171ST ST	N/A N/A	N	N	Unknown		Age of Home / Statistical Model Age of Home / Statistical Model	U	UNL	L	L	N	4/30/2024	N				
2169 W 171ST ST 2185 W 171ST ST	N/A N/A	N	N	Unknown		Age of Home / Statistical Model Age of Home / Statistical Model	U	UNL	L	L	N	4/30/2024 4/30/2024	N				
2243 W 171ST ST	N/A	N	N	Unknown		Age of Home / Statistical Model	U	UNL	L	L	N	4/30/2024	N				
2261 W 171ST ST	N/A	N	N	Unknown		Age of Home / Statistical Model	U	UNL	L	L	N	4/30/2024	N				
2205 W 171ST ST	N/A	N	N	Unknown	1964	Age of Home / Statistical Model	U	UNL	L	L	N	4/30/2024	N				
2191 W 171ST ST	N/A	N	N	Unknown		Age of Home / Statistical Model	U	UNL	L	L	N	4/30/2024	N				
5 E CARRIAGEWAY DR	N/A	N	N	Unknown	Unknown	<null> / Statistical Model</null>	U	U	L	L	N	4/30/2024	N				
2173 W 171ST ST	N/A	N	N	Unknown		Age of Home / Statistical Model	U	UNL	L	L	N	4/30/2024	N				
1735 W 170TH ST 2720 CHERRYWOOD LN	N/A N/A	N	N	Unknown		Age of Home / Statistical Model Age of Home / Statistical Model	II	U	I	I	N	4/30/2024 4/30/2024	N				
2247 W 171ST ST	N/A	N	N	Unknown		Age of Home / Statistical Model	U	UNL	L	L	N	4/30/2024	N				
1/10.0.	1.4	1.,	1.	J.III.IOWIII	1504		-		_	-	1	., 50, 2527					

Service Address	Lead and Copper Sample site number.	Is this a high-risk Facility or Area?	Service Line Newly You Identified Since Last S Submitted Inventory			Source of Information Used for Service Line Identification	Gooseneck/ Pigtail	PWS-Owned Service Line Material	Customer Side Service Line Material	Classification for Entire Serivice Line	Was Galvanized Service Line Material ever downstream of Lead?		Was a Lead Service Line Previously Replaced at this Location?	Date Lead Service Line Replaced	Material of Service Line Replacement	Has the customer refused access to the property?	Date of customer waiver or IDPH notification, if customer refused access to property
2159 W 171ST ST	N/A	N	N U	nknown	1964	Age of Home / Statistical Model	U	UNL	L	L	N	4/30/2024	N				
2241 W 171ST ST	N/A	N		nknown		Age of Home / Statistical Model	U	UNL	L	L	N	4/30/2024	N				
2203 W 171ST ST	N/A N/A	N		nknown		Age of Home / Statistical Model Age of Home / Statistical Model	U 	UNL	L .		N	4/30/2024 4/30/2024	N				
2103 W 171ST ST 2215 W 171ST ST	N/A	N		nknown		Age of Home / Statistical Model Age of Home / Statistical Model	11	UNL	L	L	N	4/30/2024	N N				
2117 W 171ST ST	N/A	N		nknown		Age of Home / Statistical Model	U	UNL	L	L	N	4/30/2024	N				
2161 W 171ST ST	N/A	N	N U	nknown		Age of Home / Statistical Model	U	UNL	L	L	N	4/30/2024	N				
16700 PARK AVE	N/A	N	N U	nknown	Unknown	<null> / Statistical Model</null>	U	U	L	L	N	4/30/2024	N				
2139 W 171ST ST	N/A	N	N U	nknown	1961	Age of Home / Statistical Model	U	UNL	L	L	N	4/30/2024	N				
2221 W 171ST ST	N/A	N	N U	nknown	1964	Age of Home / Statistical Model	U	UNL	L	L	N	4/30/2024	N				
2209 W 171ST ST	N/A	N		nknown	1964	Age of Home / Statistical Model	U	UNL	L	L	N	4/30/2024	N				
16752 PARK AVE	N/A	N		nknown		Age of Home / Statistical Model	U	UNL	L	L	N	4/30/2024	N				
2151 W 171ST ST	N/A	N		nknown		Age of Home / Statistical Model	U 	UNL	<u>L</u>	L L	N	4/30/2024	N				
2225 W 171ST ST	N/A	N		nknown		Age of Home / Statistical Model	U 	UNL		<u>L</u>	N	4/30/2024	N				
2163 W 171ST ST 2207 W 171ST ST	N/A N/A	N		nknown		Age of Home / Statistical Model Age of Home / Statistical Model	U	UNL			N	4/30/2024 4/30/2024	N				
2801 CHERRYWOOD LN	N/A	N		nknown		Age of Home / Statistical Model	11	UNL	ı	L	N	4/30/2024	N				
2253 W 171ST ST	N/A	N		nknown		Age of Home / Statistical Model	U	UNL	L	L	N	4/30/2024	N .				
2229 W 171ST ST	N/A	N		nknown		Age of Home / Statistical Model	U	UNL	L	L	N	4/30/2024	N				
17402 WELLINGTON DR	N/A	N		nknown	1971	Age of Home / Statistical Model	U	UNL	L	L	N	4/30/2024	N				
2115 W 171ST ST	N/A	N	N U	nknown	1961	Age of Home / Statistical Model	U	UNL	L	L	N	4/30/2024	N				
2141 W 171ST ST	N/A	N	N U	nknown	1961	Age of Home / Statistical Model	U	UNL	L	L	N	4/30/2024	N				
2017 W 171ST ST	N/A	N	N U	nknown	1963	Age of Home / Statistical Model	U	UNL	L	L	N	4/30/2024	N				
2107 W 171ST ST	N/A	N	N U	nknown	1961	Age of Home / Statistical Model	U	UNL	L	L	N	4/30/2024	N				
2145 W 171ST ST	N/A	N	N U	nknown		Age of Home / Statistical Model	U	UNL	L	L	N	4/30/2024	N				
2179 W 171ST ST	N/A	N		nknown		Age of Home / Statistical Model	U	UNL	L	L	N	4/30/2024	N				
3706 PEACH GROVE LN	N/A	N		nknown		Age of Home / Statistical Model	U 	UNL	<u>L</u>	L	N	4/30/2024	N				
3631 GLYNWOOD LN	N/A N/A	N		nknown		Age of Home / Statistical Model	U	UNL	L	L	N	4/30/2024 4/30/2024	N				
3625 TAMARIND LN 2201 W 171ST ST	N/A	N		nknown		Age of Home / Statistical Model Age of Home / Statistical Model	П	UNL	L	<u> </u>	N	4/30/2024	N N				
3611 W 183RD ST	N/A	N			Unknown	<null> / Statistical Model</null>	U	II	ı	<u> </u>	N	4/30/2024	N				
2227 W 1715T ST	N/A	N		nknown		Age of Home / Statistical Model	U	UNL	L	L	N	4/30/2024	N				
3470 W 183RD ST	N/A	N		nknown		Age of Home / Statistical Model	U	UNL	L	L	N	4/30/2024	N				
3417 MONTMARTE AVE	N/A	N	N U	nknown	1974	Age of Home / Statistical Model	U	UNL	L	L	N	4/30/2024	N				
2223 W 171ST ST	N/A	N	N U	nknown	1964	Age of Home / Statistical Model	U	UNL	L	L	N	4/30/2024	N				
3629 W 183RD ST	N/A	N	N U	nknown	Unknown	<null> / Statistical Model</null>	U	U	L	L	N	4/30/2024	N				
2217 W 171ST ST	N/A	N	N U	nknown	1964	Age of Home / Statistical Model	U	UNL	L	L	N	4/30/2024	N				
3671 W 183RD ST	N/A	N		nknown	Unknown	<null> / Statistical Model</null>	U	U	L	L	N	4/30/2024	N				
18100 VERSAILLES LN	N/A	N		nknown		Age of Home / Statistical Model	U	UNL	L	L	N	4/30/2024	N				
2249 W 171ST ST	N/A	N		nknown		Age of Home / Statistical Model	U 	UNL		<u>L</u>	N	4/30/2024	N				
3651 W 183RD ST	N/A N/A	N			Unknown	<null> / Statistical Model Age of Home / Statistical Model</null>	U	UNI		L	N	4/30/2024	N				
2219 W 171ST ST 2800 CHERRYWOOD LN	N/A N/A	N		nknown		Age of Home / Statistical Model Age of Home / Statistical Model	II	U	1	1	N	4/30/2024 4/30/2024	N				
3691 W 183RD ST	N/A	N				<null> / Statistical Model</null>	U	U	L	L	N	4/30/2024	N .				
2245 W 171ST ST	N/A	N		nknown		Age of Home / Statistical Model	U	UNL	L	L	N	4/30/2024	N				
3649 W 183RD ST	N/A	N				<null> / Statistical Model</null>	U	U	L	L	N	4/30/2024	N				
2251 W 171ST ST	N/A	N	N U	nknown	1964	Age of Home / Statistical Model	U	UNL	L	L	N	4/30/2024	N				
3601 W 183RD ST	N/A	N	N U	nknown	Unknown	<null> / Statistical Model</null>	U	U	L	L	N	4/30/2024	N				
2211 W 171ST ST	N/A	N	N U	nknown	1964	Age of Home / Statistical Model	U	UNL	L	L	N	4/30/2024	N				
2701 TURTLE CREEK DR	N/A	N		nknown		Age of Home / Statistical Model	U	U	L	L	N	4/30/2024	N				
2259 W 171ST ST	N/A	N		nknown		Age of Home / Statistical Model	U	UNL	L	L	N	4/30/2024	N				
2183 W 171ST ST	N/A	N		nknown		Age of Home / Statistical Model	U	UNL	<u>L</u>		N	4/30/2024	N				
2600 W 171ST ST	N/A N/A	N			Unknown	<null> / Statistical Model Age of Home / Statistical Model</null>	U	UNL	L	L	N	4/30/2024 4/30/2024	N N				
2143 W 171ST ST 1665 W 167TH ST	N/A N/A	N		nknown		Age of Home / Statistical Model Age of Home / Statistical Model	II	U	ı	ı	N	4/30/2024	N				
2123 W 171ST ST	N/A	N		nknown		Age of Home / Statistical Model	U	UNL	L	L	N	4/30/2024	N.				
2213 W 171ST ST	N/A	N		nknown		Age of Home / Statistical Model	U	UNL	L	L	N	4/30/2024	N				
1701 W 167TH ST	N/A	Υ				<null></null>	U	U	U	U	N	N/R	N				
17711 GRANDVIEW DR	N/A	N	t	nknown		Age of Home / Statistical Model	U	UNL	UNL	NL	N	N/R	N				
3430 MAPLE LN	N/A	N		nknown		Age of Home / Statistical Model	U	UNL	UNL	NL	N	N/R	N				
2908 BUTTONWOOD WALK	N/A	N	N U	nknown	1969	Age of Home / Statistical Model	U	UNL	UNL	NL	N	N/R	N				
3413 HAZEL LN	N/A	N	N U	nknown		Age of Home / Statistical Model	U	UNL	UNL	NL	N	N/R	N				
17115 LINDEN DR	N/A	N	N U	nknown	1971	Age of Home / Statistical Model	U	UNL	UNL	NL	N	N/R	N				

	Lead and Copper	Is this a high-risk			ear Customer	Source of Information Used for Service Line	Gooseneck/	PWS-Owned Service	Customer Side	Classification for	Was Galvanized Service Line Material		Was a Lead Service Line	Date Lead Service Line	Material of Service Line	Has the customer	Date of customer waiver or IDPH notification, if
Service Address	Sample site number.	Facility or Area?	Identified Since Last Submitted Inventory	Service Line was Sic	de Service Line was Installed	Identification	Pigtail	Line Material	Service Line Material	Entire Serivice Line	ever downstream of	Notified of Lead Service Line	Previously Replaced at this Location?	Replaced	Replacement	refused access to the property?	customer refused access to property
											Lead?						
2814 KNOLLWOOD PL	N/A	N	N	Unknown	1961	Age of Home / Statistical Model	U	UNL	UNL	NL	N	N/R	N				
3410 BIRCHWOOD DR	N/A	N	N	Unknown		Age of Home / Statistical Model	U	UNL	UNL	NL	N	N/R	N				
2621 TURTLE CREEK DR	N/A	N	N	Unknown		Age of Home / Statistical Model	U	U	UNL	U	N	N/R	N				
17306 APPLE TREE DR 3324 LAUREL LN	N/A N/A	N N	N N	Unknown		Age of Home / Statistical Model Age of Home / Statistical Model	U II	LINI	UNL	NI.	N N	N/R N/R	N				
17310 BURR OAK LN	N/A	N	N	Unknown		Age of Home / Statistical Model	U	UNL	UNL	NL	N	N/R	N				
17700 OAKWOOD DR	N/A	N	N	Unknown	1961	Age of Home / Statistical Model	U	UNL	UNL	NL	N	N/R	N				
17117 LINDEN DR	N/A	N	N	Unknown	1962	Age of Home / Statistical Model	U	UNL	UNL	NL	N	N/R	N				
17021 PINE CT	N/A	N	N	Unknown		Age of Home / Statistical Model	U	UNL	UNL	NL	N	N/R	N				
17713 DOGWOOD LN	N/A	N	N	Unknown		Age of Home / Statistical Model	U	UNL	UNL	NL	N	N/R	N				
17800 GRANDVIEW DR 17709 PEBBLEWOOD LN	N/A N/A	N	N	Unknown		Age of Home / Statistical Model Age of Home / Statistical Model	U	UNL	UNL	NL	N	N/R N/R	N				
2718 TURTLE CREEK DR	N/A N/A	N	N N	Unknown		Age of Home / Statistical Model	U U	II	LINI	II	N	N/R	N				
17810 DOGWOOD LN	N/A	N	N	Unknown		Age of Home / Statistical Model	U	UNL	UNL	NL	N	N/R	N				
3211 W 172ND CT	N/A	N	N	Unknown	1970	Age of Home / Statistical Model	U	UNL	UNL	NL	N	N/R	N				
2715 KNOLLWOOD PL	N/A	N	N	Unknown	1961	Age of Home / Statistical Model	U	UNL	UNL	NL	N	N/R	N				
3205 WOODWORTH PL	N/A	N	N	Unknown	1960	Age of Home / Statistical Model	U	U	UNL	U	N	N/R	N				
2711 KNOLLWOOD PL	N/A	N	N	Unknown		Age of Home / Statistical Model	U	U	UNL	U	N	N/R	N				
3305 LAUREL LN	N/A	N	N	Unknown		Age of Home / Statistical Model	U	UNL	UNL	NL	N	N/R	N				1
3518 BIRCHWOOD DR 17617 GRANDVIEW DR	N/A N/A	N	N N	Unknown		Age of Home / Statistical Model Age of Home / Statistical Model	U II	LINI	UNL	NI	N N	N/R N/R	N				
3312 LAUREL LN	N/A	N	N	Unknown		Age of Home / Statistical Model	U	UNL	UNL	NL	N	N/R	N				
3501 MAPLE LN	N/A	N	N	Unknown		Age of Home / Statistical Model	U	UNL	UNL	NL	N	N/R	N				ĺ
3613 WELLINGTON CT	N/A	N	N	Unknown	1971	Age of Home / Statistical Model	U	UNL	UNL	NL	N	N/R	N				
3007 BUTTONWOOD WALK	N/A	N	N	Unknown	1970	Age of Home / Statistical Model	U	UNL	UNL	NL	N	N/R	N				1
17804 PEBBLEWOOD LN	N/A	N	N	Unknown		Age of Home / Statistical Model	U	UNL	UNL	NL	N	N/R	N				
3413 BIRCHWOOD DR	N/A	N	N	Unknown		Age of Home / Statistical Model	U	UNL	UNL	NL	N	N/R	N				
3411 BIRCHWOOD DR	N/A N/A	N	N N	Unknown		Age of Home / Statistical Model Age of Home / Statistical Model	U 	UNL	UNL	NL	N	N/R	N				
3617 WELLINGTON CT 2709 KNOLLWOOD PL	N/A N/A	N	N N	Unknown		Age of Home / Statistical Model Age of Home / Statistical Model	11	LINI	UNL	NL	N N	N/R N/R	N				
3419 CHESTNUT DR	N/A	N	N	Unknown		Age of Home / Statistical Model	U	UNL	UNL	NL	N	N/R	N				
3629 GLYNWOOD LN	N/A	N	N	Unknown		Age of Home / Statistical Model	U	UNL	UNL	NL	N	N/R	N				
17723 DOGWOOD LN	N/A	N	N	Unknown	1962	Age of Home / Statistical Model	U	UNL	UNL	NL	N	N/R	N				
3405 WOODWORTH PL	N/A	N	N	Unknown	1960	Age of Home / Statistical Model	U	U	UNL	U	N	N/R	N				1
3411 HAZEL LN	N/A	N	N	Unknown		Age of Home / Statistical Model	U	UNL	UNL	NL	N	N/R	N				1
17011 CENTRAL PARK AVE	N/A	N	N	Unknown		Age of Home / Statistical Model	U	UNL	UNL	NL 	N	N/R	N				
17213 ELM DR 3209 BIRCHWOOD DR	N/A N/A	N	N	Unknown		Age of Home / Statistical Model Age of Home / Statistical Model	U	UNL	UNL	NL	N	N/R N/R	N				1
17003 MAGNOLIA DR	N/A N/A	N N	N N	Unknown		Age of Home / Statistical Model	U II	LINI	LINI	NI.	N N	N/R	N				
3307 HICKORY LN	N/A	N	N	Unknown		Age of Home / Statistical Model	U	U	UNL	U	N	N/R	N				
17006 CENTRAL PARK AVE	N/A	N	N	Unknown		Age of Home / Statistical Model	U	UNL	UNL	NL	N	N/R	N				
3404 HICKORY LN	N/A	N	N	Unknown	1960	Age of Home / Statistical Model	U	U	UNL	U	N	N/R	N	-			
3607 PEACH GROVE LN	N/A	N	N	Unknown	1971	Age of Home / Statistical Model	U	UNL	UNL	NL	N	N/R	N				
17618 OAKWOOD DR	N/A	N	N	Unknown		Age of Home / Statistical Model	U	UNL	UNL	NL	N	N/R	N				
17115 CENTRAL PARK AVE	N/A	N	N	Unknown		Age of Home / Statistical Model	U	UNL	UNL	NL	N	N/R	N				
3521 BIRCHWOOD DR 3417 CHESTNUT DR	N/A N/A	N	N	Unknown		Age of Home / Statistical Model Age of Home / Statistical Model	II .	LINI	LINI	NI	N	N/R N/R	N N				
17004 LOCUST DR	N/A	N	N	Unknown		Age of Home / Statistical Model	U	UNL	UNL	NL	N	N/R	N				
16914 MAGNOLIA DR	N/A	N	N	Unknown		Age of Home / Statistical Model	U	UNL	UNL	NL	N	N/R	N				
3206 W 172ND CT	N/A	N	N	Unknown		Age of Home / Statistical Model	U	UNL	UNL	NL	N	N/R	N	-			
3615 LAUREL LN	N/A	N	N	Unknown	1968	Age of Home / Statistical Model	U	UNL	UNL	NL	N	N/R	N				1
3603 GLYNWOOD LN	N/A	N	N	Unknown		Age of Home / Statistical Model	U	UNL	UNL	NL	N	N/R	N				
16918 CENTRAL PARK AVE	N/A	N	N	Unknown		Age of Home / Statistical Model	U	UNL	UNL	NL	N	N/R	N				
3214 BIRCHWOOD DR 3209 WOODWORTH PL	N/A N/A	N	N	Unknown		Age of Home / Statistical Model Age of Home / Statistical Model	U	UNL	UNL	NL	N	N/R N/R	N				
3620 TAMARIND LN	N/A N/A	N	N	Unknown		Age of Home / Statistical Model Age of Home / Statistical Model	IJ	UNL	UNL	NL	N	N/R	N				
2807 KNOLLWOOD PL	N/A	N	N	Unknown		Age of Home / Statistical Model	U	UNL	UNL	NL	N	N/R	N				
3409 BIRCHWOOD DR	N/A	N	N	Unknown		Age of Home / Statistical Model	U	UNL	UNL	NL	N	N/R	N				
3321 TULIP DR	N/A	N	N	Unknown	1966	Age of Home / Statistical Model	U	UNL	UNL	NL	N	N/R	N				
17709 GRANDVIEW DR	N/A	N	N	Unknown		Age of Home / Statistical Model	U	UNL	UNL	NL	N	N/R	N				
3205 W 172ND CT	N/A	N	N	Unknown		Age of Home / Statistical Model	U	UNL	UNL	NL	N	N/R	N				
17013 CENTRAL PARK AVE	N/A	N	N	Unknown		Age of Home / Statistical Model	U	UNL	UNL	NL	N	N/R	N				
17622 OAKWOOD DR	N/A	N	N	Unknown	1961	Age of Home / Statistical Model	U	UNL	UNL	NL	N	N/R	N				1

Service Address	Lead and Copper Sample site number.	Is this a high-risk Facility or Area?	Identified Since Last S			Source of Information Used for Service Line Identification	Gooseneck/ Pigtail	PWS-Owned Service Line Material	Customer Side Service Line Material	Classification for Entire Serivice Line	Was Galvanized Service Line Material ever downstream of Lead?		Was a Lead Service Line Previously Replaced at this Location?	Date Lead Service Line Replaced	Material of Service Line Replacement	Has the customer refused access to the property?	Date of customer waiver or IDPH notification, if customer refused access to property
17014 ELM DR	N/A	N	N Ui	nknown	1965	Age of Home / Statistical Model	U	UNL	UNL	NL	N	N/R	N				
3517 BIRCHWOOD DR	N/A	N	N U	nknown	1970	Age of Home / Statistical Model	U	UNL	UNL	NL	N	N/R	N				
17003 PINE CT	N/A	N	N Ui	nknown		Age of Home / Statistical Model	U	UNL	UNL	NL	N	N/R	N				
3605 PEACH GROVE LN	N/A	N	N U	nknown		Age of Home / Statistical Model	U	UNL	UNL	NL	N	N/R	N				
3312 HAZEL LN	N/A	N		nknown		Age of Home / Statistical Model	U	U	UNL	U	N	N/R	N				
2810 KNOLLWOOD PL	N/A	N		nknown		Age of Home / Statistical Model	U 	UNL	UNL	NL 	N 	N/R	N 				
17124 CENTRAL PARK AVE	N/A	N		nknown		Age of Home / Statistical Model	U	UNL	UNL	NL	N	N/R	N N				
3415 CHESTNUT DR 3429 WOODWORTH PL	N/A N/A	N		nknown		Age of Home / Statistical Model Age of Home / Statistical Model	U	UNL	UNL	NL	N	N/R N/R	N N				
17714 GRANDVIEW DR	N/A	N		nknown		Age of Home / Statistical Model		LINI	UNL	NI	N	N/R	N				
3006 GREENWOOD RD	N/A	N		nknown		Age of Home / Statistical Model	U	UNL	UNL	NL	N	N/R	N .				
3208 WOODWORTH PL	N/A	N		nknown		Age of Home / Statistical Model	U	U	UNL	U	N	N/R	N				
3703 GLYNWOOD LN	N/A	N	N Ui	nknown	1971	Age of Home / Statistical Model	U	UNL	UNL	NL	N	N/R	N				
17807 PEBBLEWOOD LN	N/A	N	N U	nknown	1969	Age of Home / Statistical Model	U	UNL	UNL	NL	N	N/R	N				
17300 CENTRAL PARK AVE	N/A	N	N U	nknown	1970	Age of Home / Statistical Model	U	UNL	UNL	NL	N	N/R	N				
3217 WOODWORTH PL	N/A	N	N U	nknown	1960	Age of Home / Statistical Model	U	U	UNL	U	N	N/R	N				
17207 ELM DR	N/A	N	N U	nknown		Age of Home / Statistical Model	U	U	UNL	U	N	N/R	N				
17216 ELM DR	N/A	N		nknown		Age of Home / Statistical Model	U	UNL	UNL	NL	N	N/R	N				
17716 DOGWOOD LN	N/A	N		nknown		Age of Home / Statistical Model	U 	UNL	UNL	NL 	N 	N/R	N 				
17019 PINE CT	N/A N/A	N		nknown		Age of Home / Statistical Model Age of Home / Statistical Model	U	UNL	UNL	NL	N	N/R N/R	N N				
2708 LARKSPUR LN 2713 KNOLLWOOD PL	N/A	N		nknown		Age of Home / Statistical Model	U	U	UNL	U	N	N/R	N N				
17702 GRANDVIEW DR	N/A	N		nknown		Age of Home / Statistical Model	II	LINI	UNL	NI	N	N/R	N N				
3210 WOODWORTH PL	N/A	N		nknown		Age of Home / Statistical Model	U	UNL	UNL	NL	N	N/R	N				
3408 WOODWORTH PL	N/A	N		nknown		Age of Home / Statistical Model	U	U	UNL	U	N	N/R	N				
17204 CENTRAL PARK AVE	N/A	N	N Ui	nknown	1967	Age of Home / Statistical Model	U	UNL	UNL	NL	N	N/R	N				
2901 GREENWOOD RD	N/A	N	N Ui	nknown	1969	Age of Home / Statistical Model	U	UNL	UNL	NL	N	N/R	N				
2805 GREENWOOD RD	N/A	N	N U	nknown	1961	Age of Home / Statistical Model	U	UNL	UNL	NL	N	N/R	N				
3310 OAK ST	N/A	N	N U	nknown		Age of Home / Statistical Model	U	UNL	UNL	NL	N	N/R	N				
17100 LOCUST DR	N/A	N	N U	nknown		Age of Home / Statistical Model	U	UNL	UNL	NL	N	N/R	N				
3519 LAUREL LN	N/A	N		nknown		Age of Home / Statistical Model	U	UNL	UNL	NL	N	N/R	N				
3609 LAUREL LN	N/A	N		nknown		Age of Home / Statistical Model	U	UNL	UNL	NL	N 	N/R	N				
2809 GREENWOOD RD 17119 CENTRAL PARK AVE	N/A N/A	N		nknown		Age of Home / Statistical Model	U	UNL	UNL	NL	N 	N/R	N N				
3312 OAK ST	N/A N/A	N		nknown		Age of Home / Statistical Model Age of Home / Statistical Model	U	LINI	UNL	NL	N	N/R N/R	N N				
3606 TAMARIND LN	N/A	N		nknown		Age of Home / Statistical Model	I	UNI	UNL	NI	N	N/R	N				
17121 LOCUST DR	N/A	N		nknown		Age of Home / Statistical Model	U	UNL	UNL	NL	N	N/R	N .				
3308 OAK ST	N/A	N		nknown		Age of Home / Statistical Model	U	UNL	UNL	NL	N	N/R	N				
3523 CHESTNUT DR	N/A	N	N Ui	nknown	1967	Age of Home / Statistical Model	U	UNL	UNL	NL	N	N/R	N				
17827 OLD TRAIL RD	N/A	N	N Uı	nknown	1977	Age of Home / Statistical Model	U	UNL	UNL	NL	N	N/R	N				
17010 PINE CT	N/A	N	N U	nknown	1964	Age of Home / Statistical Model	U	UNL	UNL	NL	N	N/R	N				
3517 LAUREL LN	N/A	N	N U	nknown	1967	Age of Home / Statistical Model	U	UNL	UNL	NL	N	N/R	N				
3315 WOODWORTH PL	N/A	N		nknown		Age of Home / Statistical Model	U	U	UNL	U	N	N/R	N				
17014 CENTRAL PARK AVE	N/A	N		nknown		Age of Home / Statistical Model	U	UNL	UNL	NL	N	N/R	N				
3502 LAUREL LN	N/A	N		nknown		Age of Home / Statistical Model	U	UNL	UNL	NL	N	N/R	N N				
17008 CENTRAL PARK AVE	N/A N/A	IN N		nknown		Age of Home / Statistical Model	U	UNL	UNL	NL	N	N/R	N				
17214 ELM DR 3005 BUTTONWOOD WALK	N/A N/A	N		nknown		Age of Home / Statistical Model Age of Home / Statistical Model	U II	UNL	UNL	NI	N	N/R N/R	N.				
17108 LOCUST DR	N/A N/A	N		nknown		Age of Home / Statistical Model Age of Home / Statistical Model	II	LINI	UNL	NI	N	N/R	N				
18018 CHANTILLY LN	N/A	N		nknown		Age of Home / Statistical Model	U	UNL	UNL	NL	N	N/R	N				
17203 CENTRAL PARK AVE	N/A	N		nknown		Age of Home / Statistical Model	U	UNL	UNL	NL	N	N/R	N .				
18 CARRINGTON CT	N/A	N		nknown		Age of Home / Statistical Model	U	UNL	UNL	NL	N	N/R	N				
2906 BUTTONWOOD WALK	N/A	N		nknown		Age of Home / Statistical Model	U	UNL	UNL	NL	N	N/R	N				
3519 MAPLE LN	N/A	N	N Uı	nknown	1961	Age of Home / Statistical Model	U	UNL	UNL	NL	N	N/R	N				
17017 CENTRAL PARK AVE	N/A	N	N U	nknown	1968	Age of Home / Statistical Model	U	UNL	UNL	NL	N	N/R	N				
3402 HAZEL LN	N/A	N	N Ui	nknown		Age of Home / Statistical Model	U	U	UNL	U	N	N/R	N				
3219 WOODWORTH PL	N/A	N		nknown		Age of Home / Statistical Model	U	U	UNL	U	N	N/R	N				
3708 COTTONWOOD CT	N/A	N		nknown		Age of Home / Statistical Model	U	UNL	UNL	NL	N	N/R	N				
17012 PINE CT	N/A	N		nknown		Age of Home / Statistical Model	U	UNL	UNL	NL	N 	N/R	N 				
3618 TAMARIND LN	N/A	N		nknown		Age of Home / Statistical Model	U	UNL	UNL	NL	N	N/R	N				
17104 LOCUST DR 3508 MAPLE LN	N/A N/A	N		nknown		Age of Home / Statistical Model	U	UNL	UNL	NL	N N	N/R N/P	N N				
28 CARRINGTON CT	N/A N/A	N		nknown		Age of Home / Statistical Model Age of Home / Statistical Model	II	UNL	UNL	NI	N	N/R N/R	N N				
ZO CARRINGTON CI	N/A	In	JIN UI	ΠΚΠΟΝΠ	2001	was of motifie / Statistical Model	U	UNL	UNL	INL	liv .	IN/K	IN				

											Was Calvaniand						
Service Address	Lead and Copper Sample site	Is this a high-risk		Year PWS-Owned Service Line was		Source of Information Used for Service Line	Gooseneck/	PWS-Owned Service	Customer Side Service Line	Classification for Entire Serivice	Was Galvanized Service Line Material		Was a Lead Service Line Previously Replaced at	Date Lead Service Line		Has the customer refused access to the	Date of customer waiver or IDPH notification, if
	number.	Facility or Area?	Submitted Inventory	Installed	was Installed	Identification	Pigtail	Line Material	Material	Line	ever downstream of Lead?	Service Line	this Location?	Replaced	Replacement	property?	customer refused access to property
17120 ELM DR	N/A	N	N	Unknown	1962	Age of Home / Statistical Model	Ш	UNL	UNL	NI	N	N/R	N				
3310 BIRCHWOOD DR	N/A	N	N	Unknown		Age of Home / Statistical Model	U	IINI	LINI	NI	N	N/R	N				
17812 DOGWOOD LN	N/A	N	N	Unknown		Age of Home / Statistical Model	U	UNL	UNL	NL	N	N/R	N				
17811 STONEBRIDGE DR	N/A	N	N	Unknown		Age of Home / Statistical Model	U	UNL	UNL	NL	N	N/R	N				
3401 WOODWORTH PL	N/A	N	N	Unknown	1961	Age of Home / Statistical Model	U	UNL	UNL	NL	N	N/R	N				
2811 GREENWOOD RD	N/A	N	N	Unknown	1969	Age of Home / Statistical Model	U	UNL	UNL	NL	N	N/R	N				
2815 GREENWOOD RD	N/A	N	N	Unknown	1968	Age of Home / Statistical Model	U	UNL	UNL	NL	N	N/R	N				
3504 MAPLE LN	N/A	N	N	Unknown	1962	Age of Home / Statistical Model	U	UNL	UNL	NL	N	N/R	N				
3210 BIRCHWOOD DR	N/A	N	N	Unknown	1971	Age of Home / Statistical Model	U	UNL	UNL	NL	N	N/R	N				
17809 TANGLEWOOD CT	N/A	N	N	Unknown		Age of Home / Statistical Model	U	UNL	UNL	NL	N	N/R	N				
16919 MAGNOLIA DR	N/A	N	N	Unknown		Age of Home / Statistical Model	U	UNL	UNL	NL	N	N/R	N				
3305 HAZEL LN	N/A	N	N	Unknown		Age of Home / Statistical Model	U	UNL	UNL	NL	N	N/R N/R	N				
3322 TULIP DR 3409 HICKORY LN	N/A N/A	N	N	Unknown Unknown		Age of Home / Statistical Model Age of Home / Statistical Model		UNL	UNL	NL II	N	N/R	N				
3001 BUTTONWOOD WALK	N/A	N	N	Unknown		Age of Home / Statistical Model	U U	UNL	UNL	NI	N	N/R	N				
16 CARRINGTON CT	N/A	N	N	Unknown		Age of Home / Statistical Model	U	UNL	UNL	NL	N	N/R	N				
17208 CENTRAL PARK AVE	N/A	N	N	Unknown		Age of Home / Statistical Model	U	UNL	UNL	NL	N	N/R	N				
3907 EDGEWATER DR	N/A	N	N	Unknown	1993	Age of Home / Statistical Model	U	UNL	UNL	NL	N	N/R	N				
3519 BIRCHWOOD DR	N/A	N	N	Unknown	1970	Age of Home / Statistical Model	U	UNL	UNL	NL	N	N/R	N				
3406 HICKORY LN	N/A	N	N	Unknown	1960	Age of Home / Statistical Model	U	U	UNL	U	N	N/R	N				
17112 CENTRAL PARK AVE	N/A	N	N	Unknown	1967	Age of Home / Statistical Model	U	UNL	UNL	NL	N	N/R	N				
3500 LAUREL LN	N/A	N	N	Unknown	1967	Age of Home / Statistical Model	U	UNL	UNL	NL	N	N/R	N				
3608 LAUREL LN	N/A	N	N	Unknown		Age of Home / Statistical Model	U	UNL	UNL	NL	N	N/R	N				
3208 BIRCHWOOD DR	N/A	N	N	Unknown		Age of Home / Statistical Model	U	UNL	UNL	NL	N	N/R	N				
3209 OAK CT	N/A	N	N 	Unknown		Age of Home / Statistical Model	<u>U</u>	UNL	UNL	NL 	N 	N/R	N				
17008 PINE CT	N/A N/A	N	N	Unknown		Age of Home / Statistical Model Age of Home / Statistical Model	U	UNL	UNL	NL NI	N	N/R N/R	N				
3423 MAPLE LN 17018 CENTRAL PARK AVE	N/A	N	N N	Unknown		Age of Home / Statistical Model	<u> </u>	UNL	UNL	NI.	N	N/R	N				
17312 CENTRAL PARK AVE	N/A	N	N	Unknown		Age of Home / Statistical Model	U	UNL	UNL	NL	N	N/R	N				
17808 STONEBRIDGE DR	N/A	N	N	Unknown		Age of Home / Statistical Model	U	UNL	UNL	NL	N	N/R	N				
3309 WOODWORTH PL	N/A	N	N	Unknown	1960	Age of Home / Statistical Model	U	U	UNL	υ	N	N/R	N				
17110 CENTRAL PARK AVE	N/A	N	N	Unknown	1968	Age of Home / Statistical Model	U	UNL	UNL	NL	N	N/R	N				
3508 HAZEL LN	N/A	N	N	Unknown	1963	Age of Home / Statistical Model	U	UNL	UNL	NL	N	N/R	N				
3513 MAPLE LN	N/A	N	N	Unknown	1961	Age of Home / Statistical Model	U	UNL	UNL	NL	N	N/R	N				
17809 PEBBLEWOOD LN	N/A	N	N	Unknown		Age of Home / Statistical Model	U	UNL	UNL	NL	N	N/R	N				
18020 CHANTILLY LN	N/A	N	N	Unknown		Age of Home / Statistical Model	U	UNL	UNL	NL	N	N/R	N				
17121 MAGNOLIA DR	N/A	N	N 	Unknown		Age of Home / Statistical Model	<u>U</u>	UNL	UNL	NL 	N 	N/R	N				
3523 LAUREL LN 3010 GREENWOOD RD	N/A N/A	N	N	Unknown		Age of Home / Statistical Model Age of Home / Statistical Model	U	UNL	UNL	NL NI	N	N/R N/R	N				
17803 DOGWOOD LN	N/A N/A	N	N	Unknown Unknown		Age of Home / Statistical Model Age of Home / Statistical Model	<u>U</u>	UNL	UNL	NL NI	N	N/R	N				
3507 HAZEL LN	N/A	N	N	Unknown		Age of Home / Statistical Model	U U	UNL	UNL	NI	N	N/R	N				
17010 CENTRAL PARK AVE	N/A	N	N	Unknown		Age of Home / Statistical Model	U	UNL	UNL	NL	N	N/R	N				
3506 HAZEL LN	N/A	N	N	Unknown		Age of Home / Statistical Model	U	UNL	UNL	NL	N	N/R	N				
3523 BIRCHWOOD DR	N/A	N	N	Unknown	1971	Age of Home / Statistical Model	U	UNL	UNL	NL	N	N/R	N				
3905 EDGEWATER DR	N/A	N	N	Unknown	1995	Age of Home / Statistical Model	U	UNL	UNL	NL	N	N/R	N				
17306 CENTRAL PARK AVE	N/A	N	N	Unknown	1970	Age of Home / Statistical Model	U	UNL	UNL	NL	N	N/R	N				
3627 TAMARIND LN	N/A	N	N	Unknown		Age of Home / Statistical Model	U	UNL	UNL	NL	N	N/R	N				
17803 PEBBLEWOOD LN	N/A	N	N	Unknown		Age of Home / Statistical Model	U	UNL	UNL	NL	N	N/R	N				
17011 PINE CT	N/A	N	N	Unknown		Age of Home / Statistical Model	U	UNL	UNL	NL	N	N/R	N				
3613 LAUREL LN	N/A	N	N	Unknown		Age of Home / Statistical Model	U	UNL	UNL	NL	N	N/R	N				
3408 HICKORY LN	N/A	N	N	Unknown		Age of Home / Statistical Model	U	U	UNL	U NI	N	N/R	N				
17000 LOCUST DR	N/A N/A	N	N	Unknown		Age of Home / Statistical Model Age of Home / Statistical Model	U	UNL	UNL	NI.	N N	N/R N/R	N N				
3301 MAPLE LN 3607 BRIAR LN	N/A N/A	N	N	Unknown		Age of Home / Statistical Model Age of Home / Statistical Model	II	UNL	UNL	NI	N	N/R	N				
17800 DOGWOOD LN	N/A	N	N	Unknown		Age of Home / Statistical Model	U	UNL	UNL	NL	N	N/R	N				
3520 CHESTNUT DR	N/A	N	N	Unknown		Age of Home / Statistical Model	U	UNL	UNL	NL	N	N/R	N				
2813 GREENWOOD RD	N/A	N	N	Unknown		Age of Home / Statistical Model	U		UNL	NL	N	N/R	N				
3707 BRIAR LN	N/A	N	N	Unknown		Age of Home / Statistical Model	U	UNL	UNL	NL	N	N/R	N				
17210 ELM DR	N/A	N	N	Unknown	1962	Age of Home / Statistical Model	U	UNL	UNL	NL	N	N/R	N				
3326 TULIP DR	N/A	N	N	Unknown	1965	Age of Home / Statistical Model	U	UNL	UNL	NL	N	N/R	N				
2817 GREENWOOD RD	N/A	N	N	Unknown		Age of Home / Statistical Model	U	UNL	UNL	NL	N	N/R	N				
3211 BIRCHWOOD DR	N/A	N	N	Unknown		Age of Home / Statistical Model	U	UNL	UNL	NL	N	N/R	N				
3412 HICKORY LN	N/A	N	N	Unknown	1960	Age of Home / Statistical Model	U	U	UNL	U	N	N/R	N				

Service Address	Lead and Copper Sample site number.	Is this a high-risk Facility or Area?	Identified Since Last			Source of Information Used for Service Line Identification	Gooseneck/ Pigtail	PWS-Owned Service Line Material	Customer Side Service Line Material	Classification for Entire Serivice Line	Was Galvanized Service Line Material ever downstream of Lead?		Was a Lead Service Line Previously Replaced at this Location?	Date Lead Service Line Replaced	Material of Service Line Replacement	Has the customer refused access to the property?	Date of customer waiver or IDPH notification, if customer refused access to property
3804 RIVER RD	N/A	N	N U	Jnknown	1996	Age of Home / Statistical Model	U	UNL	UNL	NL	N	N/R	N				
17117 CENTRAL PARK AVE	N/A	N	N U	Jnknown	1967	Age of Home / Statistical Model	U	UNL	UNL	NL	N	N/R	N				
3520 BIRCHWOOD DR	N/A	N	-	Jnknown		Age of Home / Statistical Model	U 	UNL	UNL	NL 		N/R	N				
3320 HAZEL LN	N/A	N		Jnknown		Age of Home / Statistical Model	U 	U	UNL	U	N 	N/R	N 				
17016 CENTRAL PARK AVE 3011 BUTTONWOOD WALK	N/A N/A	N		Jnknown Jnknown		Age of Home / Statistical Model Age of Home / Statistical Model	U	UNL	UNL	NL	N	N/R N/R	N N				
3407 BIRCHWOOD DR	N/A	N	_	Jnknown		Age of Home / Statistical Model Age of Home / Statistical Model	11	UNL	UNL	NI	N	N/R	N N				
3801 RIVER RD	N/A	N		Jnknown		Age of Home / Statistical Model	U	UNL	UNL	NI	N	N/R	N				
3008 GREENWOOD RD	N/A	N		Jnknown		Age of Home / Statistical Model	U	UNL	UNL	NL	N	N/R	N				
2808 CHERRYWOOD LN	N/A	N	N U	Jnknown		Age of Home / Statistical Model	U	UNL	UNL	NL	N	N/R	N				
17624 STONEBRIDGE DR	N/A	N	N U	Jnknown	1971	Age of Home / Statistical Model	U	UNL	UNL	NL	N	N/R	N				
2811 KNOLLWOOD PL	N/A	N	N U	Jnknown	1961	Age of Home / Statistical Model	U	UNL	UNL	NL	N	N/R	N				
17518 OAKWOOD DR	N/A	N	N U	Jnknown	1961	Age of Home / Statistical Model	U	UNL	UNL	NL	N	N/R	N				
17704 PEBBLEWOOD LN	N/A	N	N U	Jnknown	1968	Age of Home / Statistical Model	U	UNL	UNL	NL	N	N/R	N				
2711 LARKSPUR LN	N/A	N		Jnknown		Age of Home / Statistical Model	U	UNL	UNL	NL	N	N/R	N				
3600 RIVER RD	N/A	N		Jnknown		Age of Home / Statistical Model	U	UNL	UNL	NL	N	N/R	N				
2702 KNOLLWOOD PL	N/A	N	-	Jnknown		Age of Home / Statistical Model	U	U	UNL	U	N	N/R	N				
17624 OAKWOOD DR	N/A	N		Jnknown		Age of Home / Statistical Model	U 	UNL	UNL	NL 	N 	N/R	N 				
3001 GREENWOOD RD 17505 OAKWOOD DR	N/A N/A	N		Jnknown Jnknown		Age of Home / Statistical Model Age of Home / Statistical Model	U II	UNL	UNL	NL NI	N N	N/R N/R	N N				
17609 STONEBRIDGE DR	N/A	N	_	Jnknown		Age of Home / Statistical Model	U	UNI	UNL	NI	N	N/R	N				
2805 LARKSPUR LN	N/A	N		Jnknown		Age of Home / Statistical Model	U	UNL	UNL	NL	N	N/R	N				
17705 GRANDVIEW DR	N/A	N		Jnknown		Age of Home / Statistical Model	U	UNL	UNL	NL	N	N/R	N				
17803 GRANDVIEW DR	N/A	N	N U	Jnknown	1962	Age of Home / Statistical Model	U	UNL	UNL	NL	N	N/R	N				
2907 BUTTONWOOD WALK	N/A	N	N U	Jnknown	1969	Age of Home / Statistical Model	U	UNL	UNL	NL	N	N/R	N				
3113 SHAGBARK LN	N/A	N	N U	Jnknown	1988	Age of Home / Statistical Model	U	UNL	UNL	NL	N	N/R	N				
3111 SHAGBARK LN	N/A	N	N U	Jnknown	1979	Age of Home / Statistical Model	U	UNL	UNL	NL	N	N/R	N				
17705 DOGWOOD LN	N/A	N	N U	Jnknown	1962	Age of Home / Statistical Model	U	UNL	UNL	NL		N/R	N				
17626 STONEBRIDGE DR	N/A	N		Jnknown		Age of Home / Statistical Model	U	UNL	UNL	NL	N	N/R	N				
17802 GRANDVIEW DR	N/A	N		Jnknown		Age of Home / Statistical Model	U	UNL	UNL	NL	N	N/R	N				
3629 PEACH GROVE LN	N/A N/A	N	-	Jnknown		Age of Home / Statistical Model	U 	UNL	UNL	NL	N 	N/R	N N				
3619 TAMARIND LN 3310 WOODWORTH PL	N/A N/A	N		Jnknown		Age of Home / Statistical Model Age of Home / Statistical Model	U	UNL	UNL	NL	N	N/R N/R	N N				
3314 BIRCHWOOD DR	N/A	N		Jnknown Jnknown		Age of Home / Statistical Model	11	LINI	UNL	NI	N	N/R	N				
3524 BIRCHWOOD DR	N/A	N		Jnknown		Age of Home / Statistical Model	U	UNL	UNL	NI.	N	N/R	N .				
17112 LOCUST DR	N/A	N	-	Jnknown		Age of Home / Statistical Model	U	UNL	UNL	NL	N	N/R	N				
3312 BIRCHWOOD DR	N/A	N	N U	Jnknown	1970	Age of Home / Statistical Model	U	UNL	UNL	NL	N	N/R	N				
17119 LOCUST DR	N/A	N	N U	Jnknown	1967	Age of Home / Statistical Model	U	UNL	UNL	NL	N	N/R	N				
3522 CHESTNUT DR	N/A	N	N U	Jnknown	1968	Age of Home / Statistical Model	U	UNL	UNL	NL	N	N/R	N				
3521 CHESTNUT DR	N/A	N	N U	Jnknown	1967	Age of Home / Statistical Model	U	UNL	UNL	NL	N	N/R	N				
17012 CENTRAL PARK AVE	N/A	N	N U	Jnknown	1968	Age of Home / Statistical Model	U	UNL	UNL	NL	N	N/R	N				
17014 PINE CT	N/A	N		Jnknown		Age of Home / Statistical Model	U	UNL	UNL	NL	N	N/R	N				
17911 NORMANDY LN	N/A	N		Jnknown		Age of Home / Statistical Model	U	UNL	UNL	NL	N	N/R	N				
17912 MILLSTONE RD	N/A	N		Jnknown		Age of Home / Statistical Model	U	UNL	UNL	NL	N N	N/R	N				
3422 CHAMBORD LN	N/A N/A	N N		Jnknown Jnknown		Age of Home / Statistical Model Age of Home / Statistical Model	U II	UNL	UNL	NI	N N	N/R N/R	N N				
3109 SHAGBARK LN 2809 CHERRYWOOD LN	N/A	N		Jnknown		Age of Home / Statistical Model Age of Home / Statistical Model	II	II	UNL	II.	N	N/R	N				
2718 CHERRYWOOD LN	N/A	N		Jnknown		Age of Home / Statistical Model	U	U	UNL	U	N	N/R	N				
2811 CHERRYWOOD LN	N/A	N		Jnknown		Age of Home / Statistical Model	U	UNL	UNL	NL	N	N/R	N				
17810 PEBBLEWOOD LN	N/A	N		Jnknown		Age of Home / Statistical Model	U	UNL	UNL	NL	N	N/R	N				
2623 TURTLE CREEK DR	N/A	N		Jnknown		Age of Home / Statistical Model	U	U	UNL	U	N	N/R	N				
17704 GRANDVIEW DR	N/A	N	N U	Jnknown	1961	Age of Home / Statistical Model	U	UNL	UNL	NL	N	N/R	N				
17719 RIDGEWOOD DR	N/A	N	N U	Jnknown	1969	Age of Home / Statistical Model	U	UNL	UNL	NL	N	N/R	N				
2805 KNOLLWOOD PL	N/A	N		Jnknown		Age of Home / Statistical Model	U	UNL	UNL	NL	N	N/R	N				
2913 BUTTONWOOD WALK	N/A	N		Jnknown		Age of Home / Statistical Model	U	UNL	UNL	NL	N	N/R	N				
2916 BUTTONWOOD WALK	N/A	N		Jnknown		Age of Home / Statistical Model	U	UNL	UNL	NL	N	N/R	N				
17619 GRANDVIEW DR	N/A	N		Jnknown		Age of Home / Statistical Model	U	UNL	UNL	NL	N 	N/R	N 				
2714 CHERRYWOOD LN	N/A	N		Jnknown		Age of Home / Statistical Model	U	U	UNL	U NI	N	N/R	N				
2709 LARKSPUR LN	N/A N/A	N N		Jnknown		Age of Home / Statistical Model	U	UNL	UNL	NL	N N	N/R N/R	N N				
17703 OAKWOOD DR 17702 DOGWOOD LN	N/A N/A	N		Jnknown Jnknown		Age of Home / Statistical Model Age of Home / Statistical Model	U II	UNL	UNL	NI	N	N/R N/R	N N				
2193 W 171ST ST	N/A	N		Jnknown		Age of Home / Statistical Model Age of Home / Statistical Model	U	UNL	UNL	NI.	N	N/R	N				
2803 LARKSPUR LN	N/A	N		Jnknown		Age of Home / Statistical Model	U	U	UNL	U	N	N/R	N				
2000 D TIMOT ON EN	1.47	1.,	10	J.I.KIIOWII	1900	nge of floring / Statistical Model	ı~	ı~	J.1L	~	l	1.57.45	••				

											Was Calvaniand						
Service Address	Lead and Copper Sample site	Is this a high-risk	Identified Since Last			Source of Information Used for Service Line	Gooseneck/	PWS-Owned Service	Customer Side Service Line	Classification for Entire Serivice	Was Galvanized Service Line Material	Date Customer Notified of Lead	Was a Lead Service Line Previously Replaced at		Material of Service Line	Has the customer refused access to the	Date of customer waiver or IDPH notification, if
Service Address	number.	Facility or Area?	Submitted Inventory	Installed	was Installed	Identification	Pigtail	Line Material	Material	Line	ever downstream of Lead?	Service Line	this Location?	Replaced	Replacement	property?	customer refused access to property
2613 TURTLE CREEK DR 17813 OAKWOOD DR	N/A N/A	N		Jnknown Jnknown		Age of Home / Statistical Model	U	U	UNL	U	N N	N/R N/R	N N				
2801 LARKSPUR LN	N/A	N		Jnknown		Age of Home / Statistical Model Age of Home / Statistical Model	U II	II	UNL	NL II	N	N/R	N N				
17713 GRANDVIEW DR	N/A	N		Jnknown		Age of Home / Statistical Model	U	UNL	UNL	NL	N	N/R	N				
17700 GRANDVIEW DR	N/A	N	N L	Jnknown	1961	Age of Home / Statistical Model	U	UNL	UNL	NL	N	N/R	N				
2720 LARKSPUR LN	N/A	N	N L	Jnknown	1960	Age of Home / Statistical Model	U	U	UNL	U	N	N/R	N				
2720 TURTLE CREEK DR	N/A	N	N L	Jnknown	1960	Age of Home / Statistical Model	U	U	UNL	U	N	N/R	N				
17707 GRANDVIEW DR	N/A	N		Jnknown		Age of Home / Statistical Model	U	UNL	UNL	NL	N	N/R	N				
17504 OAKWOOD DR 17715 DOGWOOD LN	N/A N/A	N		Jnknown Jnknown		Age of Home / Statistical Model Age of Home / Statistical Model	U	UNL	UNL	NL	N	N/R N/R	N N				
17715 DOGWOOD EN	N/A	N		Jnknown		Age of Home / Statistical Model	II	UNI	UNL	NI NI	N	N/R	N				
17802 PEBBLEWOOD LN	N/A	N		Jnknown		Age of Home / Statistical Model	U	UNL	UNL	NL	N	N/R	N				
2915 BUTTONWOOD WALK	N/A	N	N L	Jnknown	1970	Age of Home / Statistical Model	U	UNL	UNL	NL	N	N/R	N				
17606 OAKWOOD DR	N/A	N	N L	Jnknown	1960	Age of Home / Statistical Model	U	U	UNL	U	N	N/R	N				
17621 GRANDVIEW DR	N/A	N		Jnknown	1962	Age of Home / Statistical Model	U	UNL	UNL	NL	N	N/R	N				
17715 GRANDVIEW DR	N/A	N		Jnknown		Age of Home / Statistical Model	U	UNL	UNL	NL	N	N/R	N				
2705 LARKSPUR LN	N/A	N		Jnknown		Age of Home / Statistical Model	U	U	UNL	U	N 	N/R	N N				
3522 BIRCHWOOD DR 3303 MAPLE LN	N/A N/A	N		Jnknown Jnknown		Age of Home / Statistical Model Age of Home / Statistical Model	II .	UNL	UNL	NI	N	N/R N/R	N N				
17120 MAGNOLIA DR	N/A	N		Jnknown		Age of Home / Statistical Model Age of Home / Statistical Model	U	UNL	UNL	NL	N	N/R	N				
3608 BIRCHWOOD DR	N/A	Υ		Jnknown		Age of Home / Statistical Model	U	UNL	UNL	NL	N	N/R	N				
17001 MAGNOLIA DR	N/A	N		Jnknown		Age of Home / Statistical Model	U	UNL	UNL	NL	N	N/R	N				
3314 WOODWORTH PL	N/A	N	N L	Jnknown	1960	Age of Home / Statistical Model	U	U	UNL	U	N	N/R	N				
17121 CENTRAL PARK AVE	N/A	N	N L	Jnknown	1966	Age of Home / Statistical Model	υ	UNL	UNL	NL	N	N/R	N				
17433 APPLE TREE DR	N/A	N		Jnknown		Age of Home / Statistical Model	U	UNL	UNL	NL	N	N/R	N				
17308 PEACH GROVE LN	N/A	N		Jnknown		Age of Home / Statistical Model	U	UNL	UNL	NL 	N	N/R	N 				
3606 BIRCHWOOD DR	N/A N/A	N		Jnknown		Age of Home / Statistical Model	U	UNL	UNL	NL	N	N/R N/R	N N				
3323 HICKORY LN 17307 PEACH GROVE LN	N/A	N		Jnknown Jnknown		Age of Home / Statistical Model Age of Home / Statistical Model	U U	UNL	UNL	NI NI		N/R	N N				
3324 TULIP DR	N/A	N		Jnknown		Age of Home / Statistical Model	U	UNL	UNL	NL	N	N/R	N .				
3311 HICKORY LN	N/A	N		Jnknown		Age of Home / Statistical Model	U	UNL	UNL	NL	N	N/R	N				
3603 WELLINGTON CT	N/A	N	N L	Jnknown	1973	Age of Home / Statistical Model	U	UNL	UNL	NL	N	N/R	N				
3708 TAMARIND LN	N/A	N	N L	Jnknown	1971	Age of Home / Statistical Model	U	UNL	UNL	NL	N	N/R	N				
17122 MAGNOLIA DR	N/A	N	N L	Jnknown	1969	Age of Home / Statistical Model	U	UNL	UNL	NL	N	N/R	N				
17217 PEACH GROVE LN	N/A	N		Jnknown		Age of Home / Statistical Model	U	UNL	UNL	NL	N	N/R	N				
3704 GLYNWOOD LN	N/A N/A	N		Jnknown		Age of Home / Statistical Model Age of Home / Statistical Model	U	UNL	UNL	NL	N N	N/R	N N				
17301 APPLE TREE DR 3313 HICKORY LN	N/A	N		Jnknown Jnknown		Age of Home / Statistical Model Age of Home / Statistical Model	U II	UNL	UNL	NL II	N	N/R N/R	N N				
3309 TULIP DR	N/A	N		Jnknown		Age of Home / Statistical Model	U	UNL	UNL	NL	N	N/R	N				
17012 LOCUST DR	N/A	N		Jnknown		Age of Home / Statistical Model	U	UNL	UNL	NL	N	N/R	N				
3617 TAMARIND LN	N/A	N		Jnknown		Age of Home / Statistical Model	U	UNL	UNL	NL	N	N/R	N				
3509 HAZEL LN	N/A	N	N L	Jnknown	1963	Age of Home / Statistical Model	U	UNL	UNL	NL	N	N/R	N				
3317 WOODWORTH PL	N/A	N	N L	Jnknown		Age of Home / Statistical Model	U	UNL	UNL	NL	N	N/R	N				
3319 WOODWORTH PL	N/A	N		Jnknown		Age of Home / Statistical Model	U	UNL	UNL	NL	N	N/R	N				
3313 WOODWORTH PL	N/A	N		Jnknown		Age of Home / Statistical Model	U	UNL	UNL	NL	N	N/R	N				
3308 HICKORY LN 3612 PEACH GROVE LN	N/A N/A	N		Jnknown Jnknown		Age of Home / Statistical Model Age of Home / Statistical Model	II .	UNI	UNL	NI	N	N/R N/R	N N				
17210 CENTRAL PARK AVE	N/A	N		Jnknown		Age of Home / Statistical Model Age of Home / Statistical Model	U	UNL	UNL	NL	N	N/R	N				
17200 COTTONWOOD CT	N/A	N		Jnknown		Age of Home / Statistical Model	U	UNL	UNL	NL	N	N/R	N				
3613 GLYNWOOD LN	N/A	N		Jnknown		Age of Home / Statistical Model	U	UNL	UNL	NL	N	N/R	N				
17116 CENTRAL PARK AVE	N/A	N	N L	Jnknown	1967	Age of Home / Statistical Model	U	UNL	UNL	NL	N	N/R	N				
17312 BURR OAK LN	N/A	N	N L	Jnknown	1962	Age of Home / Statistical Model	U	UNL	UNL	NL	N	N/R	N				
17308 APPLE TREE DR	N/A	N		Jnknown		Age of Home / Statistical Model	U	UNL	UNL	NL		N/R	N				
3615 TAMARIND LN	N/A	N		Jnknown		Age of Home / Statistical Model	U	UNL	UNL	NL	N	N/R	N N				
3310 HICKORY LN 17017 PINE CT	N/A N/A	N		Jnknown Jnknown		Age of Home / Statistical Model Age of Home / Statistical Model	II	UNL	UNL	NI	N	N/R N/R	N.				
17017 PINE CI 17118 CENTRAL PARK AVE	N/A N/A	N		Jnknown Jnknown		Age of Home / Statistical Model Age of Home / Statistical Model	U	UNL	UNL	NI.		N/R	N				
3429 MAPLE LN	N/A	N		Jnknown		Age of Home / Statistical Model	U	UNL	UNL	NL	N	N/R	N				
3320 WOODWORTH PL	N/A	N		Jnknown		Age of Home / Statistical Model	U	U	UNL	U	N	N/R	N				
3702 PEACH GROVE LN	N/A	N		Jnknown		Age of Home / Statistical Model	U	UNL	UNL	NL	N	N/R	N				
3628 GLYNWOOD LN	N/A	N	N L	Jnknown	1971	Age of Home / Statistical Model	U	UNL	UNL	NL	N	N/R	N				
3322 WOODWORTH PL	N/A	N	N L	Jnknown		Age of Home / Statistical Model	U	UNL	UNL	NL	N	N/R	N				
17014 LOCUST DR	N/A	N	N L	Jnknown	1967	Age of Home / Statistical Model	U	UNL	UNL	NL	N	N/R	N				

Service Address	Lead and Copper Sample site number.	Is this a high-risk Facility or Area?	Service Line Newly You Identified Since Last Submitted Inventory			Source of Information Used for Service Line Identification	Gooseneck/ Pigtail	PWS-Owned Service Line Material	Customer Side Service Line Material	Classification for Entire Serivice Line	Was Galvanized Service Line Material ever downstream of Lead?		Was a Lead Service Line Previously Replaced at this Location?	Date Lead Service Line Replaced	Material of Service Line Replacement	Has the customer refused access to the property?	Date of customer waiver or IDPH notification, if customer refused access to property
3311 WOODWORTH PL	N/A	N	N U	nknown	1964	Age of Home / Statistical Model	U	UNL	UNL	NI	N	N/R	N				
17022 CENTRAL PARK AVE	N/A	N		nknown		Age of Home / Statistical Model	U	UNL	UNL	NL	N	N/R	N				
3615 GLYNWOOD LN	N/A	N	N U	nknown	1971	Age of Home / Statistical Model	U	UNL	UNL	NL	N	N/R	N				
3601 LAUREL LN	N/A	N	N U	nknown	1968	Age of Home / Statistical Model	U	UNL	UNL	NL	N	N/R	N				
3709 GLYNWOOD LN	N/A	N		nknown		Age of Home / Statistical Model	U	UNL	UNL	NL	N	N/R	N				
3314 TULIP DR	N/A N/A	N		nknown		Age of Home / Statistical Model Age of Home / Statistical Model	U	UNL	UNL	NL NI	N	N/R N/R	N N				
17113 CENTRAL PARK AVE 17009 CENTRAL PARK AVE	N/A	N		nknown		Age of Home / Statistical Model	II	UNI	UNL	NI	N	N/R	N				
3321 LAUREL LN	N/A	N		nknown		Age of Home / Statistical Model	U	UNL	UNL	NL	N	N/R	N				
3325 LAUREL LN	N/A	N	N U	nknown	1964	Age of Home / Statistical Model	U	UNL	UNL	NL	N	N/R	N				
16916 MAGNOLIA DR	N/A	N	N U	nknown	1970	Age of Home / Statistical Model	U	UNL	UNL	NL	N	N/R	N				
3207 BIRCHWOOD DR	N/A	N	N U	nknown		Age of Home / Statistical Model	U	UNL	UNL	NL	N	N/R	N				
17020 CENTRAL PARK AVE	N/A	N		nknown		Age of Home / Statistical Model	U	UNL	UNL	NL	N	N/R	N				
17114 LOCUST DR 16919 CENTRAL PARK AVE	N/A N/A	N		nknown		Age of Home / Statistical Model Age of Home / Statistical Model	U	UNL	UNL	NL NI	N	N/R N/R	N N				
17000 CENTRAL PARK AVE	N/A	N		nknown		Age of Home / Statistical Model	II	LINI	UNL	NI	N	N/R	N				
3215 WOODWORTH PL	N/A	N		nknown		Age of Home / Statistical Model	U	U	UNL	U	N	N/R	N				
3325 TULIP DR	N/A	N	N U	nknown		Age of Home / Statistical Model	U	UNL	UNL	NL	N	N/R	N				
3421 LAUREL LN	N/A	N	N U	nknown	1965	Age of Home / Statistical Model	U	UNL	UNL	NL	N	N/R	N				
17117 LOCUST DR	N/A	N	N U	nknown		Age of Home / Statistical Model	U	UNL	UNL	NL	N	N/R	N				
17007 CENTRAL PARK AVE	N/A	N		nknown		Age of Home / Statistical Model	U	UNL	UNL	NL 	N	N/R	N				
3608 PEACH GROVE LN 17005 CENTRAL PARK AVE	N/A N/A	N		nknown		Age of Home / Statistical Model Age of Home / Statistical Model	U	UNL	UNL	NL	N	N/R N/R	N N				
16917 CENTRAL PARK AVE	N/A	N		nknown		Age of Home / Statistical Model	II	LINI	IINI	NI	N	N/R	N				
3323 LAUREL LN	N/A	N		nknown		Age of Home / Statistical Model	U	UNL	UNL	NL	N	N/R	N				
3216 BIRCHWOOD DR	N/A	N		nknown		Age of Home / Statistical Model	U	UNL	UNL	NL	N	N/R	N				
17109 CENTRAL PARK AVE	N/A	N	N U	nknown	1968	Age of Home / Statistical Model	U	UNL	UNL	NL	N	N/R	N				
3524 CHESTNUT DR	N/A	N	N U	nknown	1967	Age of Home / Statistical Model	U	UNL	UNL	NL	N	N/R	N				
3218 BIRCHWOOD DR	N/A	N		nknown		Age of Home / Statistical Model	U	UNL	UNL	NL	N	N/R	N				
17000 MAGNOLIA DR	N/A	N		nknown		Age of Home / Statistical Model	U	UNL	UNL	NL	N	N/R	N				
2719 KNOLLWOOD PL	N/A N/A	N		nknown		Age of Home / Statistical Model	U 	UNL	UNL	NL 	N 	N/R N/R	N N				
17707 OAKWOOD DR 17620 STONEBRIDGE DR	N/A	N		nknown		Age of Home / Statistical Model Age of Home / Statistical Model	11	UNL	UNL	NI.	N	N/R	N N				
17616 GRANDVIEW DR	N/A	N		nknown		Age of Home / Statistical Model	U	UNI	UNL	NL	N	N/R	N				
17713 PEBBLEWOOD LN	N/A	N		nknown		Age of Home / Statistical Model	U	UNL	UNL	NL	N	N/R	N				
17903 OLD TRAIL RD	N/A	N	N Ui	nknown	1977	Age of Home / Statistical Model	U	UNL	UNL	NL	N	N/R	N				
2804 KNOLLWOOD PL	N/A	N	N U	nknown	1961	Age of Home / Statistical Model	U	UNL	UNL	NL	N	N/R	N				
17611 OAKWOOD DR	N/A	N	N U	nknown		Age of Home / Statistical Model	U	UNL	UNL	NL	N	N/R	N				
2800 KNOLLWOOD PL	N/A	N		nknown		Age of Home / Statistical Model	U	UNL	UNL	NL	N	N/R	N				
17614 GRANDVIEW DR 3009 BUTTONWOOD WALK	N/A N/A	N		nknown		Age of Home / Statistical Model Age of Home / Statistical Model	U	UNL	UNL	NL NI	N	N/R N/R	N N				
2803 CHERRYWOOD LN	N/A	N		nknown		Age of Home / Statistical Model Age of Home / Statistical Model	U II	II	UNL	II.	N N	N/R	N N				
2719 LARKSPUR LN	N/A	N		nknown		Age of Home / Statistical Model	U	U	UNL	U	N	N/R	N				
17806 PEBBLEWOOD LN	N/A	N		nknown		Age of Home / Statistical Model	U	UNL	UNL	NL	N	N/R	N				
17609 OAKWOOD DR	N/A	N	N U	nknown	1961	Age of Home / Statistical Model	U	UNL	UNL	NL	N	N/R	N				
2806 KNOLLWOOD PL	N/A	N	N U	nknown		Age of Home / Statistical Model	U	UNL	UNL	NL	N	N/R	N				
2805 CHERRYWOOD LN	N/A	N		nknown		Age of Home / Statistical Model	U	U	UNL	U	N	N/R	N				
2802 KNOLLWOOD PL	N/A	N		nknown		Age of Home / Statistical Model	U	UNL	UNL	NL	N	N/R	N				
17600 OAKWOOD DR	N/A N/A	N		nknown		Age of Home / Statistical Model	U	UNL	UNL	NL	N	N/R	N N				
2802 LARKSPUR LN 2704 TURTLE CREEK DR	N/A N/A	N		nknown		Age of Home / Statistical Model Age of Home / Statistical Model	II.	UNL	UNL	III	N	N/R N/R	N.				
17633 STONEBRIDGE DR	N/A	N		nknown		Age of Home / Statistical Model Age of Home / Statistical Model	U	UNL	UNL	NL	N	N/R	N				
17713 OAKWOOD DR	N/A	N		nknown		Age of Home / Statistical Model	U	UNL	UNL	NL	N	N/R	N				
17619 OAKWOOD DR	N/A	N		nknown		Age of Home / Statistical Model	U	UNL	UNL	NL		N/R	N				
17503 OAKWOOD DR	N/A	N	N U	nknown	1961	Age of Home / Statistical Model	U	UNL	UNL	NL	N	N/R	N				
2813 KNOLLWOOD PL	N/A	N	N U	nknown		Age of Home / Statistical Model	U	UNL	UNL	NL	N	N/R	N				
17631 STONEBRIDGE DR	N/A	N		nknown		Age of Home / Statistical Model	U	UNL	UNL	NL	N	N/R	N				
17701 GRANDVIEW DR	N/A	N		nknown		Age of Home / Statistical Model	U	UNL	UNL	NL	N	N/R	N				
17806 DOGWOOD LN	N/A N/A	N		nknown		Age of Home / Statistical Model	U II	UNL	UNL	NI	N	N/R N/R	N N				
3012 GREENWOOD RD 2717 KNOLLWOOD PL	N/A N/A	N		nknown		Age of Home / Statistical Model Age of Home / Statistical Model	II	UNL	UNL	NI	N	N/R N/R	N				
17711 PEBBLEWOOD LN	N/A	N		nknown		Age of Home / Statistical Model	U	UNL	UNL	NL	N	N/R	N				
17804 GRANDVIEW DR	N/A	N		nknown		Age of Home / Statistical Model	U	UNL	UNL	NL	N	N/R	N				
17007 GIVAINDAIFAA DIV	[14] /A	li4	[II.	TIKTIOWII	1901	OBC OF FIGURE / STATISTICAL MODULE	l ^v	OIEL	OITE	liar.	lı.a	14/11	14				L

	Lead and Copper				Year Customer	Source of Information Used for Service Line	Gooseneck/	PWS-Owned Service	Customer Side	Classification for	Was Galvanized Service Line Material		Was a Lead Service Line	Date Lead Service Line	Material of Service Line	Has the customer	Date of customer waiver or IDPH notification, if
Service Address	Sample site number.	Facility or Area?	Identified Since Last Submitted Inventory	Service Line was Installed	Side Service Line was Installed	Identification	Pigtail	Line Material	Service Line Material	Entire Serivice Line	ever downstream of	Notified of Lead Service Line	Previously Replaced at this Location?	Replaced	Replacement	refused access to the property?	customer refused access to property
											Lead?						
17711 DOGWOOD LN	N/A	N I	N	Unknown	1962	Age of Home / Statistical Model	U	UNL	UNL	NL	N	N/R	N				
17815 GRANDVIEW DR	N/A	N I	N	Unknown	1961	Age of Home / Statistical Model	U	UNL	UNL	NL	N	N/R	N				
17706 PEBBLEWOOD LN	N/A	N I	N 	Unknown		Age of Home / Statistical Model	U 	UNL	UNL	NL 	N 	N/R	N				
2910 GREENWOOD RD 17808 DOGWOOD LN	N/A N/A	N I	N N	Unknown		Age of Home / Statistical Model Age of Home / Statistical Model	U	UNL	UNL	NL	N	N/R N/R	N				
2900 GREENWOOD RD	N/A	N	N N	Unknown		Age of Home / Statistical Model	IJ	UNL	UNL	NL	N	N/R	N				
18501 ALEXIS CT	N/A	N I	N	Unknown		Age of Home / Statistical Model	U	UNL	UNL	NL	N	N/R	N				
3526 LAUREL LN	N/A	N I	N	Unknown	1966	Age of Home / Statistical Model	U	UNL	UNL	NL	N	N/R	N				
3311 TULIP DR	N/A	N I	N	Unknown	1965	Age of Home / Statistical Model	U	UNL	UNL	NL	N	N/R	N				
3709 EDGEWATER DR	N/A	N I	N	Unknown		Age of Home / Statistical Model	U	UNL	UNL	NL	N	N/R	N				
18303 CARRINGTON DR	N/A	N I	N .	Unknown		Age of Home / Statistical Model	U	UNL	UNL	NL NI	N	N/R	N N				
17907 MILLSTONE RD 17006 PINE CT	N/A N/A	N I	N N	Unknown		Age of Home / Statistical Model Age of Home / Statistical Model	U	LINI	UNL	NL NI	N	N/R N/R	N				
17908 MILLSTONE RD	N/A	N I	N .	Unknown		Age of Home / Statistical Model	U	UNL	UNL	NL	N	N/R	N				
3417 LAUREL LN	N/A	N I	N	Unknown		Age of Home / Statistical Model	U	UNL	UNL	NL	N	N/R	N				
18305 CARRINGTON DR	N/A	N I	N	Unknown	1998	Age of Home / Statistical Model	U	UNL	UNL	NL	N	N/R	N				
3115 SHAGBARK LN	N/A	N I	N	Unknown	1988	Age of Home / Statistical Model	U	UNL	UNL	NL	N	N/R	N				
17004 CENTRAL PARK AVE	N/A	N I	N	Unknown		Age of Home / Statistical Model	U	UNL	UNL	NL	N	N/R	N				
3423 LAUREL LN	N/A	N I	N	Unknown		Age of Home / Statistical Model	U	UNL	UNL	NL 	N 	N/R	N				
17105 CENTRAL PARK AVE 18503 INDIE CT	N/A N/A	N I	N N	Unknown		Age of Home / Statistical Model Age of Home / Statistical Model	U	UNL	UNL	NL NI	N	N/R N/R	N				
17003 CENTRAL PARK AVE	N/A	N I	N N	Unknown		Age of Home / Statistical Model	IJ	LINI	UNI	NI	N	N/R	N				
17902 MILLSTONE RD	N/A	N I	N	Unknown		Age of Home / Statistical Model	U	UNL	UNL	NL	N	N/R	N				
3804 CARRINGTON DR	N/A	N I	N	Unknown		Age of Home / Statistical Model	U	UNL	UNL	NL	N	N/R	N				
17008 LOCUST DR	N/A	N I	N	Unknown	1967	Age of Home / Statistical Model	U	UNL	UNL	NL	N	N/R	N				
17907 NORMANDY LN	N/A	N I	N	Unknown	1974	Age of Home / Statistical Model	U	UNL	UNL	NL	N	N/R	N				
3608 EDGEWATER DR	N/A	N I	N	Unknown	1996	Age of Home / Statistical Model	U	UNL	UNL	NL	N	N/R	N				
3121 SHAGBARK LN	N/A	N I	N	Unknown		Age of Home / Statistical Model	U	UNL	UNL	NL	N	N/R	N				
3604 EDGEWATER DR	N/A	N I	N	Unknown		Age of Home / Statistical Model	U 	UNL	UNL	NL 	N 	N/R	N				
17002 CENTRAL PARK AVE 3901 CARRINGTON DR	N/A N/A	N I	N N	Unknown		Age of Home / Statistical Model Age of Home / Statistical Model	U	UNL	UNL	NL	N	N/R N/R	N				
17015 PINE CT	N/A	N I	N N	Unknown		Age of Home / Statistical Model	U	UNL	UNL	NL	N	N/R	N				
17910 NORMANDY LN	N/A	N I	N	Unknown		Age of Home / Statistical Model	U	UNL	UNL	NL	N	N/R	N				
3610 EDGEWATER DR	N/A	N I	N	Unknown	1995	Age of Home / Statistical Model	U	UNL	UNL	NL	N	N/R	N				
18606 AUGUSTA LN	N/A	N I	N	Unknown	1998	Age of Home / Statistical Model	U	UNL	UNL	NL	N	N/R	N				
3715 BRIAR LN	N/A	N I	N	Unknown		Age of Home / Statistical Model	U	UNL	UNL	NL	N	N/R	N				
2802 CHERRYWOOD LN	N/A	N I	N	Unknown		Age of Home / Statistical Model	U	U	UNL	U	N	N/R	N				
3707 PEACH GROVE LN	N/A	N I	N	Unknown		Age of Home / Statistical Model	U 	UNL	UNL	NL 	N	N/R	N				
3620 PEACH GROVE LN 3117 SHAGBARK LN	N/A N/A	N I	N	Unknown		Age of Home / Statistical Model Age of Home / Statistical Model	U	UNL	UNL	NL	N	N/R N/R	N				
3117 SHAGBARK LIN 3103 SHAGBARK LIN	N/A	N I	N N	Unknown		Age of Home / Statistical Model	11	LINI	IINI	NI	N	N/R	N				
17519 CENTRAL PARK AVE	N/A	N I	N .	Unknown		Age of Home / Statistical Model	U	UNL	UNL	NL	N	N/R	N				
17002 MAGNOLIA DR	N/A	N I	N	Unknown		Age of Home / Statistical Model	U	UNL	UNL	NL	N	N/R	N				
34 CARRINGTON CT	N/A	N I	N	Unknown		Age of Home / Statistical Model	U	UNL	UNL	NL	N	N/R	N				
17820 OLD TRAIL RD	N/A	N I	N	Unknown		Age of Home / Statistical Model	U	UNL	UNL	NL	N	N/R	N				
3606 RIVER RD	N/A	N I	N	Unknown		Age of Home / Statistical Model	U	UNL	UNL	NL	N	N/R	N				-
3703 TAMARIND LN	N/A	N I	N	Unknown		Age of Home / Statistical Model	U	UNL	UNL	NL	N	N/R	N				
18413 RIVER RD	N/A N/A	IN I	N N	Unknown		Age of Home / Statistical Model	U II	UNL	UNL	NL	N	N/R N/R	N				
3611 LAUREL LN 18507 MICHAEL CT	N/A N/A	N	N	Unknown		Age of Home / Statistical Model Age of Home / Statistical Model	U	UNL	UNL	NL	N	N/R N/R	N				
3317 MONTMARTE AVE	N/A	N	N	Unknown		Age of Home / Statistical Model	U	UNL	UNL	NL	N	N/R	N				
3801 CARRINGTON DR	N/A	N I	N	Unknown		Age of Home / Statistical Model	U	UNL	UNL	NL	N	N/R	N				
3416 HAZEL LN	N/A	N I	N	Unknown	1964	Age of Home / Statistical Model	U	UNL	UNL	NL	N	N/R	N				
3711 EDGEWATER DR	N/A	N I	N	Unknown		Age of Home / Statistical Model	U	UNL	UNL	NL	N	N/R	N				
18513 RIVER RD	N/A	N I	N	Unknown		Age of Home / Statistical Model	U	UNL	UNL	NL	N	N/R	N				
17214 CENTRAL PARK AVE	N/A	N I	N	Unknown		Age of Home / Statistical Model	U	UNL	UNL	NL	N	N/R	N				
18511 RIVER RD 17612 OAKWOOD DR	N/A N/A	IN I	N	Unknown Unknown		Age of Home / Statistical Model Age of Home / Statistical Model	U II	UNL	UNL	III.	N	N/R N/R	N				
3602 PEACH GROVE LN	N/A N/A	N	N	Unknown		Age of Home / Statistical Model	IJ	UNL	UNL	NI.	N	N/R	N				
17114 CENTRAL PARK AVE	N/A	N	N	Unknown		Age of Home / Statistical Model	U	UNL	UNL	NL	N	N/R	N				
3616 PEACH GROVE LN	N/A	N	N	Unknown		Age of Home / Statistical Model	U	UNL	UNL	NL	N	N/R	N				
3549 MARSEILLE LN	N/A	N I	N	Unknown		Age of Home / Statistical Model	U	UNL	UNL	NL	N	N/R	N				
2921 GREENWOOD RD	N/A	N	N	Unknown	1971	Age of Home / Statistical Model	U	UNL	UNL	NL	N	N/R	N				

Service Address	Lead and Copper Sample site number.	Is this a high-risk Facility or Area?	Identified Since Last S			Source of Information Used for Service Line Identification	Gooseneck/ Pigtail	PWS-Owned Service Line Material	Customer Side Service Line Material	Classification for Entire Serivice Line	Was Galvanized Service Line Material ever downstream of Lead?	Date Customer Notified of Lead Service Line	Was a Lead Service Line Previously Replaced at this Location?	Date Lead Service Line Replaced	Material of Service Line Replacement	Has the customer refused access to the property?	Date of customer waiver or IDPH notification, if customer refused access to property
											Leau:						
2713 LARKSPUR LN	N/A	N		nknown		Age of Home / Statistical Model	U 	U 	UNL	U 	N 	N/R	N 				
3618 PEACH GROVE LN 3514 LAUREL LN	N/A N/A	N		nknown		Age of Home / Statistical Model Age of Home / Statistical Model	U	UNL	UNL	NL	N N	N/R N/R	N N				
3551 MARSEILLE LN	N/A	N		nknown		Age of Home / Statistical Model	IJ	UNL	UNL	NL		N/R	N N				
17120 LOCUST DR	N/A	N		nknown		Age of Home / Statistical Model	U	UNL	UNL	NL	N	N/R	N .				
17116 ELM DR	N/A	N	N U	nknown	1962	Age of Home / Statistical Model	U	UNL	UNL	NL	N	N/R	N				
17202 ELM DR	N/A	N	N U	nknown	1963	Age of Home / Statistical Model	U	UNL	UNL	NL	N	N/R	N				
2903 GREENWOOD RD	N/A	N	N U	nknown	1970	Age of Home / Statistical Model	U	UNL	UNL	NL	N	N/R	N				
3555 MARSEILLE LN	N/A	N	N U	nknown	1976	Age of Home / Statistical Model	U	UNL	UNL	NL	N	N/R	N				
3304 WOODWORTH PL	N/A	N		nknown		Age of Home / Statistical Model	U	U	UNL	U	N	N/R	N				
17203 ELM DR	N/A	N		nknown		Age of Home / Statistical Model	U 	UNL	UNL	NL 	N 	N/R	N 				
3123 SHAGBARK LN 18509 RIVER RD	N/A N/A	N		nknown		Age of Home / Statistical Model Age of Home / Statistical Model	U	UNL	UNL	NL	N N	N/R N/R	N N				
17204 ELM DR	N/A	N		nknown		Age of Home / Statistical Model Age of Home / Statistical Model	11	LINI	UNL	NL	N	N/R	N N				
3416 MONTMARTE AVE	N/A	N		nknown		Age of Home / Statistical Model	U	UNL	UNL	NL	N	N/R	N .				
3609 RIVER RD	N/A	N		nknown		Age of Home / Statistical Model	U	UNL	UNL	NL	N	N/R	N				
2714 KNOLLWOOD PL	N/A	N		nknown		Age of Home / Statistical Model	U	U	UNL	U	N	N/R	N				
3604 PEACH GROVE LN	N/A	Υ	N U	nknown	1971	Age of Home / Statistical Model	U	UNL	UNL	NL	N	N/R	N				
3405 CHAMBORD LN	N/A	N	N U	nknown	1972	Age of Home / Statistical Model	U	UNL	UNL	NL	N	N/R	N				
17122 CENTRAL PARK AVE	N/A	N	N U	nknown		Age of Home / Statistical Model	U	UNL	UNL	NL	N	N/R	N				
17205 ELM DR	N/A	N		nknown		Age of Home / Statistical Model	U	U	UNL	U	N	N/R	N				
3605 RIVER RD	N/A	N		nknown		Age of Home / Statistical Model	U	UNL	UNL	NL	N	N/R	N				
17802 RIDGEWOOD DR	N/A	N 		nknown		Age of Home / Statistical Model	U 	UNL	UNL	NL	N 	N/R	N				
3550 MARSEILLE LN	N/A N/A	N		nknown		Age of Home / Statistical Model Age of Home / Statistical Model	U	UNL	UNL	NL	N	N/R N/R	N N				
3614 PEACH GROVE LN 3901 EDGEWATER DR	N/A	N		nknown		Age of Home / Statistical Model	11	LINI	UNL	NI	N	N/R	N N				
17606 ARLINGTON LN	N/A	N		nknown		Age of Home / Statistical Model	U	LINI	LINI	NI	N	N/R	N N				
17015 CENTRAL PARK AVE	N/A	N		nknown		Age of Home / Statistical Model	U	UNL	UNL	NL	N	N/R	N				
3702 TAMARIND LN	N/A	N		nknown		Age of Home / Statistical Model	U	UNL	UNL	NL		N/R	N				
17311 PEACH GROVE LN	N/A	N	N U	nknown	1971	Age of Home / Statistical Model	U	UNL	UNL	NL	N	N/R	N				
17801 STONEBRIDGE DR	N/A	N	N U	nknown	1972	Age of Home / Statistical Model	U	UNL	UNL	NL	N	N/R	N				
3407 WOODWORTH PL	N/A	N	N U	nknown	1962	Age of Home / Statistical Model	U	UNL	UNL	NL	N	N/R	N				
3521 MAPLE LN	N/A	N	N U	nknown		Age of Home / Statistical Model	U	UNL	UNL	NL	N	N/R	N				
3321 HICKORY LN	N/A	N		nknown		Age of Home / Statistical Model	U	U	UNL	U	N	N/R	N				
17110 MAGNOLIA DR	N/A	N 		nknown		Age of Home / Statistical Model	U 	UNL	UNL	NL 	N 	N/R	N				
17209 ELM DR 17118 MAGNOLIA DR	N/A N/A	N		nknown		Age of Home / Statistical Model Age of Home / Statistical Model	U	UNL	UNL	NL	N	N/R N/R	N N				
3421 MAPLE LN	N/A	N		nknown		Age of Home / Statistical Model	U	LINI	UNL	NI	N	N/R	N				
3612 COVENTRY CT	N/A	N		nknown		Age of Home / Statistical Model	U	UNL	UNL	NL	N	N/R	N .				
17809 STONEBRIDGE DR	N/A	N	N U	nknown	1971	Age of Home / Statistical Model	U	UNL	UNL	NL	N	N/R	N				
3107 SHAGBARK LN	N/A	N		nknown		Age of Home / Statistical Model	U	UNL	UNL	NL	N	N/R	N				
3618 WHEELWOOD CT	N/A	N	N U	nknown	1971	Age of Home / Statistical Model	U	UNL	UNL	NL	N	N/R	N				
17015 MAGNOLIA DR	N/A	N	N U	nknown	1969	Age of Home / Statistical Model	U	UNL	UNL	NL	N	N/R	N				
17814 RIDGEWOOD DR	N/A	N		nknown		Age of Home / Statistical Model	U	UNL	UNL	NL	N	N/R	N				
17830 RIDGEWOOD DR	N/A	N		nknown		Age of Home / Statistical Model	U	UNL	UNL	NL	N	N/R	N				
3106 SHAGBARK LN	N/A	N		nknown		Age of Home / Statistical Model	U	UNL	UNL	NL	N	N/R	N				
3710 WELLINGTON DR	N/A N/A	N		nknown		Age of Home / Statistical Model	U	UNL	UNL	NL	N N	N/R N/R	N N				
17710 GRANDVIEW DR 17812 RIDGEWOOD DR	N/A N/A	N		nknown		Age of Home / Statistical Model Age of Home / Statistical Model	II	LINI	UNL	NI	N	N/R N/R	N.				
3902 CARRINGTON DR	N/A	N		nknown		Age of Home / Statistical Model Age of Home / Statistical Model	IJ	UNL	UNL	NL	N	N/R	N				
3317 HICKORY LN	N/A	N		nknown		Age of Home / Statistical Model	U	UNL	UNL	NL	N	N/R	N				
17919 NORMANDY LN	N/A	N		nknown		Age of Home / Statistical Model	U	UNL	UNL	NL	N	N/R	N				
17012 MAGNOLIA DR	N/A	N		nknown		Age of Home / Statistical Model	U	UNL	UNL	NL	N	N/R	N				
3418 HAZEL LN	N/A	N	N U	nknown	1962	Age of Home / Statistical Model	U	UNL	UNL	NL	N	N/R	N				
17612 GRANDVIEW DR	N/A	N	N U	nknown	1962	Age of Home / Statistical Model	U	UNL	UNL	NL	N	N/R	N				
3401 SEINE CT	N/A	N	N U	nknown		Age of Home / Statistical Model	U	UNL	UNL	NL	N	N/R	N				
3617 PEACH GROVE LN	N/A	N		nknown		Age of Home / Statistical Model	U	UNL	UNL	NL	N	N/R	N				
17818 RIDGEWOOD DR	N/A	N		nknown		Age of Home / Statistical Model	U	UNL	UNL	NL	N	N/R	N				
3405 SEINE CT	N/A	N		nknown		Age of Home / Statistical Model	U	UNL	UNL	NL	N	N/R	N N				
3314 HICKORY LN	N/A N/A	N		nknown		Age of Home / Statistical Model Age of Home / Statistical Model	U II	U	UNL	U	N	N/R N/R	N N				
2722 CHERRYWOOD LN 3111 SMOKETREE CT	N/A N/A	N		nknown		Age of Home / Statistical Model Age of Home / Statistical Model	IJ	UNI	UNL	NI.	N	N/R	N N				
3308 HAZEL LN	N/A	N		nknown		Age of Home / Statistical Model	U	U	UNL	U	N	N/R	N				
JJOO TIMELL LIN	114/75	114	[U	TIKHOWII	1900	nge of Home / Statistical Model	l _C	ı~	OITL	<u> </u>	li.a	14/11	14				

1272 CARRING NO. N. N. N. Saleson 1387 Age of Home Zaintical Model D. D. D. D. D. N. N. N.																	
Company	Comico Address		Is this a high-risk				Source of Information Used for Service Line	Gooseneck/	PWS-Owned Service			Service Line Material			Date Lead Service Line	Material of Service Line	
Marie	Service Address	number.	Facility or Area?	Submitted Inventory	Installed		Identification	Pigtail	Line Material			ever downstream of			Replaced	Replacement	
March Marc												Leau:					
Marchard Marchard		.,,	N I	N				U	UNL	UNL	NL	N		N			
Tell Conference Conference		1477	N	N N				U	UNL	UNL	NL	N		N			
Section Sect			N	N N			,	U	UNL	UNL	NL	N		N			
Section Sect			N	N			-	U	UNL	UNL	NL	N	N/R	N			
March Marc	17112 MAGNOLIA DR	N/A	N	N	Unknown	1969	Age of Home / Statistical Model	U	UNL	UNL	NL	N	N/R	N			
March Marc	17210 PEACH GROVE LN	N/A	N	N	Unknown	1971	Age of Home / Statistical Model	U	UNL	UNL	NL	N	N/R	N			
Marganger Marg			N	N			·	U	UNL	UNL	NL	N		N			
Section of the color		,	N I	N N				U	UNL	UNL	NL	N		N			
2000 2000		1477	N N	N N				11	UNL	LINI	II	N N		N			
288 548 54		.,,	N	N .			,	U	UNL	UNL	NL	N	.,	N			
Second Content	18602 AUGUSTA LN	N/A	N	N		1998	Age of Home / Statistical Model	U	UNL	UNL	NL	N	N/R	N			
Section Sect	3712 WELLINGTON DR	N/A	N	N	Unknown	1971	Age of Home / Statistical Model	U	UNL	UNL	NL	N	N/R	N			
Marging 1965 1975	17116 MAGNOLIA DR	N/A	Υ	N	Unknown	1969	Age of Home / Statistical Model	U	UNL	UNL	NL	N	N/R	N			
1500 1500			N	N				U	UNL	UNL	NL	N		N			
200.000.000 200.0000 200.0000 200.00000 200.00000 200.00000 200.00000 200.00000 200.00000 200.00000 200.00000 200.00000 200.00000 200.00000 200.00000 200.000000 200.00000 200.00000 200.00000 200.00000 200.00000 200.00000 200.00000 200.00000 200.00000 200.00000 200.00000 200.00000 200.00000 200.00000 200.00000 200.000000 200.000000 200.000000 200.000000 200.000000 200.000000 200.000000 200.000000 200.000000 200.000000 200.0000000 200.000000000 200.0000000000		,	N I	N .				U	U	UNL	U	N		N			1
March Marc		1.4	N N	N N			·	U II	LINI	LINI	NI.	N N	.,	N			
Mathematical Math		.,,	N	N				U	U	UNL	U	N		N			
Manual Part	3604 LAUREL LN	N/A	N	N	Unknown	1968	Age of Home / Statistical Model	U	UNL	UNL	NL	N	N/R	N			
Proceedings	17909 NORMANDY LN	N/A	N	N	Unknown	1974	Age of Home / Statistical Model	U	UNL	UNL	NL	N	N/R	N			
1882-1984 1	3812 EDGEWATER DR	N/A	N I	N	Unknown	1993	Age of Home / Statistical Model	U	UNL	UNL	NL	N	N/R	N			
1982 1982		1477	N	N				U	UNL	UNL	NL	N		N			
Transport St. St.		.,,	N I	N			,	U	UNL	UNL	NL	N		N			1
Second Content		1.4	N	N N			,	U	UNL	UNL	NL	N	,	N			
Manual Name		.,,	N	N N				IJ	LINI	LINI	NI	N N		N			
No. No.		.,,	N	N			,	U	UNL	UNL	NL	N	N/R	N			
1972 CATE CATE AND	17123 CENTRAL PARK AVE	N/A	N	N	Unknown	1966	Age of Home / Statistical Model	U	UNL	UNL	NL	N	N/R	N			
1.00 1.00	17809 GRANDVIEW DR	N/A	N	N	Unknown	1961	Age of Home / Statistical Model	U	UNL	UNL	NL	N	N/R	N			
1985 1985	17617 CENTRAL PARK AVE	N/A	N	N	Unknown	1995	Age of Home / Statistical Model	U	UNL	UNL	NL	N	N/R	N			
1.00 1.00		.,,	N	N			,	U	UNL	UNL	NL	N		N			1
		1.4	N I	N			,	U 	UNL	UNL	NL	N		N			
1300 1300		.,,	N I	N N				U	UNL	UNL	NL	N		N			
1997 1997		.,,	N	N			,	IJ	UNL	UNL	NI.	N	.,,	N			
1908 1908 1909		N/A	N	N			-	U	UNL	UNL	NL	N	N/R	N			1
120 120	17605 ARLINGTON LN	N/A	N	N	Unknown	1993	Age of Home / Statistical Model	U	UNL	UNL	NL	N	N/R	N			
1865 CARRINGTON DR	3309 HAZEL LN	N/A	N	N	Unknown	1960	Age of Home / Statistical Model	U	U	UNL	U	N	N/R	N			1
Signature Sign		N/A	N	N			,	U	UNL	UNL	NL	N	N/R	N			-
1972 CARRIANTON DR			N	N				U	UNL	UNL	NL	N	.,,	N			
3305 STRAMWOOD DR N/A N N N N N N N N N N N N N N N N N N		.,,	N	N				U II	UNL	UNL	NI.	N		N			
3765 STREAM/OOD DR N/A N N D Unknown 1995. Age of Home U 1,00 UNL UNL NL N		· ·	N	N				U	ONE	OHE	NL	N	•	N			
1712 1712 1713 1714		-	N	N				U	UNL		NL	N	,	N			
1716 LOCUST DR N/A N N Unknown 1966 Age of Home / Statistical Model U UNL UNL NL N N N/R N N N N Unknown 1998 Age of Home / Statistical Model U UNL UNL NL N N N/R N N N N N N N N N N N N N N N N	17712 GRANDVIEW DR	N/A	N	N	Unknown			U	UNL	UNL	NL	N	N/R	N			
1805 MARINGTON DR	17516 OAKWOOD DR	N/A	N	N	Unknown			U	U	UNL	U	N	N/R	N			
1850 MICHAELCT N/A N N N N Unknown 1995 Age of Home / Statistical Model U UNL UNL NL N N N/R N N N N N N N Unknown 1995 Age of Home / Statistical Model U UNL UNL NL N N N/R N N N N N N N N N N N N N N N N		.,,	N	N				U	UNL	UNL	NL	N		N			
3419 LAURELLIN N/A N N N N N Unknown 1964 Age of Home / Statistical Model U UNL UNL NL NL N N/R N N N N N N N N N N N N N N N N N		.,,	N	N N			,	U	ONE		NL	N	.,,	N			
1830 CARRINGTON DR N/A N N N Unknown 1998 Age of Home / Statistical Model U UNL UNL NL N N N/R N N N N N N Unknown 1998 Age of Home / Statistical Model U UNL UNL NL N N N/R N N N N N N N N Unknown 1998 Age of Home / Statistical Model U UNL UNL NL N N N/R N N N N N N N N N N N N N N N N		,	N	N				U II	LINI	OHE	NI	N N	•	N			
1845 CARRINGTON CT N/A N N N Unknown 1998 Age of Home / Statistical Model U UNL UNL NL NL N N/R N N/R N N N N		1.4	N	N				U	UNL	OITE	NL	N	.,	N			
17101 CENTRAL PARK AVE N/A N N N N N N N N N N N N N N N N N N			N	N				U	0112		NL	N	, , , , , , , , , , , , , , , , , , ,	N			
2703 KNOLLWOOD PL N/A N N N N N N N N N N N N N N N N N N		N/A	N	N				U	UNL	UNL	NL	N	N/R	N			
17102 CENTRAL PARK AVE N/A N N N N N N N N N N N N N N N N N N	3906 EDGEWATER DR	N/A	N	N	Unknown	1997	Age of Home / Statistical Model	U	UNL	UNL	NL	N	N/R	N			
3419 MONTMARTE AVE N/A N N N Unknown 1974 Age of Home / Statistical Model U UNL UNL NL N N N/R N N N N N N N N Unknown 1995 Age of Home / Statistical Model U UNL NL NL N N/R N N N N N N N N N N N N N N N N N		N/A	N	N				U	U	UNL	U	N	N/R	N			
3702 EDGEWATER DR N/A N N N Unknown 1995 Age of Home / Statistical Model U UNL UNL NL N N/R N N/R N N N N		,	N	N				U	UNL	OIVE	NL	N	.,,	N			
3623 PEACH GROVE LN N/A N N Unknown 1971 Age of Home / Statistical Model U UNL UNL NL N N/R N N/R N 18120 VERSAILLES LN N/A N N Unknown 1976 Age of Home / Statistical Model U UNL UNL NL N N/R N/R		,	N	N				U	UNL	UNL	NL	N	,	N			
18120 VERSAILLES LN N/A N N Unknown 1976 Age of Home / Statistical Model U UNL UNL NL N N/R N		1.4	N	N N				II .	LINI	LINI	INL NI	N N		N			
		,	N	N				U	UNL	UNL	NL	N		N			
	18416 STONECREEK DR		N	N				U	UNL	UNL	NL	N	N/R	N			

Service Address	Lead and Copper Sample site number.	Is this a high-risk Facility or Area?	Identified Since Last S			Source of Information Used for Service Line Identification	Gooseneck/ Pigtail	PWS-Owned Service Line Material	Customer Side Service Line Material	Classification for Entire Serivice Line	Was Galvanized Service Line Material ever downstream of Lead?		Was a Lead Service Line Previously Replaced at this Location?	Date Lead Service Line Replaced	Material of Service Line Replacement	Has the customer refused access to the property?	Date of customer waiver or IDPH notification, if customer refused access to property
3403 SEINE CT	N/A	N	N Ui	nknown	1975	Age of Home / Statistical Model	U	UNL	UNL	NL	N	N/R	N				
3316 WOODWORTH PL	N/A	N	N U	nknown	1961	Age of Home / Statistical Model	U	UNL	UNL	NL	N	N/R	N				
18505 RIVER RD	N/A	N	-	nknown		Age of Home / Statistical Model	U	UNL	UNL	NL		N/R	N				
17115 MAGNOLIA DR	N/A	N		nknown		Age of Home / Statistical Model	U 	UNL	UNL	NL 	N 	N/R	N 				
3427 MAPLE LN 3329 MONTMARTE AVE	N/A N/A	N		nknown		Age of Home / Statistical Model Age of Home / Statistical Model	U	LINI	UNL	NL	N	N/R N/R	N				
36 CARRINGTON CT	N/A	N		nknown		Age of Home / Statistical Model	11	UNI	UNL	NI	N	N/R	N N				
17809 RIDGEWOOD DR	N/A	N		nknown		Age of Home / Statistical Model	U	UNI	UNL	NL	N	N/R	N				
3306 HAZEL LN	N/A	N		nknown		Age of Home / Statistical Model	U	U	UNL	U	N	N/R	N				
18454 CARRINGTON CT	N/A	N	N Ui	nknown		Age of Home / Statistical Model	U	UNL	UNL	NL	N	N/R	N				
17816 RIDGEWOOD DR	N/A	N	N Ui	nknown	1971	Age of Home / Statistical Model	U	UNL	UNL	NL	N	N/R	N				
17006 LOCUST DR	N/A	N	N U	nknown	1967	Age of Home / Statistical Model	U	UNL	UNL	NL	N	N/R	N				
17201 ELM DR	N/A	N	N Uı	nknown	1962	Age of Home / Statistical Model	U	UNL	UNL	NL	N	N/R	N				
17500 OAKWOOD DR	N/A	N	N Uı	nknown	1963	Age of Home / Statistical Model	U	UNL	UNL	NL	N	N/R	N				
17316 BURR OAK LN	N/A	N		nknown		Age of Home / Statistical Model	U	UNL	UNL	NL	N	N/R	N				
2912 BUTTONWOOD WALK	N/A	N		nknown		Age of Home / Statistical Model	U	UNL	UNL	NL	N	N/R	N				
17100 ELM DR	N/A	N		nknown		Age of Home / Statistical Model	U	UNL	UNL	NL	N	N/R	N				
17702 OAKWOOD DR	N/A	N		nknown		Age of Home / Statistical Model	U 	UNL	UNL	NL 	N 	N/R	N 				
3316 BIRCHWOOD DR 17613 GRANDVIEW ST	N/A N/A	N		nknown		Age of Home / Statistical Model Age of Home / Statistical Model	U II	UNL	UNL	NL	N N	N/R N/R	N N				
3504 HAZEL LN	N/A	N		nknown		Age of Home / Statistical Model	U	UNI	UNL	NI	N	N/R	N				
17712 DOGWOOD LN	N/A	N		nknown		Age of Home / Statistical Model	U	UNL	UNL	NL	N	N/R	N				
3602 BIRCHWOOD DR	N/A	N		nknown		Age of Home / Statistical Model	U	UNL	UNL	NL	N	N/R	N				
17700 PEBBLEWOOD LN	N/A	N		nknown		Age of Home / Statistical Model	U	UNL	UNL	NL	N	N/R	N				
2918 BUTTONWOOD WALK	N/A	N	N Ui	nknown	1970	Age of Home / Statistical Model	U	UNL	UNL	NL	N	N/R	N				
3406 HAZEL LN	N/A	N	N U	nknown	1960	Age of Home / Statistical Model	U	U	UNL	U	N	N/R	N				
3415 HICKORY LN	N/A	N	N Ui	nknown	1974	Age of Home / Statistical Model	U	UNL	UNL	NL	N	N/R	N				
2617 TURTLE CREEK DR	N/A	N	N U	nknown		Age of Home / Statistical Model	U	U	UNL	U		N/R	N				
3502 WOODWORTH PL	N/A	N		nknown		Age of Home / Statistical Model	U	UNL	UNL	NL	N	N/R	N				
3604 BIRCHWOOD DR	N/A	N		nknown		Age of Home / Statistical Model	U	UNL	UNL	NL 	N	N/R	N				
3561 W 175TH ST	N/A N/A	N		nknown		Age of Home / Statistical Model	U 	UNL	UNL	NL 	N 	N/R	N				
17804 DOGWOOD LN 3417 MAPLE LN	N/A N/A	N		nknown		Age of Home / Statistical Model Age of Home / Statistical Model	U	UNL	UNL	NL	N	N/R N/R	N				
2909 BUTTONWOOD WALK	N/A	N		nknown		Age of Home / Statistical Model	U	LINI	UNL	NI	N	N/R	N				
17801 GRANDVIEW DR	N/A	N		nknown		Age of Home / Statistical Model	U	UNL	UNL	NI	N	N/R	N				
3509 LAUREL LN	N/A	Y		nknown		Age of Home / Statistical Model	U	UNL	UNL	NL	N	N/R	N				
3520 MAPLE LN	N/A	N	N Ui	nknown	1964	Age of Home / Statistical Model	U	UNL	UNL	NL	N	N/R	N				
17805 DOGWOOD LN	N/A	N	N Uı	nknown	1961	Age of Home / Statistical Model	U	UNL	UNL	NL	N	N/R	N				
3518 MAPLE LN	N/A	N	N U	nknown	1962	Age of Home / Statistical Model	U	UNL	UNL	NL	N	N/R	N				
3616 GLYNWOOD LN	N/A	N	N Uı	nknown	1971	Age of Home / Statistical Model	U	UNL	UNL	NL	N	N/R	N				
3318 BIRCHWOOD DR	N/A	N	N Ui	nknown	1970	Age of Home / Statistical Model	U	UNL	UNL	NL	N	N/R	N				
3614 WELLINGTON CT	N/A	N		nknown		Age of Home / Statistical Model	U	UNL	UNL	NL	N	N/R	N				
17719 DOGWOOD LN	N/A	N		nknown		Age of Home / Statistical Model	U	UNL	UNL	NL	N	N/R	N				
3421 HICKORY LN	N/A	N		nknown		Age of Home / Statistical Model	U	UNL	UNL	NL	N N	N/R	N				
3513 CHESTNUT DR 17007 MAGNOLIA DR	N/A N/A	N		nknown		Age of Home / Statistical Model Age of Home / Statistical Model	U II	UNL	UNL	NI	N N	N/R N/R	N				
3319 HICKORY LN	N/A N/A	N		nknown		Age of Home / Statistical Model Age of Home / Statistical Model	II	II	UNL	II	N	N/R	N				
3507 MAPLE LN	N/A	N		nknown		Age of Home / Statistical Model	U	UNL	UNL	NL	N	N/R	N .				
17710 DOGWOOD LN	N/A	N	i i	nknown		Age of Home / Statistical Model	U	UNL	UNL	NL	N	N/R	N				
17603 CENTRAL PARK AVE	N/A	N		nknown		Age of Home / Statistical Model	U	UNL	UNL	NL	N	N/R	N				
17705 PEBBLEWOOD LN	N/A	N		nknown		Age of Home / Statistical Model	U	UNL	UNL	NL	N	N/R	N				
17313 BURR OAK LN	N/A	N	N Ui	nknown	1966	Age of Home / Statistical Model	U	UNL	UNL	NL	N	N/R	N				
17410 WELLINGTON DR	N/A	N	N Uı	nknown	1973	Age of Home / Statistical Model	U	UNL	UNL	NL	N	N/R	N				
17113 LINDEN DR	N/A	N		nknown		Age of Home / Statistical Model	U	UNL	UNL	NL	N	N/R	N				
17114 MAGNOLIA DR	N/A	N		nknown		Age of Home / Statistical Model	U	UNL	UNL	NL	N	N/R	N				
3405 HICKORY LN	N/A	N		nknown		Age of Home / Statistical Model	U	UNL	UNL	NL	N	N/R	N				
17119 MAGNOLIA DR	N/A	N		nknown		Age of Home / Statistical Model	U	UNL	UNL	NL 	N 	N/R	N				
17109 MAGNOLIA DR	N/A	N		nknown		Age of Home / Statistical Model	U	UNL	UNL	NL	N	N/R	N				
17612 ARLINGTON LN	N/A N/A	N N		nknown		Age of Home / Statistical Model	U	U	UNL	U NI	N N	N/R N/R	N N				
3212 W 172ND CT 17008 MAGNOLIA DR	N/A N/A	N		nknown		Age of Home / Statistical Model Age of Home / Statistical Model	U II	UNL	UNL	NI	N	N/R N/R	N .				
3420 HAZEL LN	N/A N/A	N		nknown		Age of Home / Statistical Model Age of Home / Statistical Model	U	UNL	UNL	NI	N	N/R	N .				
3223 WOODWORTH PL	N/A	N		nknown		Age of Home / Statistical Model	U	U	UNL	U	N	N/R	N				
DEED WOODWOMITTE	1.97	i	ı. . U	IOWII	1300	ripe of Frome / Statistical Would	<u> ~ </u>	ı~	U-11L	ı~	l·•	1.4/15					<u> </u>

	Lead and Copper	Is this a high-risk		Year PWS-Owned		Source of Information Used for Service Line	Gooseneck/	PWS-Owned Service	Customer Side	Classification for	Was Galvanized Service Line Material		Was a Lead Service Line	Date Lead Service Line	Material of Service Line	Has the customer	Date of customer waiver or IDPH notification, if
Service Address	Sample site number.	Facility or Area?	Identified Since Last Submitted Inventory	Service Line was Installed	Side Service Line was Installed	Identification	Pigtail	Line Material	Service Line Material	Entire Serivice Line	ever downstream of	Notified of Lead Service Line	Previously Replaced at this Location?	Replaced	Replacement	refused access to the property?	customer refused access
	number.			mstaneu	was mistaneu				Wiaterial	Line	Lead?	Jei vice Line	1113 2000110111			J.C. J.C. I.	to property
17010 MAGNOLIA DR	N/A	Υ	N	Unknown	1970	Age of Home / Statistical Model	U	UNL	UNL	NL	N	N/R	N				
3612 WELLINGTON CT	N/A	N	N	Unknown	1971	Age of Home / Statistical Model	U	UNL	UNL	NL	N	N/R	N				
3523 MAPLE LN	N/A	N	N	Unknown	1962	Age of Home / Statistical Model	U	UNL	UNL	NL	N	N/R	N				
17106 MAGNOLIA DR	N/A	N	N	Unknown		Age of Home / Statistical Model	U	UNL	UNL	NL	N	N/R	N				
17805 OAKWOOD DR	N/A	N	N	Unknown		Age of Home / Notified by Customer	U	UNL	C	NL	N	N/R N/R	N				
17802 DOGWOOD LN 3420 CHESTNUT DR	N/A N/A	N	N	Unknown Unknown		Age of Home / Notified by Customer Age of Home / Notified by Customer	U II	UNL	<u> </u>	NI.	N	N/R	N				
3424 BIRCHWOOD DR	N/A	N	N	Unknown		Age of Home / Notified by Customer	U	UNL	C	NL	N	N/R	N				
17518 BUTTERNUT RD	N/A	N	N	Unknown	1962	Age of Home / Notified by Customer	U	UNL	С	NL	N	N/R	N				
17610 OAKWOOD DR	N/A	N	N	Unknown	1960	Age of Home / Notified by Customer	U	U	С	U	N	N/R	N			<u> </u>	
3308 TULIP DR	N/A	N	N	Unknown		Age of Home / Statistical Model	U	UNL	L	L	N	4/30/2024	N				
18112 FOUNTAINEBLEAU DR	N/A	N	N	Unknown		Age of Home / Statistical Model	U 	UNL	L .	L .	N 	4/30/2024	N 				
18114 FOUNTAINEBLEAU DR 2726 LARKSPUR LN	N/A N/A	N	N	Unknown Unknown		Age of Home / Statistical Model Age of Home / Statistical Model	<u>U</u>	UNL	L.	L	N N	4/30/2024 4/30/2024	N				
2642 W 175TH ST	N/A	N	N	Unknown		Age of Home / Statistical Model	U	UNL	L	L	N	4/30/2024	N				
3600 CHAMBORD LN	N/A	Υ	N	Unknown	Unknown	<null> / Statistical Model</null>	U	U	L	L	N	4/30/2024	N				
18453 STONECREEK DR	N/A	N	N	Unknown	1999	Age of Home / Statistical Model	U	UNL	L	L	N	4/30/2024	N				
3919 CARRINGTON CT	N/A	N	N	Unknown		Age of Home / Statistical Model	U	UNL	L	L	N	4/30/2024	N			<u> </u>	
17922 NORMANDY LN	N/A	N	N	Unknown		Age of Home / Statistical Model	U	UNL	L	L	N	4/30/2024	N				
2612 TURTLE CREEK DR 2719 TURTLE CREEK DR	N/A N/A	N	N	Unknown Unknown	Unknown	<null> / Statistical Model Age of Home / Statistical Model</null>	U	U	L	L	N	4/30/2024 4/30/2024	N				
18413 CARRINGTON CT	N/A N/A	N	N	Unknown		Age of Home / Statistical Model Age of Home / Statistical Model	<u>U</u>	UNL	L I	L	N	4/30/2024	N				
13 CARRINGTON CT	N/A	N	N	Unknown		Age of Home / Statistical Model	U	UNL	L	L	N	4/30/2024	N				
3200 W 183RD ST	N/A	N	N	Unknown		Age of Home / Statistical Model	U	UNL	L	L	N	4/30/2024	N				
3400 W 183RD ST	N/A	N	N	Unknown	1989	Age of Home / Statistical Model	U	UNL	L	L	N	4/30/2024	N				
3537 MARSEILLE LN	N/A	N	N	Unknown		Age of Home / Statistical Model	U	UNL	L	L	N	4/30/2024	N			<u> </u>	
3105 OAKWOOD DR	N/A	N	N	Unknown		Age of Home / Statistical Model	U	UNL	L	L	N	4/30/2024	N				
18232 KEDZIE AVE 17718 RIDGEWOOD DR	N/A N/A	N	N	Unknown Unknown		Age of Home / Statistical Model Age of Home / Statistical Model	<u>U</u>	UNL	L	L	N	4/30/2024 4/30/2024	N				
2716 LARKSPUR LN	N/A	N	N	Unknown		Age of Home / Statistical Model	U	UNL	L	L	N	4/30/2024	N				
11 CARRINGTON CT	N/A	N	N	Unknown		Age of Home / Statistical Model	U	UNL	L	L	N	4/30/2024	N				
18200 FOUNTAINEBLEAU DR	N/A	N	N	Unknown	1976	Age of Home / Statistical Model	U	UNL	L	L	N	4/30/2024	N				
3539 MARSEILLE LN	N/A	N	N	Unknown	1976	Age of Home / Statistical Model	U	UNL	L	L	N	4/30/2024	N				
18202 FOUNTAINEBLEAU DR	N/A	N	N	Unknown		Age of Home / Statistical Model	U	UNL	L	L	N	4/30/2024	N			<u> </u>	
18500 RIVER RD	N/A	N	N	Unknown		Age of Home / Statistical Model	U	UNL	L .	<u>L</u>	N	4/30/2024	N				
18527 MEADOW LN 18156 KEDZIE AVE	N/A N/A	N	N	Unknown Unknown		Age of Home / Statistical Model Age of Home / Statistical Model	<u>U</u>	UNL		L	N N	4/30/2024 4/30/2024	N				
18539 MEADOW LN	N/A	N	N	Unknown		Age of Home / Statistical Model	U	UNL	L	L	N	4/30/2024	N				
18110 VERSAILLES LN	N/A	N	N	Unknown		Age of Home / Statistical Model	U	UNL	L	L	N	4/30/2024	N				
18114 ORLEANS DR	N/A	N	N	Unknown	1975	Age of Home / Statistical Model	U	UNL	L	L	N	4/30/2024	N				
3709 STREAMWOOD DR	N/A	N	N	Unknown	1995	Age of Home / Statistical Model	U	UNL	L	L	N	4/30/2024	N				
3611 GLYNWOOD LN	N/A	N	N	Unknown		Age of Home / Statistical Model	U	UNL	L	L	N	4/30/2024	N				
15 CARRINGTON CT	N/A	N	N	Unknown		Age of Home / Statistical Model	<u>U</u>	UNL	<u>.</u>	<u>L</u>	N	4/30/2024	N				
18030 KEDZIE AVE 18028 KEDZIE AVE	N/A N/A	N	N	Unknown Unknown		Age of Home / Statistical Model Age of Home / Statistical Model	<u>U</u>	UNL	L	1	N N	4/30/2024 4/30/2024	N N				
18111 ORLEANS DR	N/A	N	N	Unknown		Age of Home / Statistical Model	U	UNL	L	L	N	4/30/2024	N				
18550 MEADOW LN	N/A	N	N	Unknown		Age of Home / Statistical Model	U	UNL	L	L	N	4/30/2024	N				
18113 ORLEANS DR	N/A	N	N	Unknown	1974	Age of Home / Statistical Model	U	UNL	L	L	N	4/30/2024	N				
3705 STREAMWOOD DR	N/A	N	N	Unknown		Age of Home / Statistical Model	U	UNL	L	L	N	4/30/2024	N				
18116 ORLEANS DR	N/A	N	N	Unknown		Age of Home / Statistical Model	U	UNL	L	L	N	4/30/2024	N				
18535 MEADOW LN	N/A	N	N	Unknown		Age of Home / Statistical Model Age of Home / Statistical Model	U	UNL	L	L	N	4/30/2024	N				
18109 ORLEANS DR 7 CARRINGTON CT	N/A N/A	N	N	Unknown Unknown		Age of Home / Statistical Model Age of Home / Statistical Model	U	UNL	L	L	N	4/30/2024 4/30/2024	N N				
18123 ORLEANS DR	N/A	N	N	Unknown		Age of Home / Statistical Model	U	UNL	L	L	N	4/30/2024	N				
17451 PALMER BLVD	N/A	N	N	Unknown		Age of Home / Statistical Model	U	UNL	L	L	N	4/30/2024	N				
2717 TURTLE CREEK DR	N/A	Υ	N	Unknown		Age of Home / Statistical Model	U	UNL	L	L	N	4/30/2024	N				
3906 STREAMWOOD DR	N/A	N	N	Unknown		Age of Home / Statistical Model	U	UNL	L	L	N	4/30/2024	N				
3708 STREAMWOOD DR	N/A	N	N	Unknown		Age of Home / Statistical Model	U	UNL	L	L	N	4/30/2024	N				
17004 NOVAK DR	N/A N/A	N	N	Unknown Unknown		<null> / Statistical Model Age of Home / Statistical Model</null>	U	UNI	L	L	N	4/30/2024 4/30/2024	N				
18140 KEDZIE AVE	IN/ M	IN .	I V	UIKIIUWII			U .	OIVL	L	L	IV		14				
17821 OLD TRAIL RD	N/A	N	N	Unknown	1977	Age of Home / Statistical Model	U	UNL	L		N	4/30/2024	N			\i	
17821 OLD TRAIL RD 18525 MEADOW LN	N/A N/A	N N	N N	Unknown Unknown		Age of Home / Statistical Model Age of Home / Statistical Model	U U	UNL	L	<u>L</u> L	N N	4/30/2024 4/30/2024	N N				

	Lead and Copper		Service Line Newly Ye	ar PWS-Owned	Vear Customer				Customer Side	Classification for	Was Galvanized	Date Customer	Was a Lead Service Line			Has the systeman	Date of customer waiver
Service Address	Sample site number.	Is this a high-risk Facility or Area?	Identified Since Last Se Submitted Inventory			Source of Information Used for Service Line Identification	Gooseneck/ Pigtail	PWS-Owned Service Line Material	Service Line Material	Entire Serivice Line	Service Line Material ever downstream of Lead?	Notified of Lead Service Line	Previously Replaced at this Location?	Date Lead Service Line Replaced	Material of Service Line Replacement	Has the customer refused access to the property?	or IDPH notification, if customer refused access to property
18519 MEADOW LN	N/A	N	N Un	nknown	1975	Age of Home / Statistical Model	U	UNL		1.	N	4/30/2024	N				
17002 NOVAK DR	N/A	N			Unknown	<null> / Statistical Model</null>	U	U	L	L	N	4/30/2024	N				
3711 STREAMWOOD DR	N/A	N	N Un	nknown	1995	Age of Home / Statistical Model	U	UNL	L	L	N	4/30/2024	N				
2614 W 175TH ST	N/A	N	N Un	nknown	1978	Age of Home / Statistical Model	U	UNL	L	L	N	4/30/2024	N				
18607 AUGUSTA LN	N/A	N		nknown		Age of Home / Statistical Model	U	UNL	L	L	N	4/30/2024	N				
2628 W 175TH ST	N/A	N		nknown		Age of Home / Statistical Model	U	U	<u>L</u>	<u>L</u>	N	4/30/2024	N 				
3409 GOLFVIEW DR 18504 MEADOW LN	N/A N/A	N		nknown		Age of Home / Statistical Model Age of Home / Statistical Model	U	UNL		L	N	4/30/2024 4/30/2024	N N				
18118 VERSAILLES LN	N/A	N		nknown		Age of Home / Statistical Model	U	UNL	L	L	N	4/30/2024	N N				
3427 MONTMARTE AVE	N/A	N		nknown		Age of Home / Statistical Model	U	UNL	L	L	N	4/30/2024	N				
17901 MILLSTONE RD	N/A	N	N Un	nknown	1990	Age of Home / Statistical Model	U	UNL	L	L	N	4/30/2024	N				
18585 MEADOW LN	N/A	N	N Un	nknown	Unknown	<null> / Statistical Model</null>	U	U	L	L	N	4/30/2024	N				
3302 LAUREL LN	N/A	N	-	nknown		Age of Home / Statistical Model	U	UNL	L	L	N	4/30/2024	N				
2915 GREENWOOD RD	N/A	N		nknown		Age of Home / Statistical Model	U	UNL	<u>L</u>	<u>L</u>	N	4/30/2024	N 				
18032 KEDZIE AVE	N/A N/A	N		nknown		Age of Home / Statistical Model	U	UNL		L	N	4/30/2024 4/30/2024	N N				
18507 MEADOW LN 3105 SMOKETREE CT	N/A	N		nknown		Age of Home / Statistical Model Age of Home / Statistical Model	U	UNL	L	L	N	4/30/2024	N				
3902 STREAMWOOD DR	N/A	N	-	ıknown		Age of Home / Statistical Model	U	UNL	L	L	N	4/30/2024	N				
3175 W 175TH ST	N/A	N		nknown		Age of Home / Statistical Model	U	UNL	L	L	N	4/30/2024	N				
17929 KEDZIE AVE	N/A	N	N Un	nknown	1998	Age of Home / Statistical Model	U	UNL	L	L	N	4/30/2024	N				
2715 TURTLE CREEK DR	N/A	N	N Un	nknown	1960	Age of Home / Statistical Model	U	U	L	L	N	4/30/2024	N				
3103 SMOKETREE CT	N/A	N	N Un	nknown	1977	Age of Home / Statistical Model	U	UNL	L	L	N	4/30/2024	N				
3813 STREAMWOOD DR	N/A	N		nknown		Age of Home / Statistical Model	U	UNL	L	L	N	4/30/2024	N				
3700 GLYNWOOD LN	N/A	N		nknown		Age of Home / Statistical Model	U	UNL	<u>L</u>	L	N	4/30/2024	N				
3458 GOLFVIEW DR 3116 OAKWOOD DR	N/A N/A	N		nknown		Age of Home / Statistical Model Age of Home / Statistical Model	U	UNL		L	N	4/30/2024 4/30/2024	N N				
17921 NORMANDY LN	N/A	N		nknown		Age of Home / Statistical Model	II	LINI	ı	ı	N	4/30/2024	N				
18114 VERSAILLES LN	N/A	N		nknown		Age of Home / Statistical Model	U	UNL	L	L	N	4/30/2024	N				
3714 BRIAR LN	N/A	N		nknown		Age of Home / Statistical Model	U	UNL	L	L	N	4/30/2024	N				
17608 ARLINGTON LN	N/A	N	N Un	nknown	1996	Age of Home / Statistical Model	U	UNL	L	L	N	4/30/2024	N				
18647 GOLFVIEW DR	N/A	N	N Un	nknown	1977	Age of Home / Statistical Model	U	UNL	L	L	N	4/30/2024	N				
18601 AUGUSTA LN	N/A	N	N Un	nknown		Age of Home / Statistical Model	U	UNL	L	L	N	4/30/2024	N				
3616 WHEELWOOD CT	N/A	N		nknown		Age of Home / Statistical Model	U	UNL	L	L	N	4/30/2024	N				
3412 CHAMBORD LN	N/A	N		nknown		Age of Home / Statistical Model	<u>U</u>	UNL	L	L	N	4/30/2024	N N				
3609 WELLINGTON CT 17300 APPLE TREE DR	N/A N/A	N	-	nknown		Age of Home / Statistical Model Age of Home / Statistical Model	U	UNL	L	L	N	4/30/2024 4/30/2024	N N				
3808 STREAMWOOD DR	N/A	N		nknown		Age of Home / Statistical Model	U	UNL	L	L	N	4/30/2024	N N				
3620 GLYNWOOD LN	N/A	N		nknown		Age of Home / Statistical Model	U	UNL	L	L	N	4/30/2024	N				
3703 BRIAR LN	N/A	N	N Un	nknown	1978	Age of Home / Statistical Model	U	UNL	L	L	N	4/30/2024	N				
3816 EDGEWATER DR	N/A	N	N Un	nknown	1996	Age of Home / Statistical Model	U	UNL	L	L	N	4/30/2024	N				
3416 CHAMBORD LN	N/A	N	N Un	nknown		Age of Home / Statistical Model	U	UNL	L	L	N	4/30/2024	N				
3315 HICKORY LN	N/A	N		nknown		Age of Home / Statistical Model	U	U	L	L	N	4/30/2024	N				
3423 MONTMARTE AVE	N/A	N		nknown		Age of Home / Statistical Model	U	UNL	L	L	N	4/30/2024	N N				
3532 GOLFVIEW DR 17300 PEACH GROVE LN	N/A N/A	N		nknown		Age of Home / Statistical Model Age of Home / Statistical Model	11	UNL	L	L	N	4/30/2024 4/30/2024	N N				
3450 GOLFVIEW DR	N/A	N		nknown		Age of Home / Statistical Model	U	UNL	L	L	N	4/30/2024	N .				
3613 COVENTRY CT	N/A	N		nknown		Age of Home / Statistical Model	U	UNL	L	L	N	4/30/2024	N				
18117 ORLEANS DR	N/A	N		nknown		Age of Home / Statistical Model	U	UNL	L	L	N	4/30/2024	N				
3712 BRIAR LN	N/A	N	N Un	ıknown	1978	Age of Home / Statistical Model	U	UNL	L	L	N	4/30/2024	N				
3612 ROBERT CT	N/A	N	N Un	nknown	Unknown	<null> / Statistical Model</null>	U	U	L	L	N	4/30/2024	N				
18119 CHARLEMAGNE AVE	N/A	N	N Un	nknown		Age of Home / Statistical Model	U	UNL	L	L	N	4/30/2024	N				
18121 ORLEANS DR	N/A	N		known		Age of Home / Statistical Model	U	UNL	L	L	N	4/30/2024	N				
3907 STREAMWOOD DR	N/A N/A	N		nknown		Age of Home / Statistical Model	U	UNL	L	L	N	4/30/2024	N N				
18616 GOLFVIEW DR 3905 RIVER RD	N/A N/A	N		nknown		Age of Home / Statistical Model Age of Home / Statistical Model	II	UNL	L		N	4/30/2024 4/30/2024	N				
18415 CARRINGTON CT	N/A	N		nknown		Age of Home / Statistical Model	U	UNL	L	L	N	4/30/2024	N				
3904 STREAMWOOD DR	N/A	N		nknown		Age of Home / Statistical Model	U	UNL	L	L	N	4/30/2024	N				
18154 KEDZIE AVE	N/A	N		nknown		Age of Home / Statistical Model	U	UNL	L	L	N	4/30/2024	N				
3618 GLYNWOOD LN	N/A	N	N Un	ıknown	1972	Age of Home / Statistical Model	U	UNL	L	L	N	4/30/2024	N				
17515 CENTRAL PARK AVE	N/A	N	N Un	nknown		Age of Home / Statistical Model	U	UNL	L	L	N	4/30/2024	N				
3817 STREAMWOOD DR	N/A	N		nknown		Age of Home / Statistical Model	U	UNL	L	L	N	4/30/2024	N				
18570 MEADOW LN	N/A	N		nknown		Age of Home / Statistical Model	U	UNL	L	L	N	4/30/2024	N				
18533 MEADOW LN	N/A	N	N Un	nknown	1975	Age of Home / Statistical Model	U	UNL	L	<u> </u> L	N	4/30/2024	N				

											Was Galvanized						
Service Address	Lead and Copper Sample site	Is this a high-risk	Service Line Newly Y Identified Since Last			Source of Information Used for Service Line	Gooseneck/	PWS-Owned Service	Customer Side Service Line	Classification for Entire Serivice	Service Line Material		Was a Lead Service Line Previously Replaced at		Material of Service Line	Has the customer refused access to the	Date of customer waiver or IDPH notification, if
	number.	Facility or Area?	Submitted Inventory	Installed	was Installed	Identification	Pigtail	Line Material	Material	Line	ever downstream of Lead?	Service Line	this Location?	Replaced	Replacement	property?	customer refused access to property
10EGE MEADOWIN	N/A	N	N	Jnknown	1075	Age of Home / Statistical Model	Ш	UNI	ı		N	4/30/2024	N				
18505 MEADOW LN 17509 KEDZIE AVE	N/A	N		Jnknown		Age of Home / Statistical Model	IJ	LINI	ı	L	N	4/30/2024	N N				
3907 RIVER RD	N/A	N		Jnknown		Age of Home / Statistical Model	U	UNL	L	L	N	4/30/2024	N				
7 E CARRIAGEWAY DR	N/A	N	N U	Jnknown	Unknown	<null> / Statistical Model</null>	U	U	L	L	N	4/30/2024	N				
17408 WELLINGTON DR	N/A	N	N U	Jnknown	1973	Age of Home / Statistical Model	U	UNL	L	L	N	4/30/2024	N				
17302 PEACH GROVE LN	N/A	N	-	Jnknown		Age of Home / Statistical Model	U	UNL	L	L	N	4/30/2024	N				
18640 GOLFVIEW DR	N/A	N		Jnknown		Age of Home / Statistical Model	U	UNL	<u>L</u>	<u>L</u>	N	4/30/2024	N 				
17577 KEDZIE AVE 17501 KEDZIE AVE	N/A N/A	N		Jnknown Jnknown		Age of Home / Statistical Model Age of Home / Statistical Model	U	LINI	L	<u> </u>	N	4/30/2024 4/30/2024	N N				
3806 STREAMWOOD DR	N/A	N		Jnknown		Age of Home / Statistical Model	U	UNL	L	L	N	4/30/2024	N				
3612 GLYNWOOD LN	N/A	N	N U	Jnknown		Age of Home / Statistical Model	U	UNL	L	L	N	4/30/2024	N				
3615 COVENTRY CT	N/A	N	N U	Jnknown	1971	Age of Home / Statistical Model	U	UNL	L	L	N	4/30/2024	N				
3615 WHEELWOOD CT	N/A	N	N U	Jnknown	1976	Age of Home / Statistical Model	U	UNL	L	L	N	4/30/2024	N				
3703 PEACH GROVE LN	N/A	N	N U	Jnknown		Age of Home / Statistical Model	U	UNL	L	L	N	4/30/2024	N				
17901 LAWNDALE AVE	N/A	N		Jnknown		Age of Home / Statistical Model	U	U	<u>L</u>	<u>L</u>	N	4/30/2024	N 				
3904 EDGEWATER DR 3612 WHEELWOOD CT	N/A N/A	N		Jnknown Jnknown		Age of Home / Statistical Model Age of Home / Statistical Model	U II	UNL	L	L	N N	4/30/2024 4/30/2024	N N				
18616 AUGUSTA LN	N/A N/A	N		Jnknown Jnknown		Age of Home / Statistical Model Age of Home / Statistical Model	U	UNL	L	L	N	4/30/2024	N				
3613 ROBERT CT	N/A	N			Unknown	<null> / Statistical Model</null>	U	U	L	L	N	4/30/2024	N				
3411 CHAMBORD LN	N/A	N		Jnknown		Age of Home / Statistical Model	U	UNL	L	L	N	4/30/2024	N				
3600 BRIAR LN	N/A	N	N U	Jnknown	1979	Age of Home / Statistical Model	U	UNL	L	L	N	4/30/2024	N				
3613 WHEELWOOD CT	N/A	N	N U	Jnknown	1971	Age of Home / Statistical Model	U	UNL	L	L	N	4/30/2024	N				
3617 WHEELWOOD CT	N/A	N	N U	Jnknown	1971	Age of Home / Statistical Model	U	UNL	L	L	N	4/30/2024	N				
3809 RIVER RD	N/A	N		Jnknown		Age of Home / Statistical Model	U	UNL	L	L	N	4/30/2024	N				
17215 PEACH GROVE LN	N/A	N		Jnknown		Age of Home / Statistical Model	U	UNL	<u>L</u>	<u>L</u>	N	4/30/2024	N 				
18613 GOLFVIEW DR 17214 PEACH GROVE LN	N/A N/A	N		Jnknown Jnknown		Age of Home / Statistical Model Age of Home / Statistical Model	U	UNL		L	N	4/30/2024 4/30/2024	N N				
3603 ROBERT CT	N/A	N			Unknown	<null> / Statistical Model</null>	IJ	II	ı	<u>L</u>	N	4/30/2024	N N				
18600 EMILY CT	N/A	N				<null> / Statistical Model</null>	U	U	L	L	N	4/30/2024	N				
3212 WOODWORTH PL	N/A	N	N U	Jnknown	1960	Age of Home / Statistical Model	U	U	L	L	N	4/30/2024	N				
18301 PULASKI RD	N/A	N	N U	Jnknown	1997	Age of Home / Statistical Model	U	UNL	L	L	N	4/30/2024	N				
3537 GOLFVIEW DR	N/A	N	N U	Jnknown	1974	Age of Home / Statistical Model	υ	UNL	L	L	N	4/30/2024	N				
3401 GOLFVIEW DR	N/A	N	N U	Jnknown		Age of Home / Statistical Model	U	UNL	L	L	N	4/30/2024	N				
17513 CENTRAL PARK AVE	N/A	N		Jnknown		Age of Home / Statistical Model	U	UNL	L	L	N	4/30/2024	N				
17304 PEACH GROVE LN 18152 KEDZIE AVE	N/A N/A	N		Jnknown		Age of Home / Statistical Model Age of Home / Statistical Model	U 	UNL	L	<u>L</u>	N	4/30/2024 4/30/2024	N N				
3606 BRIAR LN	N/A	N		Jnknown Jnknown		Age of Home / Statistical Model	П	UNL	L I	L	N	4/30/2024	N N				
17202 COTTONWOOD CT	N/A	N		Jnknown		Age of Home / Statistical Model	U	UNL	L	L	N	4/30/2024	N .				
3122 SHAGBARK LN	N/A	N	N U	Jnknown	1998	Age of Home / Statistical Model	υ	UNL	L	L	N	4/30/2024	N				
3107 SMOKETREE CT	N/A	N	N U	Jnknown	1978	Age of Home / Statistical Model	U	UNL	L	L	N	4/30/2024	N				
18621 AUGUSTA LN	N/A	N	N U	Jnknown	1998	Age of Home / Statistical Model	U	UNL	L	L	N	4/30/2024	N				
17831 RIDGEWOOD DR	N/A	N		Jnknown		Age of Home / Statistical Model	U	UNL	L	L	N	4/30/2024	N				
18130 KEDZIE AVE	N/A	N		Jnknown		Age of Home / Statistical Model	U	UNL	L	L	N	4/30/2024	N				
17318 PEACH GROVE LN 3407 CHAMBORD LN	N/A N/A	N		Jnknown Jnknown		Age of Home / Statistical Model	U	UNL	L	L	N	4/30/2024 4/30/2024	N N				
3407 CHAMBORD LN 3404 CHAMBORD LN	N/A N/A	N		Jnknown		Age of Home / Statistical Model Age of Home / Statistical Model	U	UNL	L	L	N	4/30/2024	N				
3901 RIVER RD	N/A	N		Jnknown		Age of Home / Statistical Model	U	UNL	L	L	N	4/30/2024	N				
17300 KEDZIE AVE	N/A	N		Jnknown		Age of Home / Statistical Model	U	UNL	L	L	N	4/30/2024	N				
17614 ARLINGTON LN	N/A	N	N U	Jnknown	1998	Age of Home / Statistical Model	U	UNL	L	L	N	4/30/2024	N				
3420 CHAMBORD LN	N/A	N	N U	Jnknown	1974	Age of Home / Statistical Model	U	UNL	L	L	N	4/30/2024	N				
3300 W 175TH ST	N/A	N	N U	Jnknown	1972	Age of Home / Statistical Model	U	UNL	L	L	N	4/30/2024	N				
3401 W 183RD ST	N/A	N			Unknown	<null> / Statistical Model</null>	U	U	L	L	N	4/30/2024	N				
3819 STREAMWOOD DR	N/A	N		Jnknown		Age of Home / Statistical Model	U	UNL	L	L	N	4/30/2024	N				
3813 RIVER RD 3711 WELLINGTON DR	N/A N/A	N		Jnknown Jnknown		Age of Home / Statistical Model Age of Home / Statistical Model	II .	UNL	L	L	N N	4/30/2024 4/30/2024	N N				
17933 KEDZIE AVE	N/A	N		Jnknown		Age of Home / Statistical Model	U	UNL	L	L	N	4/30/2024	N				
17405 WELLINGTON DR	N/A	N		Jnknown		Age of Home / Statistical Model	U	UNL	L	L	N	4/30/2024	N				
3704 BRIAR LN	N/A	N		Jnknown		Age of Home / Statistical Model	U	UNL	L	L	N	4/30/2024	N				
3605 GLYNWOOD LN	N/A	N	N U	Jnknown	1971	Age of Home / Statistical Model	U	UNL	L	L	N	4/30/2024	N				
3713 GLYNWOOD LN	N/A	N	N U	Jnknown	1973	Age of Home / Statistical Model	U	UNL	L	L	N	4/30/2024	N				
17811 TANGLEWOOD CT	N/A	N		Jnknown		Age of Home / Statistical Model	U	UNL	L	L	N	4/30/2024	N				
3818 CARRINGTON DR	N/A	N		Jnknown		Age of Home / Statistical Model	U	UNL	L	L	N	4/30/2024	N				
3500 HAZEL LN	N/A	N	N U	Jnknown	1964	Age of Home / Statistical Model	U	UNL	L	L	N	4/30/2024	N				

March Marc																	
Column C		Lead and Copper	Servi	vice Line Newly	Year PWS-Owned	Year Customer			DIVIS O LO I	Customer Side	Classification for		Date Customer	Was a Lead Service Line	 	Has the customer	
	Service Address	Sample site	is this a high-risk		Service Line was	Side Service Line				Service Line	Entire Serivice		Notified of Lead	Previously Replaced at		refused access to the	
March Marc		number.	Submi	nitted Inventory	Installed	was Installed				Material	Line		Service Line	this Location?		property?	to property
March Marc	40400 FOUNTAINED FALLED	21/2			Haliman	4070	Anna f Harra (Statistical Maria)		usu				4/20/2024	N.			
Mathematical Math		·	N N					11	0.112	L	L	N		N			
March Marc		,	N N				,	U	UNL	L	L	N	•	N			
Application Color		N/A	N N	ι	Unknown	1971	Age of Home / Statistical Model	U	UNL	L	L	N	4/30/2024	N			
Company Comp	17320 PEACH GROVE LN	N/A	N N	ι	Unknown	1971	Age of Home / Statistical Model	U	UNL	L	L	N	4/30/2024	N			
March Marc		N/A	N N	ι	Unknown			U	U	L	L	N		N			
Manufact 10		.,,	N N				0	U	UNL	L	L	N		N			
Marie Mari		.,,	N N				,	U	UNL	L	L	N		N			
March Marc		.,,	N N					U	UNL	L	L	N	· ·	N			
March Marc		,	N N				,	U	UNL	L	L	N	, ,	N			
MARINE S. Marine Mar	3414 MONTMARTE AVE	N/A	N N	ι	Unknown	1976	Age of Home / Statistical Model	U	UNL	L	L	N	4/30/2024	N			
Manual Content	18107 ORLEANS DR	N/A	N N	ι	Unknown	1974	Age of Home / Statistical Model	U	UNL	L	L	N	4/30/2024	N			
Management Man		N/A	N N				,	U	UNL	L	L	N	•	N			
Company		.,,	N N				<u> </u>	U	UNL	L	L	N		N			
Second Content		,	N N				† -	U 	UNL			N	•	N			
March Marc		.,,	N N				,	11	LINI	L	L	N	· ·	N			
Proceedings Process		.,,	N N				. 0,	U	UNL	L	L	N	•	N			
March Marc		N/A	N N					U	UNL	L	L	N		N			
Marie Mari	17700 ARLINGTON LN	N/A	N N	l	Unknown	1996	Age of Home / Statistical Model	U	UNL	L	L	N	4/30/2024	N			
Mathematical Control of Control	18042 KEDZIE AVE	N/A	N N	ι	Unknown	1949	Age of Home / Statistical Model	U	U	L	L	N	4/30/2024	N			
Page		N/A	N N	ι	Unknown			U	UNL	L	L	N		N			
March Marc		,	N N				,	U	UNL	L	L	N	•	N			
1985 1985		.,,	N N				,	U	UNL	L	L	N	· ·	N			
March Marc		,	N N					11	UNI	I.	ı	N		N			
Second Column Second Colum		,	N N					U	UNL	L	L	N		N			
March Marc		N/A	N N	l	Unknown		,	U	UNL	L	L	N	•	N			
10.00 10.0	18325 PULASKI RD	N/A	N N	ι	Unknown	1996	Age of Home / Statistical Model	U	UNL	L	L	N	4/30/2024	N			
March Marc	17724 STONEBRIDGE DR	N/A	N N	ι	Unknown	1971	Age of Home / Statistical Model	U	UNL	L	L	N	4/30/2024	N			
10.00 10.0		.,,	N N				,	U	UNL	L	L	N	•	N			
10 10 10 10 10 10 10 10		.4	N N					U	UNL		L .	N		N 			
March Marc		,	N N					11	II	L.	L.	N		N			
Description		.,,	N N				,	U	UNL	L	L	N		N			
1972 1972		N/A	N N					U	U	L	L	N	•	N			
STATE Continue State S	17802 STONEBRIDGE DR	N/A	N N	ι	Unknown	1971	Age of Home / Statistical Model	U	UNL	L	L	N	4/30/2024	N			
1927 TOTAL PRINCE OF 1928 1928 1929	17724 RIDGEWOOD DR	N/A	N N	ι	Unknown	1979	Age of Home / Statistical Model	U	UNL	L	L	N	4/30/2024	N			
1920 1920		·	N N				<u> </u>	U	UNL	L	L	N		N			
Description		.4	N N				<u> </u>	U	UNL	L		N		N			
1953 MAZONIN 1, 1, 1, 1, 1, 1, 1, 1, 1, 1, 1, 1, 1,		.,,	N N				<u> </u>	U	UNL	L	L	N		N			
1921 STOURABBOOLD N		,	N N				,	U	UNL	L	L	N	• •	N			
STATE FOUNTAINEBLEAD DR N/A N N Unknown 1976 Age of Home / Statistical Model U UNIL L L N M 4/30/2024 N N N Unknown 1976 Age of Home / Statistical Model U UNIL L L N M 4/30/2024 N N N Unknown 1976 Age of Home / Statistical Model U UNIL L L N N 4/30/2024 N N N Unknown 1976 Age of Home / Statistical Model U UNIL L L N N 4/30/2024 N N N Unknown 1976 Age of Home / Statistical Model U UNIL L L N N 4/30/2024 N N N Unknown 1976 Age of Home / Statistical Model U UNIL L L N N 4/30/2024 N N Unknown 1976 Age of Home / Statistical Model U UNIL L L N N 4/30/2024 N N Unknown 1976 Age of Home / Statistical Model U UNIL L L N N 4/30/2024 N N Unknown 1976 Age of Home / Statistical Model U UNIL L L N N 4/30/2024 N N Unknown 1976 Age of Home / Statistical Model U UNIL L L N N 4/30/2024 N N Unknown 1976 Age of Home / Statistical Model U UNIL L L N N 4/30/2024 N N Unknown 1976 Age of Home / Statistical Model U UNIL L L N N 4/30/2024 N N Unknown 1976 Age of Home / Statistical Model U UNIL L L N N 4/30/2024 N N Unknown 1976 Age of Home / Statistical Model U UNIL L L N N 4/30/2024 N N Unknown 1976 Age of Home / Statistical Model U UNIL L L N N 4/30/2024 N N Unknown 1976 Age of Home / Statistical Model U UNIL L L N N 4/30/2024 N N Unknown 1976 Age of Home / Statistical Model U UNIL L L N N 4/30/2024 N N Unknown 1976 Age of Home / Statistical Model U UNIL L L N N 4/30/2024 N N Unknown 1976 Age of Home / Statistical Model U UNIL L L N N 4/30/2024 N N Unknown 1976 Age of Home / Statistical Model U UNIL L L N N 4/30/2024 N N Unknown 1976 Age o			N N				<u> </u>	U	UNL	L	L	N		N			
SAGE FOUNTAINERIEAU DR	3314 FOUNTAINEBLEAU DR	N/A	N N	ι	Unknown	1976	Age of Home / Statistical Model	U	UNL	L	L	N	4/30/2024	N			
1851 MEADOW LN N/A N N N Unknown 1975 Age of Home / Statistical Model U UNL L N N 4/30/2024 N N N 1920 Age of Home / Statistical Model U UNL L N N 4/30/2024 N N N N N Unknown 1976 Age of Home / Statistical Model U UNL L N N 4/30/2024 N N N N N N Unknown 1975 Age of Home / Statistical Model U UNL L N N 4/30/2024 N N N N N Unknown 1975 Age of Home / Statistical Model U UNL L N N 4/30/2024 N N N N N Unknown 1975 Age of Home / Statistical Model U UNL L N N 4/30/2024 N N N N N Unknown 1975 Age of Home / Statistical Model U UNL L N N 4/30/2024 N N N N N Unknown 1976 Age of Home / Statistical Model U UNL L N N 4/30/2024 N N N N N Unknown 1976 Age of Home / Statistical Model U UNL L N N 4/30/2024 N N N N N Unknown 1976 Age of Home / Statistical Model U UNL L N N 4/30/2024 N N N N N Unknown Unknown Unknown Unknown Unknown 1977 Age of Home / Statistical Model U U UNL L N N 4/30/2024 N N N N N Unknown 1977 Age of Home / Statistical Model U U UNL L N N 4/30/2024 N N N N N Unknown 1977 Age of Home / Statistical Model U U UNL L N N 4/30/2024 N N N N N Unknown 1977 Age of Home / Statistical Model U U UNL L N N 4/30/2024 N N N N N Unknown 1977 Age of Home / Statistical Model U U UNL L N N 4/30/2024 N N N N N Unknown 1977 Age of Home / Statistical Model U U UNL L N N 4/30/2024 N N N N N Unknown 1976 Age of Home / Statistical Model U U UNL L N N 4/30/2024 N N N N N Unknown 1976 Age of Home / Statistical Model U U UNL L N N 4/30/2024 N N N N N Unknown 1974 Age of Home / Statistical Model U U UNL L N N 4/30/2024 N N N N N Unknown 1974 Age of Home / Statistical Model U U UNL L N N 4/30/2024 N N N N N Unknown 1974 Age of Home / Statistical Model U U UNL L N N 4/30/2024 N N N N N Unknown 1974 Age of Home / Statistical Model U U UNL L N N 4/30/2024 N N N N N N Unknown 1974 Age of Home / Statistical Model U U UNL L N N 4/30/2024 N N N N N N Unknown 1974 Age of Home / Statistical Model U U UNL L N N 4/30/2024 N N N N N N N Unknown 1974 Age of Home / Statistical Model U UNL L N N 4/30/2024 N N N N N N N N N N N N N N N N N N N			N N				<u> </u>	U	UNL	L	L	N		N			
18204 FOUNTAINEBLEAU DR N/A N N Unknown 1978 Age of Home / Statistical Model U UNL L L N 4/30/2024 N		·	N N					U	UNL	L	L	N		N			
1867 GOLFVIEW DR		,	N N				<u> </u>	U	UNL	L	L	N		N			
18573 MEADOW LN N/A N N N Unknown 1975 Age of Home / Statistical Model U UNL L L N N 4/30/2024 N N S STATE OF HOME / STATISTICAL MODEL OF HOME		,	N N				<u> </u>	11	LINI	I	I	N	•	N N			
357 BORDEAUX CT N/A N N N Unknown 1978 Age of Home / Statistical Model U UNL L L N N A/30/2024 N N 1752 KEDIE AVE N/A N N N Unknown 1976 Age of Home / Statistical Model U UNL L N N A/30/2024 N N 1860 BMILY CT N/A N N N Unknown Unknown 1977 Age of Home / Statistical Model U UNL L N N A/30/2024 N N N N N N N N N N N N N N N N N N N		,	N N				,	U	0.112	L	L	N		N			
17520 KEDZIE AVE N/A N N N Unknown 1976 Age of Home / Statistical Model U UNL L L L N N 4/30/2024 N		,	N N					U	UNL	L	L	N		N			
18567 MEADOW LN N/A N N Unknown 1977 Age of Home / Statistical Model U UNL L L L N N 4/30/2024 N S STATISTIC CREEK DR N/A N N Unknown 1960 Age of Home / Statistical Model U UNL L L N N 4/30/2024 N S STATISTIC CREEK DR N/A N N Unknown 1975 Age of Home / Statistical Model U UNL L L N N 4/30/2024 N S STATISTIC CREEK DR N/A N N Unknown Unknown N/A N N Unknown 1975 Age of Home / Statistical Model U UNL L L N N 4/30/2024 N S STATISTIC CREEK DR N/A N N N Unknown N/A N N N Unknown N/A N N Unknown N/A N N N N Unknown N/A N N N N N N N N N N N N N N N N N N		N/A	N N					U	UNL	L	L	N		N	 		
2711 TURTLE CREEK DR	18608 EMILY CT	N/A	N N	ı	Unknown	Unknown	<null> / Statistical Model</null>	U	U	L	L	N	4/30/2024	N			
18510 MEADOW LN N/A N N N Unknown 1975 Age of Home / Statistical Model U UNL L L L N N 4/30/2024 N		N/A	N N					U	UNL	L	L	N		N			
18630 EMILY CT N/A N N N Unknown Unknown Vnull> / Statistical Model U U U U U L L L N N 4/30/2024 N		.4	N N					U	U	L	L	N	• •	N	 		
3404 CANNES CT N/A N N Unknown 1974 Age of Home / Statistical Model U UNL L L L N 4/30/2024 N		,	N N					U	UNL	L	L .	N		N			
18610 EMILY CT N/A N N Unknown Unknown Vull> / Statistical Model U U L L N 4/30/2024 N N Image: Control of the control		.,,	N N				<u> </u>	U	U	L	L	N		N			
18113 CHARLEMAGNE AVE N/A N N Unknown 1974 Age of Home / Statistical Model U UNL L L N 4/30/2024 N		,	N N				<u> </u>	U	U	L	L	N		N			
			N N				·	U	UNL	L	L	N		N			
		-	N N					U	UNL	L	L	N		N			

Part												Was Calvanized					
Marked M	Service Address		_	Identified Since Last													or IDPH notification, if
March Marc			Facility or Area?				Identification	Pigtail	Line Material						Replaced	Replacement	
March Marc	18612 FMILY CT	N/A	N	N L	Jnknown	Unknown	<null> / Statistical Model</null>	U	u	L	L	N	4/30/2024	N			
Martin M		,	N				,	U	U	L	L	N		N .			
Martin M		1	N				,	U	UNL	L	L	N		N			
March Marc		N/A	N	N L	Jnknown			U	U	L	L	N		N			
March Marc	3463 GOLFVIEW DR	N/A	N	N L	Jnknown	1976	Age of Home / Statistical Model	U	UNL	L	L	N	4/30/2024	N			
Marke 1	3602 ROBERT CT	N/A	N	N L	Jnknown	Unknown	<null> / Statistical Model</null>	U	U	L	L	N	4/30/2024	N			
March Marc	3641 W 183RD ST	N/A	N	N L	Jnknown	Unknown	<null> / Statistical Model</null>	U	U	L	L	N	4/30/2024	N			
Manual Content	3480 W 183RD ST	N/A	N	N L	Jnknown	1989	Age of Home / Statistical Model	U	UNL	L	L	N	4/30/2024	N			
March Marc	18608 GOLFVIEW DR	N/A	N	N L	Jnknown	1977	Age of Home / Statistical Model	U	UNL	L	L	N	4/30/2024	N			
March Marc	18106 CHARLEMAGNE AVE	N/A	N	N L	Jnknown	1974	Age of Home / Statistical Model	U	UNL	L	L	N	4/30/2024	N			
March Marc	18670 GOLFVIEW DR	N/A	N	N L	Jnknown	1977	Age of Home / Statistical Model	U	UNL	L	L	N	4/30/2024	N			
Margin September Septemb	3533 MARSEILLE LN	N/A	N	N L	Jnknown	1979	Age of Home / Statistical Model	U	UNL	L	L	N	4/30/2024	N			
Second column Second Sec	3449 GOLFVIEW DR	N/A	N	N L	Jnknown	1976	Age of Home / Statistical Model	U	UNL	L	L	N	4/30/2024	N			
March Marc	18559 MEADOW LN	N/A	N	N L	Jnknown	1975	Age of Home / Statistical Model	U	UNL	L	L	N	4/30/2024	N			
Second S	18421 STONECREEK DR	N/A	N	N L	Jnknown	2005	Age of Home / Statistical Model	U	UNL	L	L	N	4/30/2024	N			
Second		1	N	N L	Jnknown			U	UNL	L	L	N		N			
Mathematical Math		•	N	N L	Jnknown			U	UNL	L	L	N		N			
Marche M			N	N L	Jnknown		,	U	UNL	L	L	N		N			
Minister		•	N				,	U		L	L	N		N			
Mathematical Math			N				-	U	UNL	L	L	N		N			
Manual Properties Manu		'	N					U		L	L	N		N			
Marie Mari		,	N				,	U	UNL	L	L	N		N			
Manual Control Manu		•	N	N L	Jnknown			U	UNL	L	L	N		N			
Mathematical Math		† '	N					U	UNL	L	L	N		N			
Mathematical Math		,	N					U		L	L	N		N			
Part		,	N				,	U	UNL	L	L	N		N			
Manual Control Mode 1		•	N					U	ONE	L	L	N		N			
Mintennance			N				,	U	0112	L	L	N		N			
Machine Mach			N				_	U		<u>L</u>		N		N			
Manual Properties Mathematical Notation Mathemat		1	N 						ONE		L	N		N 			
Mathematical Math		'	N					U		L	L	N		N N			
Mathematical Math		,	N				,					N		N N			
Marie Mari			N					0		L	L	N		N N			
Minima		† '	N N				,		0112	L	L	N		N N			
Section Sect		•	N					11	0112	L	L	N N		N N			
March Marc			N N				,	11		ı		N		N N			
Machine Mach		· ·	N	1 1			-	11	LINI	1	<u>-</u>	N		N N			
1444 1454		† '	N				,	11	LINI	1		N		N			
1855 MEMORY 1876		,	N					U	LINI	1	1	N		N .			
1933 ΤΟΚΡΟΘΕΡΙΟΝ 1940 1940 1940 1940 1940 1940 1940 1940			N					U		L	L	N		N			
1945 SEGUINNE NAME NAME NAME NAME NAME NAME NAME N		,	N	1 1				U	-	L	L	N		N			
1954 MARON N 1964 N 1975 N 1976 N 197			N					U		L	L	N		N			
Machine Mach		•	N					U		L	L	N		N			
Secontable Sec		· ·	N					U		L	L	N		N			
Seed Column Seed Column Seed Column Seed Column Seed Column Seed Column Seed Seed Column Seed Colum			N					U		L	L	N		N			
Machine Mach		· ·	N				,	U	UNL	L	L	N		N			
1975 1975		,	N					U	UNL	L	L	N		N			
1857 MEADOW IN NA		,	N					U	UNL	L	L	N		N			
855 MEADOW IN 97.4 98.0 99.0 98.0 99.0 98.0 99.0 98.0 99.0		N/A	N					U	UNL	L	L	N		N			
1862 GOLFVIEW DR NA			N					U	UNL	L	L	N		N			
1862 GUFVIEW DR N/A N N N N N N N N N N N N N N N N N N		•	N				,	U	UNL	L	L	N		N			
1858 MEADOW LN N/A		,	N					U	UNL	L	L	N		N			
343 GOLFVIEW DR N/A N/A N N Unknown 197 Age of Home / Statistical Model UNL L L N 3/3 /2024 N C A C A A A N <t< td=""><td></td><td>N/A</td><td>N</td><td>N L</td><td>Jnknown</td><td></td><td></td><td>U</td><td>UNL</td><td>L</td><td>L</td><td>N</td><td>4/30/2024</td><td>N</td><td></td><td></td><td></td></t<>		N/A	N	N L	Jnknown			U	UNL	L	L	N	4/30/2024	N			
18620 GOLFVIEW DR N/A N N N N N N N N N N N N N N N N N N	18577 MEADOW LN	N/A	N	N L	Jnknown	1975	Age of Home / Statistical Model	U	UNL	L	L	N	4/30/2024	N			
3464 OLIVIEW DR N/A N/A N N N 1974 Age of Home / Statistical Model U UNL L L N 4/30/2024 N C M C M S M N N M N M </td <td>3436 GOLFVIEW DR</td> <td>N/A</td> <td>N</td> <td>N L</td> <td>Jnknown</td> <td>1977</td> <td>Age of Home / Statistical Model</td> <td>U</td> <td>UNL</td> <td>L</td> <td>L</td> <td>N</td> <td>4/30/2024</td> <td>N</td> <td></td> <td></td> <td></td>	3436 GOLFVIEW DR	N/A	N	N L	Jnknown	1977	Age of Home / Statistical Model	U	UNL	L	L	N	4/30/2024	N			
3464 OLIVIEW DR N/A N/A N N N 1974 Age of Home / Statistical Model U UNL L L N 4/30/2024 N C M C M S M N N M N M </td <td></td> <td>N/A</td> <td>N</td> <td>N L</td> <td>Jnknown</td> <td></td> <td></td> <td>U</td> <td>UNL</td> <td>L</td> <td>L</td> <td>N</td> <td>4/30/2024</td> <td>N</td> <td></td> <td></td> <td></td>		N/A	N	N L	Jnknown			U	UNL	L	L	N	4/30/2024	N			
3469 GOLFVIEW DR N/A N N N Unknown 1972 Age of Home / Statistical Model U UNL L L L N N 4/30/2024 N S S S S S S S S S S S S S S S S S S	3464 GOLFVIEW DR	N/A	N	N L	Jnknown	1974	Age of Home / Statistical Model	U	UNL	L	L	N	4/30/2024	N			
18600 GOLFVIEW DR N/A N N Unknown 1971 Age of Home / Statistical Model U UNL L L N 4/30/2024 N C I A D I N <	3508 GOLFVIEW DR	N/A	N	N L	Jnknown	1974	Age of Home / Statistical Model	U	UNL	L	L	N	4/30/2024	N			
18410 STONECREEK DR N/A N N N Unknown 1999 Age of Home / Statistical Model U UNL L L N N 4/30/2024 N D D D D D D D D D D D D D D D D D D	3469 GOLFVIEW DR	N/A	N	N L	Jnknown	1972	Age of Home / Statistical Model	U	UNL	L	L	N	4/30/2024	N			
	18600 GOLFVIEW DR	N/A	N	N L	Jnknown	1977	Age of Home / Statistical Model	U	UNL	L	L	N	4/30/2024	N			
18405 STONECREEK DR N/A N N Unknown 1999 Age of Home / Statistical Model U UNL L L N 4/30/2024 N	18410 STONECREEK DR	N/A	N	N L	Jnknown	1999	Age of Home / Statistical Model	U	UNL	L	L	N	4/30/2024	N			
	18405 STONECREEK DR	N/A	N	N L	Jnknown	1999	Age of Home / Statistical Model	U	UNL	L	L	N	4/30/2024	N			

	Lead and Copper	Is this a high-risk		Year PWS-Owned		Source of Information Used for Service Line	Gooseneck/	PWS-Owned Service	Customer Side	Classification for	Was Galvanized Service Line Material		Was a Lead Service Line	Date Lead Service Line	Material of Service Line	Has the customer	Date of customer waiver or IDPH notification, if
Service Address	Sample site number.	Facility or Area?	Identified Since Last Submitted Inventory	Service Line was Installed	Side Service Line was Installed	Identification	Pigtail	Line Material	Service Line Material	Entire Serivice Line	ever downstream of	Notified of Lead Service Line	Previously Replaced at this Location?	Replaced	Replacement	refused access to the property?	customer refused access to property
											Lead?						to property
3523 MARSEILLE LN	N/A	N	N	Unknown	1976	Age of Home / Statistical Model	U	UNL	L	L	N	4/30/2024	N				
3307 BIRCHWOOD DR	N/A	N	N	Unknown		Age of Home / Statistical Model	U	UNL	L	L	N	4/30/2024	N				
18406 STONECREEK DR	N/A	N 	N	Unknown		Age of Home / Statistical Model	U 	UNL	L	<u>L</u>	N 	4/30/2024	N 				
3529 GOLFVIEW DR 18402 STONECREEK DR	N/A N/A	N N	N	Unknown		Age of Home / Statistical Model Age of Home / Statistical Model	U	UNL	L	L	N	4/30/2024 4/30/2024	N				
3439 GOLFVIEW DR	N/A	N	N	Unknown		Age of Home / Statistical Model	U	UNL	L	L	N	4/30/2024	N				
18614 AUGUSTA LN	N/A	N	N	Unknown	2003	Age of Home / Statistical Model	U	UNL	L	L	N	4/30/2024	N				
18551 MEADOW LN	N/A	N	N	Unknown	1975	Age of Home / Statistical Model	U	UNL	L	L	N	4/30/2024	N				
3900 STREAMWOOD DR	N/A	N	N	Unknown	1996	Age of Home / Statistical Model	U	UNL	L	L	N	4/30/2024	N				
3419 GOLFVIEW DR	N/A	N	N	Unknown		Age of Home / Statistical Model	U	UNL	L	L	N	4/30/2024	N				
3440 GOLFVIEW DR	N/A N/A	N	N	Unknown Unknown		Age of Home / Statistical Model	U	UNL	L	L	N N	4/30/2024	N				
3701 BRIAR LN 18615 AUGUSTA LN	N/A	N	N	Unknown		Age of Home / Statistical Model Age of Home / Statistical Model	U	UNL	ı	l .	N	4/30/2024 4/30/2024	N				
3504 LAKEVIEW DR	N/A	N	N	Unknown	Unknown	<null> / Statistical Model</null>	U	U	L	L	N	4/30/2024	N				
18617 AUGUSTA LN	N/A	N	N	Unknown	2001	Age of Home / Statistical Model	U	UNL	L	L	N	4/30/2024	N				
18650 GOLFVIEW DR	N/A	N	N	Unknown	1977	Age of Home / Statistical Model	U	UNL	L	L	N	4/30/2024	N				
18613 AUGUSTA LN	N/A	N	N	Unknown		Age of Home / Statistical Model	U	UNL	L	L	N	4/30/2024	N				
3502 GOLFVIEW DR	N/A	N	N	Unknown		Age of Home / Statistical Model	U	UNL	L	L	N L	4/30/2024	N				
18619 AUGUSTA LN	N/A	N	N	Unknown		Age of Home / Statistical Model	U	UNL	L	L	N	4/30/2024	N				
3505 LAKEVIEW DR 18609 EMILY CT	N/A N/A	N	N	Unknown Unknown	Unknown Unknown	<null> / Statistical Model <null> / Statistical Model</null></null>	II	II	ı	l .	N	4/30/2024 4/30/2024	N				
3706 BRIAR LN	N/A	N	N	Unknown		Age of Home / Statistical Model	IJ	UNL	L	L.	N	4/30/2024	N				
3713 BRIAR LN	N/A	N	N	Unknown		Age of Home / Statistical Model	U	UNL	L	- L	N	4/30/2024	N				
3903 EDGEWATER DR	N/A	N	N	Unknown	1996	Age of Home / Statistical Model	U	UNL	L	L	N	4/30/2024	N				
3814 STREAMWOOD DR	N/A	N	N	Unknown	1995	Age of Home / Statistical Model	U	UNL	L	L	N	4/30/2024	N				
3901 STREAMWOOD DR	N/A	N	N	Unknown		Age of Home / Statistical Model	U	UNL	L	L	N	4/30/2024	N				
18601 GOLFVIEW DR	N/A	N	N	Unknown		Age of Home / Statistical Model	υ	UNL	L	L	N	4/30/2024	N				
18604 GOLFVIEW DR	N/A	N N	N 	Unknown		Age of Home / Statistical Model Age of Home / Statistical Model	U 	UNL	L	<u>. </u>	N 	4/30/2024 4/30/2024	N				
18500 MEADOW LN 18612 GOLFVIEW DR	N/A N/A	N	N	Unknown		Age of Home / Statistical Model	U	UNL	ı	L .	N	4/30/2024	N				
3528 GOLFVIEW DR	N/A	N	N	Unknown		Age of Home / Statistical Model	U	UNL	L	<u> </u>	N	4/30/2024	N				
18656 GOLFVIEW DR	N/A	N	N	Unknown		Age of Home / Statistical Model	U	UNL	L	L	N	4/30/2024	N				
3530 GOLFVIEW DR	N/A	N	N	Unknown	1974	Age of Home / Statistical Model	U	UNL	L	L	N	4/30/2024	N				
3447 GOLFVIEW DR	N/A	N	N	Unknown	1976	Age of Home / Statistical Model	U	UNL	L	L	N	4/30/2024	N				
18673 GOLFVIEW DR	N/A	N	N	Unknown		Age of Home / Statistical Model	υ	UNL	L	L	N	4/30/2024	N				
18642 GOLFVIEW DR	N/A	N	N 	Unknown		Age of Home / Statistical Model	U 	UNL	L	<u>. </u>	N	4/30/2024	N				
18549 MEADOW LN 3520 GOLFVIEW DR	N/A N/A	N N	N N	Unknown Unknown		Age of Home / Statistical Model Age of Home / Statistical Model	П	UNL	L L	L	N	4/30/2024 4/30/2024	N				
18609 GOLFVIEW DR	N/A	N	N	Unknown		Age of Home / Statistical Model	U	UNL	L	L	N	4/30/2024	N				
18569 MEADOW LN	N/A	N	N	Unknown		Age of Home / Statistical Model	U	UNL	L	L	N	4/30/2024	N				
18643 GOLFVIEW DR	N/A	N	N	Unknown	1977	Age of Home / Statistical Model	U	UNL	L	L	N	4/30/2024	N				
18615 GOLFVIEW DR	N/A	N	N	Unknown	1977	Age of Home / Statistical Model	U	UNL	L	L	N	4/30/2024	N				
3460 GOLFVIEW DR	N/A	N	N	Unknown		Age of Home / Statistical Model	U	UNL	L	L	N	4/30/2024	N				
3461 GOLFVIEW DR	N/A	N	N	Unknown		Age of Home / Statistical Model	U	UNL	L	L	N	4/30/2024	N				
18558 MEADOW LN 18644 GOLFVIEW DR	N/A N/A	N	N	Unknown Unknown		Age of Home / Statistical Model Age of Home / Statistical Model	U II	UNL	L	l	N	4/30/2024 4/30/2024	N N				
18561 MEADOW LN	N/A	N	N	Unknown		Age of Home / Statistical Model	U	UNL	L	L	N	4/30/2024	N				
18571 MEADOW LN	N/A	N	N	Unknown		Age of Home / Statistical Model	U	UNL	L	L	N	4/30/2024	N				
18652 GOLFVIEW DR	N/A	N	N	Unknown	1977	Age of Home / Statistical Model	U	UNL	L	L	N	4/30/2024	N				
3454 GOLFVIEW DR	N/A	N	N	Unknown		Age of Home / Statistical Model	U	UNL	L	L	N	4/30/2024	N				
3456 GOLFVIEW DR	N/A	N	N	Unknown		Age of Home / Statistical Model	U	UNL	L	L	N	4/30/2024	N				
3451 GOLFVIEW DR	N/A	N	N	Unknown		Age of Home / Statistical Model	U	UNL	L	L	N	4/30/2024	N				
18645 GOLFVIEW DR 18649 GOLFVIEW DR	N/A N/A	N	N	Unknown Unknown		Age of Home / Statistical Model Age of Home / Statistical Model	II.	UNL	L	<u> </u>	N	4/30/2024 4/30/2024	N N				
3534 GOLFVIEW DR	N/A	N	N	Unknown		Age of Home / Statistical Model	U	UNL	L	 L	N	4/30/2024	N				
3539 GOLFVIEW DR	N/A	N	N	Unknown		Age of Home / Statistical Model	U	UNL	L	L	N	4/30/2024	N				
3465 GOLFVIEW DR	N/A	N	N	Unknown		Age of Home / Statistical Model	U	UNL	L	L	N	4/30/2024	N				
3510 GOLFVIEW DR	N/A	N	N	Unknown	1974	Age of Home / Statistical Model	U	UNL	L	L	N	4/30/2024	N				
3479 GOLFVIEW DR	N/A	N	N	Unknown		Age of Home / Statistical Model	U	UNL	L	L	N	4/30/2024	N				
3445 GOLFVIEW DR	N/A	N	N	Unknown		Age of Home / Statistical Model	U	UNL	L	L	N	4/30/2024	N				
3443 GOLFVIEW DR	N/A	N	N	Unknown		Age of Home / Statistical Model	U	UNL	L	L	N	4/30/2024	N				
3467 GOLFVIEW DR 3535 GOLFVIEW DR	N/A N/A	N	N	Unknown Unknown		Age of Home / Statistical Model Age of Home / Statistical Model	II	UNL	ı	L .	N	4/30/2024 4/30/2024	N				
3333 GOFLAIEAN DK	IN/M	14	l ₁₄	OHKHOWII	19/2	nge of notifie / Statistical Model	lo I	OIAL	L	L	lia.	4/ 20/ 2024	ļiv.			<u> </u>	

Column C																		
March Marc			Is this a high-risk				Source of Information Used for Service Line	Gooseneck/	PWS-Owned Service						Date Lead Service Line	Material of Service Line	Has the customer	Date of customer waiver
Company Comp	Service Address		Facility or Area?	Identified Since Last Submitted Inventory				· ·				ever downstream of						customer refused access
March Marc		number.			mstanca	was mstanca				Widterial	Line	Lead?	Service Line				property.	to property
Section Column	3475 GOLFVIEW DR	N/A	N	N	Unknown	1974	Age of Home / Statistical Model	U	UNL	L	L	N	4/30/2024	N				
Company	3468 GOLFVIEW DR	N/A	N	N	Unknown	1972	Age of Home / Statistical Model	U	UNL	L	L	N	4/30/2024	N				
Manual Control Manu		N/A	N	N	Unknown			U		L	L	N	, ,	N				
Manual M			N	N			-	U 		L	L	N 		N				
March Marc		.,,	N N	N				U		L	L	N		N				
Manuscript Man			N	N				U		L	L	N		N				
MASS 0.000-06-1		,	N	N				U	-	L	L	N		N				
Management 1	18634 GOLFVIEW DR	N/A	N	N	Unknown	1979	Age of Home / Statistical Model	U	UNL	L	L	N	4/30/2024	N				
March Marc	18639 GOLFVIEW DR	N/A	N	N	Unknown	1977	Age of Home / Statistical Model	U	UNL	L	L	N	4/30/2024	N				
West		•	N	N				U		L	L	N	•	N				
March Marc		<u> </u>	N 	N 				U 		L .	L .	N 		N 				
Manual Confession Manu		,	N N	N N				U		L	L .	N		N N				
March Marc		,	N	N				U		L	L	N		N				
Second Content	18590 MEADOW LN	N/A	N	N				U	UNL	L	L	N		N				
Second S	18580 MEADOW LN	N/A	N	N	Unknown	1975	Age of Home / Statistical Model	U	UNL	L	L	N	4/30/2024	N				
March Marc	18413 STONECREEK DR	N/A	N	N	Unknown	2001	Age of Home / Statistical Model	U	UNL	L	L	N		N				
March Marc		•	N	N				U		L	L	N		N				
Property		· ·	N	N			0	U		L	L	N		N				
Marging 1		,	N	N N				U		L.	L	N		N N				
Mathematical Math		· ·	N	N				U	U	L	L	N		N				
Second Content	3601 ROBERT CT	N/A	N	N	Unknown	Unknown		U	U	L	L	N	4/30/2024	N				
Secondary Column	18603 EMILY CT	N/A	N	N	Unknown	Unknown	<null> / Statistical Model</null>	U	U	L	L	N	4/30/2024	N				
Secondary Seco	3609 ROBERT CT	•	N	N	Unknown	Unknown	<null> / Statistical Model</null>	U	U	L	L	N		N				
Second Content			N	N			·	U	U	L	L	N		N				
Mathematical Math			N	N			,	U	U	L	L	N	, , ,	N N				
14 15 15 15 15 15 15 15			N	N N			,	U	U	L	L	N		N N				
			N	N				U	U	L	L	N		N				
Mark Nort Card Mark	18605 EMILY CT	N/A	N	N	Unknown	Unknown	<null> / Statistical Model</null>	U	U	L	L	N	4/30/2024	N				
Mathematical Math	18607 EMILY CT	N/A	N	N	Unknown	Unknown	<null> / Statistical Model</null>	U	U	L	L	N	4/30/2024	N				
		N/A	N	N		Unknown	,	U	U	L	L	N		N				
Description Mode		,	N	N			·	U	U	<u>L</u>	L	N		N				
100 100			N N	N N			,	U	U	L	L	N		N N				
Sept		· ·	N	N			,	U	UNL	L	L	N		N				
1220 EXCENDE AVE NA		N/A	N	N	Unknown			U	UNL	L	L	N		N				
1926 KENZEL ANÉ NA N N N N N N N N N N N N N N N N	3316 W 183RD ST	N/A	N	N	Unknown	1984	Age of Home / Statistical Model	U	UNL	L	L	N	4/30/2024	N				
1518 M 15800 ST	18220 KEDZIE AVE	N/A	N	N	Unknown	1973	Age of Home / Statistical Model	U	UNL	L	L	N	4/30/2024	N				
1.02 1.02			N	N	Unknown		·	U		L	L	N		N				
1922 KEDZIE AVE			N	N				U	-	<u>L</u>	L	N		N				
334 W 1838D ST		•	N N	N N			·	U II		L I	L I	N		N N				
350 W 183RD ST		-	N	N			-	U		L	L	N		N				
3935 CARRINGTON CT N/A N N Unknown 1996 Age of Home / Statistical Model U UNL L L N 4/30/2024 N N S S S S S S S S		- '	N	N			,	U		L	L	N		N				
336 W 183RD ST N/A N N N Unknown 1984 Age of Home / Statistical Model U UNL L L N N 4/30/2024 N S S S S S S S S S S S S S S S S S S	18246 KEDZIE AVE	N/A	N	N	Unknown	1973	Age of Home / Statistical Model	U	UNL	L	L	N	4/30/2024	N				
336 W 183RD ST N/A N N N Unknown 1984 Age of Home / Statistical Model U UNL L L N N 4/30/2024 N N 133LW 183RD ST N/A N N N Unknown 1984 Age of Home / Statistical Model U UNL L L N N 4/30/2024 N N 133LW 183RD ST N/A N N N N Unknown 1994 Age of Home / Statistical Model U UNL L L N N 4/30/2024 N N 1 N 1 N N N N N N N N N N N N N N	3903 CARRINGTON CT	N/A	N	N	Unknown			U	UNL	L	L	N		N				
3310 W 183RD ST N/A N N N Unknown 1984 Age of Home / Statistical Model U UNL L L L N N 4/30/2024 N N 1 1938 Age of Home / Statistical Model U UNL L L N N 4/30/2024 N N 1 1938 Age of Home / Statistical Model U UNL L L N N 4/30/2024 N N 1 1938 Age of Home / Statistical Model U UNL L L N N 4/30/2024 N N 1 N N N N N N N N N N N N N N N N			N	N			·	U		L	L	N		N				
312 W 183RD ST N/A N N N Unknown 1984 Age of Home / Statistical Model U UNL L L L N 4/30/2024 N		-	N	N				U		L	L	N		N				
3421 GOLFVIEW DR N/A N N Unknown 1976 Age of Home / Statistical Model U UNL L L N 4/30/2024 N			N	N				U		L	L	N		N N				
3406 W 183RD ST N/A N N Unknown 1989 Age of Home / Statistical Model U UNL L L N 4/30/2024 N N N N N N N 1977 Age of Home / Statistical Model U UNL L L N 4/30/2024 N <td< td=""><td></td><td>•</td><td>N</td><td>N</td><td></td><td></td><td></td><td>U</td><td></td><td>L</td><td>L</td><td>N</td><td>•</td><td>N</td><td></td><td></td><td></td><td></td></td<>		•	N	N				U		L	L	N	•	N				
18230 KEDZIE AVE N/A N N Unknown 1973 Age of Home / Statistical Model U UNL L L N 4/30/2024 N <t< td=""><td></td><td></td><td>N</td><td>N</td><td></td><td></td><td>-</td><td>U</td><td></td><td>L</td><td>L</td><td>N</td><td></td><td>N</td><td></td><td></td><td></td><td></td></t<>			N	N			-	U		L	L	N		N				
18234 KEDZIE AVE N/A N N N Unknown 1973 Age of Home / Statistical Model U UNL L L L N 4/30/2024 N	3411 GOLFVIEW DR	N/A	N	N	Unknown			U	UNL	L	L	N		N				
18591 MEADOW LN N/A N N Unknown Unknown Volume Volume L L N 4/30/2024 N N N N N N Inknown Unknown Vull> / Statistical Model U U U L L N 4/30/2024 N		N/A	N	N				U	UNL	L	L	N		N				
3530 VILLAGE DR N/A N N Unknown Unknown Vuknown Vuknow		•	N	N				U	UNL	L	L	N		N				
18238 KEDZIE AVE N/A N N Unknown 1973 Age of Home / Statistical Model U UNL L L N 4/30/2024 N			N	N				U	U	L	L	N		N				
			N	N			,	U	UNL	L	L	N		N				
		•	N	N	Unknown			U		L	L	N	•	N				
3322 W 183RD ST N/A N N Unknown 1984 Age of Home / Statistical Model U UNL L L N N 4/30/2024 N			N	N				U		L	L	N		N				

Service Address	Lead and Copper Sample site number.	Is this a high-risk Facility or Area?	Service Line Newly Y Identified Since Last Submitted Inventory			Source of Information Used for Service Line Identification	Gooseneck/ Pigtail	PWS-Owned Service Line Material	Customer Side Service Line Material	Classification for Entire Serivice Line	Was Galvanized Service Line Material ever downstream of Lead?		Was a Lead Service Line Previously Replaced at this Location?	Date Lead Service Line Replaced	Material of Service Line Replacement	Has the customer refused access to the property?	Date of customer waiver or IDPH notification, if customer refused access to property
3370 W 183RD ST	N/A	N	N U	Jnknown	1984	Age of Home / Statistical Model	U	UNL	L	L	N	4/30/2024	N				
18242 KEDZIE AVE	N/A	N	N U	Jnknown	1973	Age of Home / Statistical Model	U	UNL	L	L	N	4/30/2024	N				
2015 W 171ST ST	N/A	N	N U	Jnknown	1961	Age of Home / Statistical Model	U	UNL	L	L	N	4/30/2024	N				
2031 W 171ST ST	N/A	N	N U	Jnknown	1961	Age of Home / Statistical Model	U	UNL	L	L	N	4/30/2024	N				
2035 W 171ST ST	N/A	N	N U	Jnknown	1961	Age of Home / Statistical Model	U	UNL	L	L	N	4/30/2024	N				
18401 STONECREEK DR	N/A	N	N U	Jnknown	1998	Age of Home / Statistical Model	U	UNL	L	L	N	4/30/2024	N				
18613 EMILY CT	N/A	N	N U	Jnknown	Unknown	<null> / Statistical Model</null>	U	U	L	L	N	4/30/2024	N				
3816 STREAMWOOD DR	N/A	N	N U	Jnknown	1999	Age of Home / Statistical Model	U	UNL	L	L	N	4/30/2024	N				
3903 STREAMWOOD DR	N/A	N		Jnknown		Age of Home / Statistical Model	U	UNL	L	L	N	4/30/2024	N				
3903 RIVER RD	N/A	N	_	Jnknown		Age of Home / Statistical Model	U	UNL	L	L	N	4/30/2024	N				
3700 VILLAGE DR	N/A	N		Jnknown		Age of Home / Statistical Model	U	UNL	L	L	N	4/30/2024	N				
3901 CARRINGTON CT	N/A	N		Jnknown		Age of Home / Statistical Model	U	UNL	<u>L</u>	L	N	4/30/2024	N				
18529 MEADOW LN	N/A	N 	-	Jnknown		Age of Home / Statistical Model	U 	UNL	L	L	N	4/30/2024	N 				
18411 CARRINGTON CT	N/A	N 		Jnknown		Age of Home / Statistical Model	U 	UNL		L	N	4/30/2024	N 				
18526 MEADOW LN	N/A	N		Jnknown		Age of Home / Statistical Model	0	UNL	L	L	N	4/30/2024	N				
18541 MEADOW LN 18414 STONECREEK DR	N/A N/A	N		Jnknown Jnknown		Age of Home / Statistical Model Age of Home / Statistical Model	11	UNL	L	L	N N	4/30/2024 4/30/2024	N N				
18521 MEADOW LN	N/A	N	-	Jnknown		Age of Home / Statistical Model Age of Home / Statistical Model	II .	LINI		ı	N	4/30/2024	N				
18605 GOLFVIEW DR	N/A	N		Jnknown		Age of Home / Statistical Model	U	UNL	1	1	N	4/30/2024	N				
17611 SURREY LN	N/A	N		Jnknown		Age of Home / Statistical Model	U	UNL		ı	N	4/30/2024	N				
17608 STONEBRIDGE DR	N/A	N	1	Jnknown		Age of Home / Statistical Model	U	UNL	L	L	N	4/30/2024	N				
2903 W 175TH ST	N/A	N			Unknown	<null> / Statistical Model</null>	U	U	L	L	N	4/30/2024	N				
17603 SURREY LN	N/A	N		Jnknown		Age of Home / Statistical Model	U	UNL	L	L	N	4/30/2024	N				
17512 CARRIAGEWAY DR	N/A	N		Jnknown		Age of Home / Statistical Model	U	UNL	L	L	N	4/30/2024	N				
17516 CARRIAGEWAY DR	N/A	N	N U	Jnknown		Age of Home / Statistical Model	U	UNL	L	L	N	4/30/2024	N				
17549 KEDZIE AVE	N/A	N	N U	Jnknown	1975	Age of Home / Statistical Model	U	UNL	L	L	N	4/30/2024	N				
17541 KEDZIE AVE	N/A	N	N U	Jnknown	1975	Age of Home / Statistical Model	U	UNL	L	L	N	4/30/2024	N				
17545 KEDZIE AVE	N/A	N	N U	Jnknown	1975	Age of Home / Statistical Model	U	UNL	L	L	N	4/30/2024	N				
17519 KEDZIE AVE	N/A	N	N U	Jnknown	1975	Age of Home / Statistical Model	U	UNL	L	L	N	4/30/2024	N				
17543 KEDZIE AVE	N/A	N	N U	Jnknown	1975	Age of Home / Statistical Model	U	UNL	L	L	N	4/30/2024	N				
17547 KEDZIE AVE	N/A	N	N U	Jnknown	1975	Age of Home / Statistical Model	U	UNL	L	L	N	4/30/2024	N				
17523 KEDZIE AVE	N/A	N	N U	Jnknown	1975	Age of Home / Statistical Model	U	UNL	L	L	N	4/30/2024	N				
17569 KEDZIE AVE	N/A	N	N U	Jnknown	1975	Age of Home / Statistical Model	U	UNL	L	L	N	4/30/2024	N				
17565 KEDZIE AVE	N/A	N	N U	Jnknown	1975	Age of Home / Statistical Model	U	UNL	L	L	N	4/30/2024	N				
17010 NOVAK DR	N/A	N	N U	Jnknown	Unknown	<null> / Statistical Model</null>	U	U	L	L	N	4/30/2024	N				
17524 CARRIAGEWAY DR	N/A	N		Jnknown		Age of Home / Statistical Model	U	UNL	L	L	N	4/30/2024	N				
17700 STONEBRIDGE DR	N/A	N		Jnknown		Age of Home / Statistical Model	U	UNL	L	L	N	4/30/2024	N				
17517 KEDZIE AVE	N/A	N	_	Jnknown		Age of Home / Statistical Model	U	UNL	<u>L</u>	L	N	4/30/2024	N				
17531 KEDZIE AVE	N/A	N 		Jnknown		Age of Home / Statistical Model	U 	UNL		L	N	4/30/2024	N 				
17561 KEDZIE AVE	N/A N/A	N N		Jnknown		Age of Home / Statistical Model		UNL	L	L	N	4/30/2024	N				
17563 KEDZIE AVE 17529 KEDZIE AVE	N/A N/A	N N		Jnknown Jnknown		Age of Home / Statistical Model Age of Home / Statistical Model	11	UNL	L	L	N N	4/30/2024 4/30/2024	N N				
17535 KEDZIE AVE	N/A N/A	N		Jnknown		Age of Home / Statistical Model Age of Home / Statistical Model	II	UNL	1	1	N	4/30/2024	N				
2931 W 175TH ST	N/A	N			Unknown	<null></null>	U	U	U	U	N	N/R	N.				
17832 RIDGEWOOD DR	N/A	N		Jnknown		Age of Home / Statistical Model	U	UNL	UNL	NL	N	N/R	N				
2624 TURTLE CREEK DR	N/A	N		Jnknown		Age of Home / Statistical Model	U	U	UNL	U	N	N/R	N				
17608 OAKWOOD DR	N/A	N		Jnknown		Age of Home / Statistical Model	U	UNL	UNL	NL	N	N/R	N				
3202 FOUNTAINEBLEAU DR	N/A	N		Jnknown		Age of Home / Statistical Model	U	UNL	UNL	NL	N	N/R	N				
3512 WOODWORTH PL	N/A	N		Jnknown		Age of Home / Statistical Model	U	UNL	UNL	NL	N	N/R	N				
3214 CHARLEMAGNE AVE	N/A	N	N U	Jnknown		Age of Home / Statistical Model	U	UNL	UNL	NL	N	N/R	N				
2714 LARKSPUR LN	N/A	N	N U	Jnknown	1960	Age of Home / Statistical Model	U	U	UNL	U	N	N/R	N				
3404 FOUNTAINEBLEAU DR	N/A	N	N U	Jnknown	1972	Age of Home / Statistical Model	U	UNL	UNL	NL	N	N/R	N				
17805 TANGLEWOOD CT	N/A	N	N U	Jnknown	1975	Age of Home / Statistical Model	U	UNL	UNL	NL	N	N/R	N	<u> </u>			
17514 OAKWOOD DR	N/A	N	N U	Jnknown	1960	Age of Home / Statistical Model	U	U	UNL	U	N	N/R	N				
3109 OAKWOOD DR	N/A	N	N U	Jnknown	1992	Age of Home / Statistical Model	U	UNL	UNL	NL	N	N/R	N				
2702 TURTLE CREEK DR	N/A	N	N U	Jnknown		Age of Home / Statistical Model	U	U	UNL	U	N	N/R	N				
3216 MAPLE LN	N/A	N		Jnknown		Age of Home / Statistical Model	U	UNL	UNL	NL	N	N/R	N				
2703 LARKSPUR LN	N/A	N		Jnknown		Age of Home / Statistical Model	U	U	UNL	U	N	N/R	N				
17007 ELM DR	N/A	N		Jnknown		Age of Home / Statistical Model	U	UNL	UNL	NL	N	N/R	N				
22 CARRINGTON CT	N/A	N		Jnknown		Age of Home / Statistical Model	U	UNL	UNL	NL	N	N/R	N				
17004 PINE CT	N/A	N		Jnknown		Age of Home / Statistical Model	U	UNL	UNL	NL 	N	N/R	N				
17815 STONEBRIDGE DR	N/A	N		Jnknown		Age of Home / Statistical Model	U	UNL	UNL	NL 	N	N/R	N				
18121 CHARLEMAGNE AVE	N/A	N	N U	Jnknown	1974	Age of Home / Statistical Model	U	UNL	UNL	NL	N	N/R	N				

											Was Calvaniand						
Service Address	Lead and Copper Sample site	Is this a high-risk	Identified Since Last			Source of Information Used for Service Line	Gooseneck/	PWS-Owned Service	Customer Side Service Line	Classification for Entire Serivice	Was Galvanized Service Line Material	Date Customer Notified of Lead	Was a Lead Service Line Previously Replaced at		Material of Service Line	Has the customer refused access to the	Date of customer waiver or IDPH notification, if
Service Address	number.	Facility or Area?	Submitted Inventory	Installed	was Installed	Identification	Pigtail	Line Material	Material	Line	ever downstream of Lead?	Service Line	this Location?	Replaced	Replacement	property?	customer refused access to property
3107 OAKWOOD DR	N/A N/A	N		Jnknown		Age of Home / Statistical Model Age of Home / Statistical Model	U	UNL	UNL	NL	N N	N/R N/R	N N				
3400 FOUNTAINEBLEAU DR 2619 TURTLE CREEK DR	N/A	N		Jnknown Jnknown		Age of Home / Statistical Model	U II	II	UNL	II	N	N/R	N N				
3504 CHESTNUT DR	N/A	N		Jnknown		Age of Home / Statistical Model	U	UNL	UNL	NL	N	N/R	N				
3410 SEINE CT	N/A	N	N U	Jnknown	1975	Age of Home / Statistical Model	U	UNL	UNL	NL	N	N/R	N				
17502 BUTTERNUT RD	N/A	N	N U	Jnknown	1962	Age of Home / Statistical Model	U	UNL	UNL	NL	N	N/R	N				
2702 LARKSPUR LN	N/A	N	N U	Jnknown		Age of Home / Statistical Model	U	U	UNL	U	N	N/R	N				
18419 CARRINGTON CT	N/A	N		Jnknown		Age of Home	U	UNL	UNL	NL	N	N/R	N				
3412 CHESTNUT DR 2812 KNOLLWOOD PL	N/A N/A	N		Jnknown Jnknown		Age of Home / Statistical Model Age of Home / Statistical Model	U	UNL	UNL	NL	N	N/R N/R	N N				
2715 CHERRYWOOD LN	N/A	N		Jnknown		Age of Home / Statistical Model	II	II	UNL	II	N	N/R	N				
17905 ROYALE LN	N/A	N		Jnknown		Age of Home / Statistical Model	U	UNL	UNL	NL	N	N/R	N				
17212 ELM DR	N/A	N	N U	Jnknown	1962	Age of Home / Statistical Model	U	UNL	UNL	NL	N	N/R	N				
18455 STONECREEK DR	N/A	N	N U	Jnknown	1998	Age of Home	U	UNL	UNL	NL	N	N/R	N				
17510 OAKWOOD DR	N/A	N		Jnknown	1961	Age of Home / Statistical Model	U	UNL	UNL	NL	N	N/R	N				
18124 VERSAILLES LN	N/A	N		Jnknown		Age of Home / Statistical Model	U	UNL	UNL	NL	N	N/R	N				
17814 TANGLEWOOD CT	N/A	N		Jnknown		Age of Home / Statistical Model	U	UNL	UNL	NL	N	N/R	N				
10 CARRINGTON CT 17725 STONEBRIDGE DR	N/A N/A	N		Jnknown Jnknown		Age of Home / Statistical Model Age of Home / Statistical Model	II.	UNL	UNL	NI	N	N/R N/R	N N				
3413 HICKORY LN	N/A	N		Jnknown		Age of Home / Statistical Model	U	U	UNL	U	N	N/R	N				
2644 W 175TH ST	N/A	N		Jnknown		Age of Home / Statistical Model	U	UNL	UNL	NL	N	N/R	N				
20 CARRINGTON CT	N/A	N	N U	Jnknown	2001	Age of Home / Statistical Model	U	UNL	UNL	NL	N	N/R	N				
3420 MAPLE LN	N/A	N	N U	Jnknown	1962	Age of Home / Statistical Model	U	UNL	UNL	NL	N	N/R	N				
2616 TURTLE CREEK DR	N/A	N	N U	Jnknown	1960	Age of Home / Statistical Model	υ	U	UNL	U	N	N/R	N				
2713 TURTLE CREEK DR	N/A	N		Jnknown		Age of Home / Statistical Model	U	UNL	UNL	NL	N	N/R	N				
3704 STREAMWOOD DR	N/A	N		Jnknown		Age of Home	U	UNL	UNL	NL	N	N/R	N				
3415 LAUREL LN	N/A N/A	N		Jnknown		Age of Home / Statistical Model	U	UNL	UNL	NL	N	N/R N/R	N N				
3506 CHESTNUT DR 18120 ORLEANS DR	N/A	N		Jnknown Jnknown		Age of Home / Statistical Model Age of Home / Statistical Model	U U	UNL	UNL	NI.		N/R	N N				
2710 TURTLE CREEK DR	N/A	N		Jnknown		Age of Home / Statistical Model	U	U	UNL	U	N	N/R	N				
18450 CARRINGTON CT	N/A	N		Jnknown		Age of Home / Statistical Model	U	UNL	UNL	NL	N	N/R	N				
3301 LAUREL LN	N/A	N	N U	Jnknown	1964	Age of Home / Statistical Model	U	UNL	UNL	NL	N	N/R	N				
18415 RIVER RD	N/A	N	N U	Jnknown	1995	Age of Home / Statistical Model	U	UNL	UNL	NL	N	N/R	N				
2708 TURTLE CREEK DR	N/A	N	N U	Jnknown	1960	Age of Home / Statistical Model	U	U	UNL	U	N	N/R	N				
3306 LAUREL LN	N/A	N		Jnknown		Age of Home / Statistical Model	U	UNL	UNL	NL	N	N/R	N				
17512 OAKWOOD DR	N/A N/A	N		Jnknown		Age of Home / Statistical Model	U	U	UNL	U	N N	N/R	N N				
3312 MAPLE LN 17604 OAKWOOD DR	N/A	N		Jnknown Jnknown		Age of Home / Statistical Model Age of Home / Statistical Model	11	UNL	UNL	II	N	N/R N/R	N N				
3500 WOODWORTH PL	N/A	N		Jnknown		Age of Home / Statistical Model	U	UNL	UNL	NL	N	N/R	N				
17475 JOVANNA RD	N/A	N		Jnknown		Age of Home	U	UNL	UNL	NL	N	N/R	N				
17613 STONEBRIDGE DR	N/A	N	N U	Jnknown	1971	Age of Home / Statistical Model	U	UNL	UNL	NL	N	N/R	N				
17502 DANIELLE CT	N/A	N	N U	Jnknown	2007	Age of Home / Statistical Model	U	UNL	UNL	NL	N	N/R	N				
3402 FOUNTAINEBLEAU DR	N/A	N	N U	Jnknown		Age of Home / Statistical Model	U	UNL	UNL	NL	N	N/R	N				
3316 FOUNTAINEBLEAU DR	N/A	N		Jnknown		Age of Home / Statistical Model	U	UNL	UNL	NL	N	N/R	N				
2701 LARKSPUR LN	N/A	N		Jnknown		Age of Home / Statistical Model	U	U	UNL	U	N	N/R	N				
18612 AUGUSTA LN 18102 VERSAILLES LN	N/A N/A	N		Jnknown Jnknown		Age of Home / Statistical Model Age of Home / Statistical Model	II .	UNL	UNL	NI	N	N/R N/R	N.				
3514 WOODWORTH PL	N/A	N		Jnknown		Age of Home / Statistical Model	U	UNL	UNL	NL	N	N/R	N				
2808 KNOLLWOOD PL	N/A	N		Jnknown		Age of Home / Statistical Model	U	UNL	UNL	NL	N	N/R	N				
18501 MICHAEL CT	N/A	N	N U	Jnknown		Age of Home / Statistical Model	U	UNL	UNL	NL	N	N/R	N				
17505 BUTTERNUT RD	N/A	N	N U	Jnknown	1962	Age of Home / Statistical Model	U	UNL	UNL	NL	N	N/R	N				
3508 WOODWORTH PL	N/A	N	N U	Jnknown		Age of Home / Statistical Model	U	UNL	UNL	NL	N	N/R	N				
17415 CENTRAL PARK AVE	N/A	N		Jnknown		Age of Home / Statistical Model	U	UNL	UNL	NL		N/R	N				
17510 BUTTERNUT RD	N/A	N		Jnknown		Age of Home / Statistical Model	U	UNL	UNL	NL	N	N/R	N N				
3515 BIRCHWOOD DR 2706 LARKSPUR LN	N/A N/A	N		Jnknown Jnknown		Age of Home / Statistical Model Age of Home / Statistical Model	II.	UNL	UNL	II	N	N/R N/R	N.				
2706 LARKSPUR LN 16917 ELM DR	N/A	N		Jnknown		Age of Home / Statistical Model	U	UNL	UNL	NI.		N/R	N				
2637 W 175TH ST	N/A	N		Jnknown		Age of Home / Statistical Model	U	UNL	UNL	NL	N	N/R	N				
17113 LOCUST DR	N/A	N		Jnknown		Age of Home / Statistical Model	U	UNL	UNL	NL	N	N/R	N				
17911 OLD TRAIL RD	N/A	N		Jnknown		Age of Home / Statistical Model	U	UNL	UNL	NL	N	N/R	N				
18410 RIVER RD	N/A	N	N U	Jnknown	1997	Age of Home / Statistical Model	U	UNL	UNL	NL	N	N/R	N				
3310 MAPLE LN	N/A	N		Jnknown		Age of Home / Statistical Model	U	UNL	UNL	NL	N	N/R	N				
3003 GREENWOOD RD	N/A	N	N U	Jnknown	1971	Age of Home / Statistical Model	U	UNL	UNL	NL	N	N/R	N				

	Lead and Copper			Year PWS-Owned Yea		Source of Information Used for Service Line	Gooseneck/	PWS-Owned Service	Customer Side	Classification for	Was Galvanized Service Line Material	Date Customer	Was a Lead Service Line	Date Lead Service Line	Material of Service Line	Has the customer	Date of customer waiver or IDPH notification, if
Service Address	Sample site number.	Facility or Area? Submi	tified Since Last nitted Inventory	Service Line was Side Installed wa	e Service Line as Installed	Identification	Pigtail	Line Material	Service Line Material	Entire Serivice Line	ever downstream of	Notified of Lead Service Line	Previously Replaced at this Location?	Replaced	Replacement	refused access to the property?	customer refused access to property
											Lead?						to property
3005 GREENWOOD RD	N/A	N N		Unknown	1971	Age of Home / Statistical Model	U	UNL	UNL	NL	N	N/R	N				
18505 ALEXIS CT	N/A	N N	ı	Unknown		Age of Home / Statistical Model	U	UNL	UNL	NL	N	N/R	N				
3508 CHESTNUT DR	N/A	N N		Unknown		Age of Home / Statistical Model	U 	UNL	UNL	NL 	N 	N/R	N 				
18409 RIVER RD 3201 BIRCHWOOD DR	N/A N/A	N N		Unknown Unknown		Age of Home / Statistical Model Age of Home / Statistical Model	U	UNL	UNL	NL NI	N	N/R N/R	N				
2905 GREENWOOD RD	N/A	N N		Unknown		Age of Home / Statistical Model	U	UNL	UNL	NL	N	N/R	N				
3418 BIRCHWOOD DR	N/A	N N		Unknown		Age of Home / Statistical Model	U	UNL	UNL	NL	N	N/R	N				
17909 OLD TRAIL RD	N/A	N N		Unknown	1979	Age of Home / Statistical Model	U	UNL	UNL	NL	N	N/R	N				
2907 GREENWOOD RD	N/A	N N		Unknown	1969	Age of Home / Statistical Model	U	UNL	UNL	NL	N	N/R	N				
2803 GREENWOOD RD	N/A	N N		Unknown		Age of Home / Statistical Model	U	UNL	UNL	NL	N	N/R	N				
17106 ELM DR	N/A N/A	N N		Unknown Unknown		Age of Home / Statistical Model	U	UNL	UNL	NL NI	N	N/R N/R	N				
3009 GREENWOOD RD 3419 MAPLE LN	N/A N/A	N N		Unknown		Age of Home / Statistical Model Age of Home / Statistical Model	IJ	LINI	UNL	NI	N	N/R	N				
3007 GREENWOOD RD	N/A	N N		Unknown		Age of Home / Statistical Model	U	UNL	UNL	NL	N	N/R	N				
17107 ELM DR	N/A	N N		Unknown	1962	Age of Home / Statistical Model	U	UNL	UNL	NL	N	N/R	N				
2612 W 175TH ST	N/A	N N	ı	Unknown	1958	Age of Home / Statistical Model	U	U	UNL	U	N	N/R	N				
2807 GREENWOOD RD	N/A	N N		Unknown		Age of Home / Statistical Model	U	UNL	UNL	NL	N	N/R	N				
3316 MAPLE LN	N/A	N N		Unknown		Age of Home / Statistical Model	U	UNL	UNL	NL	N	N/R	N				
17115 LOCUST DR 18600 AUGUSTA LN	N/A N/A	N N	1	Unknown Unknown		Age of Home / Statistical Model Age of Home / Statistical Model	U	UNL	UNL	NL NI	N	N/R N/R	N				
3513 HAZEL LN	N/A	N N		Unknown		Age of Home / Statistical Model	U	UNL	UNL	NL	N	N/R	N				
3610 GLYNWOOD LN	N/A	N N		Unknown		Age of Home / Statistical Model	U	UNL	UNL	NL	N	N/R	N				
3410 CHAMBORD LN	N/A	N N	ı	Unknown	1974	Age of Home / Statistical Model	U	UNL	UNL	NL	N	N/R	N				
17611 BALMORAL LN	N/A	N N		Unknown	1993	Age of Home / Statistical Model	U	UNL	UNL	NL	N	N/R	N				
17406 WELLINGTON DR	N/A	N N		Unknown		Age of Home / Statistical Model	U	UNL	UNL	NL	N	N/R	N				
3414 CHAMBORD LN	N/A	N N		Unknown		Age of Home / Statistical Model	U 	UNL	UNL	NL 	N 	N/R	N				
17611 ARLINGTON LN 3323 MONTMARTE AVE	N/A N/A	N N		Unknown Unknown		Age of Home / Statistical Model Age of Home / Statistical Model	U	UNL	UNL	NL	N	N/R N/R	N				
3403 W 173RD ST	N/A	N N		Unknown		Age of Home / Statistical Model	U	U	UNL	U	N	N/R	N				
17800 TANGLEWOOD CT	N/A	N N		Unknown		Age of Home / Statistical Model	U	UNL	UNL	NL	N	N/R	N				
17724 TANGLEWOOD CT	N/A	N N	ı	Unknown	1993	Age of Home / Statistical Model	U	UNL	UNL	NL	N	N/R	N				1
17319 BURR OAK LN	N/A	N N	I	Unknown		Age of Home / Statistical Model	U	UNL	UNL	NL	N	N/R	N				
3101 SMOKETREE CT	N/A	N N		Unknown		Age of Home / Statistical Model	U	UNL	UNL	NL 	N	N/R	N				
17812 TANGLEWOOD CT 3617 BRIAR LN	N/A N/A	N N		Unknown Unknown		Age of Home / Statistical Model Age of Home / Statistical Model	U	UNL	UNL	NL	N	N/R N/R	N				
17702 ARLINGTON LN	N/A N/A	N N		Unknown		Age of Home / Statistical Model	U	UNL	UNL	NL	N	N/R	N				
3601 BRIAR LN	N/A	N N		Unknown		Age of Home / Statistical Model	U	UNL	UNL	NL	N	N/R	N				
17607 ARLINGTON LN	N/A	N N		Unknown	1998	Age of Home / Statistical Model	U	UNL	UNL	NL	N	N/R	N				
3106 SMOKETREE CT	N/A	N N	Į.	Unknown	1976	Age of Home / Statistical Model	U	UNL	UNL	NL	N	N/R	N				1
17002 PINE CT	N/A	N N		Unknown		Age of Home / Statistical Model	U	UNL	UNL	NL	N	N/R	N				
2717 CHERRYWOOD LN	N/A	N N		Unknown		Age of Home / Statistical Model	U 	UNL	UNL	NL 	N 	N/R	N 				
3425 MONTMARTE AVE 3406 BIRCHWOOD DR	N/A N/A	N N		Unknown Unknown		Age of Home / Statistical Model Age of Home / Statistical Model	IJ	UNL	UNL	NI	N	N/R N/R	N				
17506 OAKWOOD DR	N/A	N N		Unknown		Age of Home / Statistical Model	U	UNL	UNL	NL	N	N/R	N				
3603 BRIAR LN	N/A	N N	1	Unknown		Age of Home / Statistical Model	U	UNL	UNL	NL	N	N/R	N				
3411 HICKORY LN	N/A	N N		Unknown	1960	Age of Home / Statistical Model	U	U	UNL	U	N	N/R	N				
17508 OAKWOOD DR	N/A	N N		Unknown		Age of Home / Statistical Model	U	U	UNL	U	N	N/R	N				
17810 TANGLEWOOD CT	N/A	N N		Unknown		Age of Home / Statistical Model	U	UNL	UNL	NL	N	N/R	N				
17817 OLD TRAIL RD 3416 CHESTNUT DR	N/A N/A	N N		Unknown		Age of Home / Statistical Model Age of Home / Statistical Model	U	UNL	UNL	NL	N	N/R N/R	N				
2710 CHERRYWOOD LN	N/A N/A	N N		Unknown		Age of Home / Statistical Model Age of Home / Statistical Model	U	U	UNL	U	N	N/R N/R	N				
18623 AUGUSTA LN	N/A	N N		Unknown		Age of Home / Statistical Model	U	UNL	UNL	NL	N	N/R	N				
3422 BIRCHWOOD DR	N/A	N N		Unknown		Age of Home / Statistical Model	U	UNL	UNL	NL	N	N/R	N				
2716 TURTLE CREEK DR	N/A	N N		Unknown		Age of Home / Statistical Model	U	U	UNL	U	N	N/R	N				
17904 MILLSTONE RD	N/A	N N		Unknown		Age of Home / Statistical Model	U	UNL	UNL	NL	N	N/R	N				
3605 BRIAR LN	N/A	N N		Unknown		Age of Home / Statistical Model	U	UNL	UNL	NL	N	N/R	N				
3314 MAPLE LN 3105 SHAGBARK LN	N/A N/A	N N		Unknown Unknown		Age of Home / Statistical Model Age of Home / Statistical Model	U III	UNL	UNL	NI.	N	N/R N/R	IN N				
18506 INDIE CT	N/A N/A	N N		Unknown		Age of Home / Statistical Model Age of Home / Statistical Model	U	UNL	UNL	NL	N	N/R	N				
17809 OAKWOOD DR	N/A	N N		Unknown		Age of Home / Statistical Model	U	UNL	UNL	NL	N	N/R	N				
3420 BIRCHWOOD DR	N/A	N N		Unknown		Age of Home / Statistical Model	U	UNL	UNL	NL	N	N/R	N				
17013 ELM DR	N/A	N N		Unknown	1965	Age of Home / Statistical Model	U	UNL	UNL	NL	N	N/R	N				
17800 PEBBLEWOOD LN	N/A	N N	ļ	Unknown	1968	Age of Home / Statistical Model	U	UNL	UNL	NL	N	N/R	N				

Sarvica Address	Lead and Copper	is this a nigh-risk		Year PWS-Owned Year Custo Service Line was Side Service		Gooseneck/	PWS-Owned Service	Customer Side	Classification for	Was Galvanized Service Line Material		Was a Lead Service Line Previously Replaced at	Date Lead Service Line	Material of Service Line	Has the customer	Date of customer waiver or IDPH notification, if
Service Address	Sample site number.	Facility or Area?	ubmitted Inventory	Service Line was Side Service was Installed	Identification	Pigtail	Line Material	Service Line Material	Entire Serivice Line	ever downstream of Lead?	Service Line	this Location?	Replaced	Replacement	refused access to the property?	customer refused access to property
										Lead:						
3422 MAPLE LN	N/A	N N		Unknown	1964 Age of Home / Statistical Model	U	UNL	UNL	NL	N	N/R	N				
18609 AUGUSTA LN 17001 LOCUST DR	N/A N/A	N N		Unknown Unknown	2000 Age of Home / Statistical Model 1967 Age of Home / Statistical Model	U	UNL	UNL	NL	N	N/R N/R	N				
2620 TURTLE CREEK DR	N/A	N N		Unknown	1960 Age of Home / Statistical Model	U	U	UNL	U	N	N/R	N				
3006 BUTTONWOOD WALK	N/A	N N		Unknown	1970 Age of Home / Statistical Model	U	UNL	UNL	NL	N	N/R	N				
3815 CARRINGTON DR	N/A	N N		Unknown	1998 Age of Home / Statistical Model	U	UNL	UNL	NL	N	N/R	N				
2722 LARKSPUR LN	N/A	N N		Unknown	1960 Age of Home / Statistical Model	U	U	UNL	U	N	N/R	N				
2600 W 175TH ST	N/A	N N		Unknown	1957 Age of Home / Statistical Model	U	U	UNL	U	N	N/R	N				
2622 TURTLE CREEK DR	N/A N/A	N N		Unknown	1961 Age of Home / Statistical Model	U	UNL	UNL	NL 	N	N/R N/R	N				
3817 CARRINGTON DR 2724 LARKSPUR LN	N/A N/A	N N		Unknown Unknown	1998 Age of Home / Statistical Model 1960 Age of Home / Statistical Model	Ш	II	LINI	II	N	N/R	N				
3203 FOUNTAINEBLEAU DR	N/A	N N		Unknown	1971 Age of Home / Statistical Model	U	UNL	UNL	NL	N	N/R	N				
3320 CHESTNUT CT	N/A	N N		Unknown	1966 Age of Home / Statistical Model	U	UNL	UNL	NL	N	N/R	N				
3613 RIVER RD	N/A	N N		Unknown	1999 Age of Home / Statistical Model	U	UNL	UNL	NL	N	N/R	N				
17811 OAKWOOD DR	N/A	N N		Unknown	1970 Age of Home / Statistical Model	U	UNL	UNL	NL	N	N/R	N				
2638 W 175TH ST	N/A	N N		Unknown	1978 Age of Home / Statistical Model	U	UNL	UNL	NL	N	N/R	N				
17803 OAKWOOD DR	N/A	N N		Unknown	1968 Age of Home / Statistical Model 1971 Age of Home / Statistical Model	U	UNL	UNL	NL 	N	N/R	N				
3408 BIRCHWOOD DR 18502 INDIE CT	N/A N/A	N N		Unknown Unknown	1991 Age of Home / Statistical Model 1998 Age of Home / Statistical Model	II	LINI	LINI	NI.	N	N/R N/R	N				
17910 MILLSTONE RD	N/A	N N		Unknown	1988 Age of Home / Statistical Model	U	UNL	UNL	NL	N	N/R	N				
2917 GREENWOOD RD	N/A	N N		Unknown	1971 Age of Home / Statistical Model	U	UNL	UNL	NL	N	N/R	N				
3418 CHESTNUT DR	N/A	N N		Unknown	1968 Age of Home / Statistical Model	U	UNL	UNL	NL	N	N/R	N				
3615 RIVER RD	N/A	N N		Unknown	1998 Age of Home / Statistical Model	U	UNL	UNL	NL	N	N/R	N				
3108 SMOKETREE CT	N/A	N N		Unknown	1990 Age of Home / Statistical Model	U	UNL	UNL	NL	N	N/R	N				
17105 ELM DR	N/A	N N		Unknown	1963 Age of Home / Statistical Model	U	UNL	UNL	NL	N	N/R	N				
3318 CHESTNUT CT	N/A N/A	N N		Unknown	1966 Age of Home / Statistical Model	U	UNL	UNL	NL	N	N/R N/R	N				
17616 OAKWOOD DR 17412 CENTRAL PARK AVE	N/A N/A	N N		Unknown Unknown	1961 Age of Home / Statistical Model 2007 Age of Home / Statistical Model	U	LINI	UNL	NL	N	N/R N/P	N				
2636 W 175TH ST	N/A	N N		Unknown	1956 Age of Home / Statistical Model	U	U	UNL	U	N	N/R	N				
18505 INDIE CT	N/A	N N		Unknown	2000 Age of Home / Statistical Model	U	UNL	UNL	NL	N	N/R	N				
3512 BIRCHWOOD DR	N/A	N N		Unknown	1970 Age of Home / Statistical Model	U	UNL	UNL	NL	N	N/R	N				
2919 GREENWOOD RD	N/A	N N		Unknown	1971 Age of Home / Statistical Model	U	UNL	UNL	NL	N	N/R	N				
2608 W 175TH ST	N/A	N N		Unknown	1957 Age of Home / Statistical Model	U	U	UNL	U	N	N/R	N				
17503 BUTTERNUT RD	N/A	N N		Unknown	1963 Age of Home / Statistical Model	U	UNL	UNL	NL 	N	N/R	N				
17825 OLD TRAIL RD 18411 RIVER RD	N/A N/A	N N		Unknown Unknown	1977 Age of Home / Statistical Model 1995 Age of Home / Statistical Model	U	UNL	UNL	NL	N	N/R N/R	N				
17907 OLD TRAIL RD	N/A	N N		Unknown	1978 Age of Home / Statistical Model	IJ	UNL	UNL	NL	N	N/R	N				
3402 CHAMBORD LN	N/A	N N		Unknown	1972 Age of Home / Statistical Model	U	UNL	UNL	NL	N	N/R	N				
17903 ROYALE LN	N/A	N N		Unknown	1974 Age of Home / Statistical Model	U	UNL	UNL	NL	N	N/R	N				
17801 DOGWOOD LN	N/A	N N		Unknown	1962 Age of Home / Statistical Model	U	UNL	UNL	NL	N	N/R	N				1
3514 BIRCHWOOD DR	N/A	N N		Unknown	1970 Age of Home / Statistical Model	U	UNL	UNL	NL	N	N/R	N				
17819 OLD TRAIL RD	N/A	N N		Unknown	1976 Age of Home / Statistical Model	U	UNL	UNL	NL	N 	N/R	N				
17504 BUTTERNUT RD	N/A	N N		Unknown	1962 Age of Home / Statistical Model	U	UNL	UNL	NL	N	N/R	N				
18456 CARRINGTON CT 3308 LAUREL LN	N/A N/A	N N		Unknown Unknown	1999 Age of Home / Statistical Model 1965 Age of Home / Statistical Model	U	UNL	UNL	NI.	N	N/R N/R	N N				
17905 OLD TRAIL RD	N/A	N N		Unknown	1980 Age of Home / Statistical Model	U	UNL	UNL	NL	N	N/R	N				
18122 CHARLEMAGNE AVE	N/A	N N		Unknown	1975 Age of Home / Statistical Model	U	UNL	UNL	NL	N	N/R	N				
18407 RIVER RD	N/A	N N		Unknown	1995 Age of Home / Statistical Model	U	UNL	UNL	NL	N	N/R	N				<u> </u>
3812 CARRINGTON DR	N/A	N N		Unknown	1998 Age of Home / Statistical Model	U	UNL	UNL	NL	N	N/R	N				
17823 OLD TRAIL RD	N/A	N N		Unknown	1978 Age of Home / Statistical Model	U	UNL	UNL	NL 	N	N/R	N				
17003 LOCUST DR 3903 CARRINGTON DR	N/A	N N		Unknown	1967 Age of Home / Statistical Model	U	UNL	UNL	NL	N	N/R N/R	N				
17500 BUTTERNUT RD	N/A N/A	N N		Unknown Unknown	1999 Age of Home / Statistical Model 1961 Age of Home / Statistical Model	U	UNL	UNL	NI.	N	N/R N/R	N				
2819 GREENWOOD RD	N/A	N N		Unknown	1969 Age of Home / Statistical Model	U	UNL	UNL	NL	N	N/R	N				
3505 CHESTNUT DR	N/A	N N		Unknown	1968 Age of Home / Statistical Model	U	UNL	UNL	NL	N	N/R	N				
3611 WELLINGTON CT	N/A	N N		Unknown	1971 Age of Home / Statistical Model	U	UNL	UNL	NL	N	N/R	N				
3110 OAKWOOD DR	N/A	N N		Unknown	1979 Age of Home / Statistical Model	U	UNL	UNL	NL	N	N/R	N				
3511 FOUNTAINEBLEAU DR	N/A	N N		Unknown	1974 Age of Home / Statistical Model	U	UNL	UNL	NL	N	N/R	N				—
17616 ARLINGTON LN	N/A	N N		Unknown	1996 Age of Home / Statistical Model	U	UNL	UNL	NL 	N	N/R	N				
17619 CENTRAL PARK AVE	N/A N/A	N N		Unknown Unknown	1995 Age of Home / Statistical Model 2001 Age of Home / Statistical Model	U	UNL	UNL	NL NI	N	N/R N/R	N				
18605 AUGUSTA LN 17903 CHARTRES CT	N/A N/A	N N		Unknown	1972 Age of Home / Statistical Model 1972 Age of Home / Statistical Model	U	UNL	UNL	NL	N	N/R N/R	N				
3011 SURREY LN	N/A	N N		Unknown	1993 Age of Home / Statistical Model	U	UNL	UNL	NL	N	N/R	N				
					,		•									-

Service Address	Lead and Copper Sample site number.	Is this a high-risk Facility or Area?	Identified Since Last S			Source of Information Used for Service Line Identification	Gooseneck/ Pigtail	PWS-Owned Service Line Material	Customer Side Service Line Material	Classification for Entire Serivice Line	Was Galvanized Service Line Material ever downstream of Lead?		Was a Lead Service Line Previously Replaced at this Location?	Date Lead Service Line Replaced	Material of Service Line Replacement	Has the customer refused access to the property?	Date of customer waiver or IDPH notification, if customer refused access to property
3909 EDGEWATER DR	N/A	N	N Ui	nknown	1993	Age of Home / Statistical Model	U	UNL	UNL	NL	N	N/R	N				
17305 BURR OAK LN	N/A	N	N Ui	nknown	1966	Age of Home / Statistical Model	υ	UNL	UNL	NL	N	N/R	N				
17311 CENTRAL PARK AVE	N/A	N	N Ui	nknown	1971	Age of Home / Statistical Model	U	UNL	UNL	NL	N	N/R	N				
3709 TAMARIND LN	N/A	N	N U	nknown	1971	Age of Home / Statistical Model	U	UNL	UNL	NL	N	N/R	N				
18604 AUGUSTA LN	N/A	N	N Ui	nknown	2001	Age of Home / Statistical Model	υ	UNL	UNL	NL	N	N/R	N				
17509 CENTRAL PARK AVE	N/A	N	N U	nknown	1994	Age of Home / Statistical Model	U	UNL	UNL	NL	N	N/R	N				
3615 PEACH GROVE LN	N/A	N	N Ui	nknown		Age of Home / Statistical Model	U	UNL	UNL	NL	N	N/R	N				
3704 TAMARIND LN	N/A	N		nknown		Age of Home / Statistical Model	U	UNL	UNL	NL	N	N/R	N				
3535 MARSEILLE LN	N/A N/A	N		nknown		Age of Home / Statistical Model	U 	UNL	UNL	NL 	N 	N/R	N N				
3407 HICKORY LN 3712 RIVER RD	N/A N/A	N		nknown		Age of Home / Statistical Model Age of Home / Statistical Model	11	UNL	UNL	NI	N	N/R N/R	N N				
3614 BRIAR LN	N/A	N		nknown		Age of Home / Statistical Model	П	LINI	UNL	NI	N	N/R	N				
17118 LOCUST DR	N/A	N	1	nknown		Age of Home / Statistical Model	U	UNL	UNL	NL	N	N/R	N				
17219 SPRINGTIDE LN	N/A	N	N Ui	nknown		Age of Home / Statistical Model	U	UNL	UNL	NL	N	N/R	N				
17218 PEACH GROVE LN	N/A	N	N Ui	nknown	1971	Age of Home / Statistical Model	U	UNL	UNL	NL	N	N/R	N				
17604 ARLINGTON LN	N/A	N	N Uı	nknown	1993	Age of Home / Statistical Model	U	UNL	UNL	NL	N	N/R	N				
3911 EDGEWATER DR	N/A	N	N U	nknown	1993	Age of Home / Statistical Model	U	UNL	UNL	NL	N	N/R	N				
17613 BALMORAL LN	N/A	N	N Ui	nknown	1995	Age of Home / Statistical Model	U	UNL	UNL	NL	N	N/R	N				
17615 ARLINGTON LN	N/A	N	N U	nknown		Age of Home / Statistical Model	U	UNL	UNL	NL	N	N/R	N				
3108 OAKWOOD DR	N/A	N		nknown		Age of Home / Statistical Model	U	UNL	UNL	NL	N L	N/R	N				
3218 WOODWORTH PL	N/A	N		nknown		Age of Home / Statistical Model	U 	U	UNL	U 	N	N/R	N				
18507 INDIE CT	N/A N/A	N		nknown		Age of Home / Statistical Model	U 	UNL	UNL	NL	N 	N/R	N N				
3624 GLYNWOOD LN 17826 OLD TRAIL RD	N/A N/A	N		nknown		Age of Home / Statistical Model Age of Home / Statistical Model	U	UNL	UNL	NL	N	N/R N/R	N N				
18509 MICHAEL CT	N/A	N		nknown		Age of Home / Statistical Model	11	UNL	UNL	NI	N	N/R	N N				
3406 CHAMBORD LN	N/A	N		nknown		Age of Home / Statistical Model	U	UNL	UNL	NL	N	N/R	N				
17621 CENTRAL PARK AVE	N/A	N		nknown		Age of Home / Statistical Model	U	UNL	UNL	NL	N	N/R	N				
17609 ARLINGTON LN	N/A	N	N Ui	nknown		Age of Home / Statistical Model	U	UNL	UNL	NL	N	N/R	N				
18511 MICHAEL CT	N/A	N	N Uı	nknown	1996	Age of Home / Statistical Model	U	UNL	UNL	NL	N	N/R	N				
17813 RIDGEWOOD DR	N/A	N	N U	nknown	1975	Age of Home / Statistical Model	U	UNL	UNL	NL	N	N/R	N				
17212 CENTRAL PARK AVE	N/A	N	N Ui	nknown	1966	Age of Home / Statistical Model	υ	UNL	UNL	NL	N	N/R	N				
3013 SURREY LN	N/A	N	N U	nknown	1993	Age of Home / Statistical Model	U	UNL	UNL	NL	N	N/R	N				
18412 RIVER RD	N/A	N		nknown		Age of Home / Statistical Model	U	UNL	UNL	NL	N	N/R	N				
3605 WELLINGTON CT	N/A	N		nknown		Age of Home / Statistical Model	U	UNL	UNL	NL	N	N/R	N				
17205 SPRINGTIDE LN	N/A	N		nknown		Age of Home / Statistical Model	U 	UNL	UNL	NL 	N 	N/R	N 				
3613 PEACH GROVE LN 17304 APPLE TREE DR	N/A N/A	N		nknown		Age of Home / Statistical Model Age of Home / Statistical Model	U	UNL	UNL	NL	N	N/R N/R	N N				
18313 CARRINGTON DR	N/A	v		nknown		Age of Home / Statistical Model	11	LINI	UNL	NI	N	N/R	N				
3112 OAKWOOD DR	N/A	N		nknown		Age of Home / Statistical Model	U	UNL	UNL	NI.	N	N/R	N .				
3619 WHEELWOOD CT	N/A	N		nknown		Age of Home / Statistical Model	U	UNL	UNL	NL	N	N/R	N				
3421 HAZEL LN	N/A	N	1	nknown		Age of Home / Statistical Model	U	UNL	UNL	NL	N	N/R	N				
17314 BURR OAK LN	N/A	N	N Ui	nknown	1965	Age of Home / Statistical Model	U	UNL	UNL	NL	N	N/R	N				
3114 OAKWOOD DR	N/A	N	N U	nknown	1993	Age of Home / Statistical Model	U	UNL	UNL	NL	N	N/R	N				
17810 STONEBRIDGE DR	N/A	N	N Uı	nknown	1990	Age of Home / Statistical Model	U	UNL	UNL	NL	N	N/R	N				
3106 OAKWOOD DR	N/A	N	N Ui	nknown		Age of Home / Statistical Model	U	UNL	UNL	NL	N	N/R	N				
17309 CENTRAL PARK AVE	N/A	N		nknown		Age of Home / Statistical Model	U	UNL	UNL	NL	N	N/R	N				
17318 BURR OAK LN	N/A	N		nknown		Age of Home / Statistical Model	U	UNL	UNL	NL	N	N/R	N				
26 CARRINGTON CT	N/A	N		nknown		Age of Home / Statistical Model	U	UNL	UNL	NL	N	N/R	N				
17917 NORMANDY LN	N/A N/A	N		nknown		Age of Home / Statistical Model	U	UNL	UNL	NL	N	N/R	N N				
17606 BALMORAL LN 3627 GLYNWOOD LN	N/A N/A	N		nknown		Age of Home / Statistical Model Age of Home / Statistical Model	II	UNL	UNL	NI	N	N/R N/R	N.				
3513 FOUNTAINEBLEAU DR	N/A	N		nknown		Age of Home / Statistical Model	11	LINI	UNL	NI	N	N/R	N				
17309 PEACH GROVE LN	N/A	N		nknown		Age of Home / Statistical Model	U	UNL	UNL	NL	N	N/R	N				
17609 BALMORAL LN	N/A	N		nknown		Age of Home / Statistical Model	U	UNL	UNL	NL		N/R	N				
3327 MONTMARTE AVE	N/A	N		nknown		Age of Home / Statistical Model	U	UNL	UNL	NL	N	N/R	N				
3423 HAZEL LN	N/A	N		nknown	1964	Age of Home / Statistical Model	U	UNL	UNL	NL	N	N/R	N				
3104 OAKWOOD DR	N/A	N	N Ui	nknown	1980	Age of Home / Statistical Model	U	UNL	UNL	NL	N	N/R	N				
3607 WELLINGTON CT	N/A	N	N Ui	nknown	1971	Age of Home / Statistical Model	U	UNL	UNL	NL	N	N/R	N				
17511 CENTRAL PARK AVE	N/A	N	N Ui	nknown		Age of Home / Statistical Model	U	UNL	UNL	NL	N	N/R	N				
3501 HAZEL LN	N/A	N	N U	nknown		Age of Home / Statistical Model	U	UNL	UNL	NL	N	N/R	N				
3617 COVENTRY CT	N/A	N		nknown		Age of Home / Statistical Model	U	UNL	UNL	NL	N	N/R	N				
3715 WELLINGTON DR	N/A	N		nknown		Age of Home / Statistical Model	U	UNL	UNL	NL	N	N/R	N				
3802 RIVER RD	N/A	N	N Ui	nknown	1996	Age of Home / Statistical Model	Įυ	UNL	UNL	NL	N	N/R	N				

											Was Calvaniand						
Service Address	Lead and Copper Sample site	Is this a high-risk	Service Line Newly Y Identified Since Last			Source of Information Used for Service Line	Gooseneck/	PWS-Owned Service	Customer Side Service Line	Classification for Entire Serivice	Was Galvanized Service Line Material	Date Customer Notified of Lead	Was a Lead Service Line Previously Replaced at		Material of Service Line	Has the customer refused access to the	Date of customer waiver or IDPH notification, if
551115571111555	number.	Facility or Area?	Submitted Inventory	Installed	was Installed	Identification	Pigtail	Line Material	Material	Line	ever downstream of Lead?	Service Line	this Location?	Replaced	Replacement	property?	customer refused access to property
and way are the					4050	Age of Home / Statistical Model						/5					
3418 HICKORY LN 17204 COTTONWOOD CT	N/A N/A	N		Jnknown Jnknown		Age of Home / Statistical Model Age of Home / Statistical Model	U U	UNI	UNL	NI	N N	N/R N/R	N N				
3800 RIVER RD	N/A	N		Jnknown		Age of Home / Statistical Model	U	UNL	UNL	NL	N	N/R	N				
3431 WOODWORTH PL	N/A	N	N U	Jnknown		Age of Home / Statistical Model	U	UNL	UNL	NL	N	N/R	N				
3104 SMOKETREE CT	N/A	N	N U	Jnknown	1976	Age of Home / Statistical Model	U	UNL	UNL	NL	N	N/R	N				
3607 TAMARIND LN	N/A	N	N U	Jnknown		Age of Home / Statistical Model	U	UNL	UNL	NL	N	N/R	N				
3609 BRIAR LN	N/A	N		Jnknown		Age of Home / Statistical Model	U	UNL	UNL	NL 	N	N/R	N				
3206 BIRCHWOOD DR 3109 SMOKETREE CT	N/A N/A	N		Jnknown Jnknown		Age of Home / Statistical Model Age of Home / Statistical Model	U	UNL	UNL	NL NI	N	N/R N/R	N N				
3608 GLYNWOOD LN	N/A	N		Jnknown		Age of Home / Statistical Model	IJ	LINI	LINI	NI	N	N/R	N N				
17908 OLD TRAIL RD	N/A	N	-	Jnknown		Age of Home / Statistical Model	U	UNL	UNL	NL	N	N/R	N				
17615 BALMORAL LN	N/A	N	N U	Jnknown	1993	Age of Home / Statistical Model	U	UNL	UNL	NL	N	N/R	N				
17824 OLD TRAIL RD	N/A	N	N U	Jnknown	1976	Age of Home / Statistical Model	U	UNL	UNL	NL	N	N/R	N				
3111 OAKWOOD DR	N/A	N	N U	Jnknown		Age of Home / Statistical Model	U	UNL	UNL	NL	N	N/R	N				
17208 ELM DR	N/A	N		Jnknown		Age of Home / Statistical Model	U	UNL	UNL	NL	N	N/R	N				
3715 RIVER RD 17811 RIDGEWOOD DR	N/A N/A	N		Jnknown Jnknown		Age of Home / Statistical Model Age of Home / Statistical Model	U	UNL	UNL	NL NI	N	N/R N/R	N N				
3713 WELLINGTON DR	N/A	N		Jnknown		Age of Home / Statistical Model	IJ	UNL	UNL	NI	N	N/R	N N				
3214 MAPLE LN	N/A	N		Jnknown		Age of Home / Statistical Model	U	UNL	UNL	NL	N	N/R	N				
3803 RIVER RD	N/A	N	N U	Jnknown	1994	Age of Home / Statistical Model	U	UNL	UNL	NL	N	N/R	N				
3510 HAZEL LN	N/A	N	N U	Jnknown	1964	Age of Home / Statistical Model	U	UNL	UNL	NL	N	N/R	N				
18614 MICHAEL DR	N/A	N		Jnknown		Age of Home / Statistical Model	U	UNL	UNL	NL	N	N/R	N				
3408 CHAMBORD LN	N/A	N		Jnknown		Age of Home / Statistical Model	U	UNL	UNL	NL 	N	N/R	N 				
3303 HAZEL LN 3201 MAPLE LN	N/A N/A	N		Jnknown Jnknown		Age of Home / Statistical Model Age of Home / Statistical Model	U	UNI	UNL	U NII	N	N/R N/R	N N				
17514 BUTTERNUT RD	N/A	N		Jnknown		Age of Home / Statistical Model	U	UNL	UNL	NL	N	N/R	N				
3418 CHAMBORD LN	N/A	N		Jnknown		Age of Home / Statistical Model	U	UNL	UNL	NL	N	N/R	N				
17316 PEACH GROVE LN	N/A	N	N U	Jnknown	1971	Age of Home / Statistical Model	U	UNL	UNL	NL	N	N/R	N				
3301 HAZEL LN	N/A	N	N U	Jnknown		Age of Home / Statistical Model	U	U	UNL	U	N	N/R	N				
17912 NORMANDY LN	N/A	N		Jnknown		Age of Home / Statistical Model	U	UNL	UNL	NL	N	N/R	N				
17601 CENTRAL PARK AVE	N/A N/A	N		Jnknown		Age of Home / Statistical Model Age of Home / Statistical Model	U	UNL	UNL	NL 	N	N/R N/R	N N				
3206 WOODWORTH PL 17516 BUTTERNUT RD	N/A	N		Jnknown Jnknown		Age of Home / Statistical Model Age of Home / Statistical Model	U II	LINI	UNL	NI	N	N/R	N N				
3203 OAK CT	N/A	N		Jnknown		Age of Home / Statistical Model	U	U	UNL	U	N	N/R	N				
17508 BUTTERNUT RD	N/A	N		Jnknown	1962	Age of Home / Statistical Model	U	UNL	UNL	NL	N	N/R	N				
17900 OLD TRAIL RD	N/A	N	N U	Jnknown	1976	Age of Home / Statistical Model	U	UNL	UNL	NL	N	N/R	N				
3809 CARRINGTON DR	N/A	N	N U	Jnknown		Age of Home / Statistical Model	U	UNL	UNL	NL	N	N/R	N				
17507 BUTTERNUT RD	N/A	N	-	Jnknown		Age of Home / Statistical Model	U	UNL	UNL	NL 	N	N/R	N 				
2611 KNOLLWOOD PL	N/A	N		Jnknown		Age of Home / Statistical Model	U	U	UNL	U	N	N/R	N N				
17111 LINDEN DR 3902 EDGEWATER DR	N/A N/A	N		Jnknown Jnknown		Age of Home / Statistical Model Age of Home / Statistical Model	U	UNL	UNL	NL	N	N/R N/R	N				
3321 MONTMARTE AVE	N/A	N	1	Jnknown		Age of Home / Statistical Model	U	UNL	UNL	NL	N	N/R	N				
2620A TURTLE CREEK DR	N/A	N		Jnknown		Age of Home / Statistical Model	U	U	UNL	U	N	N/R	N				
3203 MAPLE LN	N/A	N	N U	Jnknown	1961	Age of Home / Statistical Model	U	UNL	UNL	NL	N	N/R	N				
3203 WOODWORTH PL	N/A	N		Jnknown		Age of Home / Statistical Model	U	U	UNL	U	N	N/R	N				
3325 MONTMARTE AVE	N/A	N		Jnknown		Age of Home / Statistical Model	U	UNL	UNL	NL	N	N/R	N N				
2618 TURTLE CREEK DR 3213 WOODWORTH PL	N/A N/A	N		Jnknown Jnknown		Age of Home / Statistical Model Age of Home / Statistical Model	II	II	UNL	II	N	N/R N/R	N				
17501 BUTTERNUT RD	N/A	N		Jnknown		Age of Home / Statistical Model Age of Home / Statistical Model	U	UNL	UNL	NL	N	N/R	N				
3427 WOODWORTH PL	N/A	N		Jnknown		Age of Home / Statistical Model	U	UNL	UNL	NL	N	N/R	N				
17123 LINDEN DR	N/A	N	N U	Jnknown		Age of Home / Statistical Model	U	U	UNL	U	N	N/R	N			-	
17512 BUTTERNUT RD	N/A	N	N U	Jnknown	1962	Age of Home / Statistical Model	U	UNL	UNL	NL	N	N/R	N				
3204 MAPLE LN	N/A	N		Jnknown		Age of Home / Statistical Model	U	UNL	UNL	NL	N	N/R	N				
3409 CHAMBORD LN	N/A N/A	N		Jnknown		Age of Home / Statistical Model	U	UNL	UNL	NL	N	N/R	N N				
3602 BRIAR LN 3625 PEACH GROVE LN	N/A N/A	N		Jnknown Jnknown		Age of Home / Statistical Model Age of Home / Statistical Model	II	UNL	UNL	NI	N	N/R N/R	N N				
3314 HAZEL LN	N/A	N		Jnknown		Age of Home / Statistical Model Age of Home / Statistical Model	U	U	UNL	U	N	N/R	N				
2613 KNOLLWOOD PL	N/A	N		Jnknown		Age of Home / Statistical Model	U	UNL	UNL	NL	N	N/R	N				
2615 KNOLLWOOD PL	N/A	N		Jnknown		Age of Home / Statistical Model	U	UNL	UNL	NL	N	N/R	N				
3307 HAZEL LN	N/A	N		Jnknown	1961	Age of Home / Statistical Model	U	UNL	UNL	NL	N	N/R	N				
3412 BIRCHWOOD DR	N/A	N	N U	Jnknown		Age of Home / Statistical Model	U	UNL	UNL	NL	N	N/R	N				
3628 TAMARIND LN	N/A	N		Jnknown		Age of Home / Statistical Model	U	UNL	UNL	NL	N	N/R	N				
3611 RIVER RD	N/A	N	N U	Jnknown	1997	Age of Home / Statistical Model	U	UNL	UNL	NL	N	N/R	N				

Service Address	Lead and Copper Sample site number.	Is this a high-risk Facility or Area?	Service Line Newly You Identified Since Last Submitted Inventory			Source of Information Used for Service Line Identification	Gooseneck/ Pigtail	PWS-Owned Service Line Material	Customer Side Service Line Material	Classification for Entire Serivice Line	Was Galvanized Service Line Material ever downstream of Lead?		Was a Lead Service Line Previously Replaced at this Location?	Date Lead Service Line Replaced	Material of Service Line Replacement	Has the customer refused access to the property?	Date of customer waiver or IDPH notification, if customer refused access to property
2614 TURTLE CREEK DR	N/A	N	N U	Inknown	1960	Age of Home / Statistical Model	U	U	UNL	U	N	N/R	N				
3321 MAPLE LN	N/A	N		Inknown		Age of Home / Statistical Model	U	UNL	UNL	NL	N	N/R	N				
3708 BRIAR LN	N/A	N	N Ui	Inknown	1978	Age of Home / Statistical Model	U	UNL	UNL	NL	N	N/R	N				
3605 LAUREL LN	N/A	N	N U	Inknown	1968	Age of Home / Statistical Model	U	UNL	UNL	NL	N	N/R	N				
17206 CENTRAL PARK AVE	N/A	N	N U	Inknown	1967	Age of Home / Statistical Model	υ	UNL	UNL	NL	N	N/R	N				
17506 BUTTERNUT RD	N/A	Υ	N U	Inknown	1962	Age of Home / Statistical Model	U	UNL	UNL	NL	N	N/R	N				
3810 CARRINGTON DR	N/A	N		Inknown		Age of Home / Statistical Model	U	UNL	UNL	NL	N	N/R	N				
18501 RIVER RD	N/A	N		Inknown		Age of Home / Statistical Model	U	UNL	UNL	NL	N	N/R	N				
17014 MAGNOLIA DR 3614 GLYNWOOD LN	N/A N/A	N		Inknown Inknown		Age of Home / Statistical Model	U	UNL	UNL	NL	N	N/R N/R	N N				
3503 MAPLE LN	N/A	N		Inknown		Age of Home / Statistical Model Age of Home / Statistical Model	11	UNL	UNL	NI	N	N/R	N N				
3900 CARRINGTON DR	N/A	N		Inknown		Age of Home	U	UNL	UNL	NL	N	N/R	N N				
3401 HICKORY LN	N/A	N		Inknown		Age of Home / Statistical Model	U	U	UNL	U	N	N/R	N				
17006 MAGNOLIA DR	N/A	N	N U	Inknown		Age of Home / Statistical Model	U	UNL	UNL	NL	N	N/R	N				
3717 BRIAR LN	N/A	N	N Ui	Inknown	1978	Age of Home / Statistical Model	U	UNL	UNL	NL	N	N/R	N				
17206 ELM DR	N/A	N	N U	Inknown	1962	Age of Home / Statistical Model	U	UNL	UNL	NL	N	N/R	N				
17009 MAGNOLIA DR	N/A	N	N U	Inknown	1969	Age of Home / Statistical Model	U	UNL	UNL	NL	N	N/R	N				
17108 MAGNOLIA DR	N/A	N	N U	Inknown	1968	Age of Home / Statistical Model	U	UNL	UNL	NL	N	N/R	N				
17011 MAGNOLIA DR	N/A	N	N U	Inknown	1969	Age of Home / Statistical Model	U	UNL	UNL	NL	N	N/R	N				
3509 CHESTNUT DR	N/A	N		Inknown		Age of Home / Statistical Model	U	UNL	UNL	NL	N	N/R	N				
17004 MAGNOLIA DR	N/A	N		Inknown		Age of Home / Statistical Model	U 	UNL	UNL	NL	N 	N/R	N				
17203 SPRINGTIDE LN	N/A N/A	N		Inknown		Age of Home / Statistical Model	U 	UNL	UNL	NL	N 	N/R	N N				
18618 AUGUSTA LN 3205 BIRCHWOOD DR	N/A N/A	N		Inknown Inknown		Age of Home / Statistical Model Age of Home / Statistical Model	U	UNL	UNL	NL	N	N/R N/R	N N				
17111 MAGNOLIA DR	N/A	N		Inknown		Age of Home / Statistical Model Age of Home / Statistical Model	11	UNL	UNL	NI	N	N/R	N N				
3003 BUTTONWOOD WALK	N/A	N		Inknown		Age of Home / Statistical Model	U	UNL	UNL	NL	N	N/R	N				
17104 ELM DR	N/A	N		Inknown		Age of Home / Statistical Model	U	UNL	UNL	NL	N	N/R	N				
3708 GLYNWOOD LN	N/A	N	N U	Inknown		Age of Home / Statistical Model	U	UNL	UNL	NL	N	N/R	N				
3711 RIVER RD	N/A	N	N U	Inknown	1995	Age of Home / Statistical Model	U	UNL	UNL	NL	N	N/R	N				
3004 BUTTONWOOD WALK	N/A	N	N U	Inknown	1969	Age of Home / Statistical Model	U	UNL	UNL	NL	N	N/R	N				
3524 MAPLE LN	N/A	N	N U	Inknown	1963	Age of Home / Statistical Model	U	UNL	UNL	NL	N	N/R	N				
3203 BIRCHWOOD DR	N/A	N	N U	Inknown		Age of Home / Statistical Model	U	UNL	UNL	NL	N	N/R	N				
16920 CENTRAL PARK AVE	N/A	N		Inknown		Age of Home / Statistical Model	U	UNL	UNL	NL	N	N/R	N				
3807 RIVER RD	N/A	N		Inknown		Age of Home / Statistical Model	U 	UNL	UNL	NL 	N 	N/R	N 				
3515 CHESTNUT DR	N/A N/A	N		Inknown		Age of Home / Statistical Model Age of Home / Statistical Model	U	UNL	UNL	NL	N	N/R N/R	N N				
17707 PEBBLEWOOD LN 3607 LAUREL LN	N/A	N		Inknown Inknown		Age of Home / Statistical Model Age of Home / Statistical Model	11	LINI	UNL	NI.	N N	N/R	N N				
3805 RIVER RD	N/A	N		Inknown		Age of Home / Statistical Model	U	UNL	UNL	NL	N	N/R	N				
3510 LAUREL LN	N/A	N		Inknown		Age of Home / Statistical Model	U	UNL	UNL	NL	N	N/R	N				
2913 GREENWOOD RD	N/A	N	N U	Inknown	1971	Age of Home / Statistical Model	U	UNL	UNL	NL	N	N/R	N				
3013 GREENWOOD RD	N/A	N	N Ui	Inknown	1971	Age of Home / Statistical Model	U	UNL	UNL	NL	N	N/R	N				
17209 CENTRAL PARK AVE	N/A	N	N U	Inknown	1966	Age of Home / Statistical Model	U	UNL	UNL	NL	N	N/R	N				
2911 BUTTONWOOD WALK	N/A	N	N U	Inknown	1969	Age of Home / Statistical Model	U	UNL	UNL	NL	N	N/R	N				
17101 LOCUST DR	N/A	N	N U	Inknown		Age of Home / Statistical Model	U	UNL	UNL	NL	N	N/R	N				
3811 RIVER RD	N/A	N		Inknown		Age of Home / Statistical Model	U	UNL	UNL	NL	N	N/R	N				
17503 DANIELLE CT	N/A	N		Inknown		Age of Home / Statistical Model	U	UNL	UNL	NL	N 	N/R	N				
3625 GLYNWOOD LN	N/A	N		Inknown		Age of Home / Statistical Model	U	UNL	UNL	NL	N	N/R	N N				
3411 LAUREL LN 17109 ELM DR	N/A N/A	N		Inknown Inknown		Age of Home / Statistical Model	U II	UNL	UNL	NI	N	N/R N/R	N N				
17109 ELM DR 2914 BUTTONWOOD WALK	N/A N/A	N		Inknown		Age of Home / Statistical Model Age of Home / Statistical Model	II .	UNL	UNL	NI	N	N/R N/R	N				
3521 W 175TH ST	N/A	N		Inknown		Age of Home / Statistical Model	U	UNL	UNL	NL	N	N/R	N				
3304 MAPLE LN	N/A	N		Inknown		Age of Home / Statistical Model	U	UNL	UNL	NL	N	N/R	N				
17811 PEBBLEWOOD LN	N/A	N		Inknown		Age of Home / Statistical Model	U	UNL	UNL	NL	N	N/R	N				
17815 OAKWOOD DR	N/A	N	N U	Inknown	1970	Age of Home / Statistical Model	U	UNL	UNL	NL	N	N/R	N				
3600 BIRCHWOOD DR	N/A	N	N U	Inknown	1970	Age of Home / Statistical Model	U	UNL	UNL	NL	N	N/R	N				
3315 TULIP DR	N/A	N	N U	Inknown	1965	Age of Home / Statistical Model	U	UNL	UNL	NL	N	N/R	N				
17101 ELM DR	N/A	N	N U	Inknown		Age of Home / Statistical Model	U	UNL	UNL	NL	N	N/R	N				
2904 BUTTONWOOD WALK	N/A	N		Inknown		Age of Home / Statistical Model	U	UNL	UNL	NL	N	N/R	N				
3319 MAPLE LN	N/A	N		Inknown		Age of Home / Statistical Model	U	UNL	UNL	NL	N	N/R	N				
16920 MAGNOLIA DR	N/A	N		Inknown		Age of Home / Statistical Model	U	UNL	UNL	NL	N 	N/R	N				
17112 LINDEN DR	N/A	N		Inknown		Age of Home / Statistical Model	U	UNL	UNL	NL	N N	N/R	N N				
17807 OAKWOOD DR	N/A N/A	N		Inknown		Age of Home / Statistical Model Age of Home / Statistical Model	U II	UNL	UNL	NI	N	N/R N/R	N N				
3326 LAUREL LN	IN/A	IN	IN U	Inknown	1964	Age of Home / Statistical Model	Įυ	UNL	UNL	INL	IN	N/K	IN				<u> </u>

Service Address	Lead and Copper Sample site	is this a nigh-risk			Year Customer Side Service Line	Source of Information Used for Service Line	Gooseneck/	PWS-Owned Service	Customer Side Service Line	Classification for Entire Serivice	Was Galvanized Service Line Material		Was a Lead Service Line Previously Replaced at	Date Lead Service Line	Material of Service Line	Has the customer refused access to the	Date of customer waiver or IDPH notification, if
Service Address	number.	Facility or Area?	Submitted Inventory	Installed	was Installed	Identification	Pigtail	Line Material	Material	Line	ever downstream of Lead?	Service Line	this Location?	Replaced	Replacement	property?	customer refused access to property
											2000.						
3310 TULIP DR	N/A	N 1	N	Unknown		Age of Home / Statistical Model	U	UNL	UNL	NL	N	N/R N/R	N .				
3000 GREENWOOD RD 17703 DOGWOOD LN	N/A N/A	N I	N N	Unknown		Age of Home / Statistical Model Age of Home / Statistical Model	U II	LINI	UNL	NI NI	N	N/R	N				
17001 CENTRAL PARK AVE	N/A	N I	N	Unknown		Age of Home / Statistical Model	U	UNL	UNL	NL	N	N/R	N				
17119 LINDEN DR	N/A	1 N	N	Unknown	1969	Age of Home / Statistical Model	U	UNL	UNL	NL	N	N/R	N				
3406 LAUREL LN	N/A	N 1	N	Unknown		Age of Home / Statistical Model	U	UNL	UNL	NL	N	N/R	N				
17717 GRANDVIEW DR	N/A	N I	N	Unknown		Age of Home / Statistical Model	U	UNL	UNL	NL	N	N/R	N				
17013 MAGNOLIA DR 3302 MAPLE LN	N/A N/A	N I	N N	Unknown		Age of Home / Statistical Model Age of Home / Statistical Model	U	UNL	UNL	NL	N	N/R N/R	N				
3604 BRIAR LN	N/A	N I	N .	Unknown		Age of Home / Statistical Model	U	UNL	UNL	NL	N	N/R	N				
3317 MAPLE LN	N/A	N I	N	Unknown		Age of Home / Statistical Model	U	UNL	UNL	NL	N	N/R	N				
3602 LAUREL LN	N/A	N I	N	Unknown	1968	Age of Home / Statistical Model	U	UNL	UNL	NL	N	N/R	N				
3403 HICKORY LN	N/A	N I	N	Unknown		Age of Home / Statistical Model	U	U	UNL	U	N	N/R	N				
17609 SURREY LN	N/A N/A	N I	N N	Unknown		Age of Home / Statistical Model Age of Home / Statistical Model	U	UNL	UNL	NL	N	N/R N/R	N				
17625 STONEBRIDGE DR 17615 STONEBRIDGE DR	N/A N/A	N I	N N	Unknown		Age of Home / Statistical Model	U U	LINI	UNL	NI NI	N N	N/R	N N				
17628 STONEBRIDGE DR	N/A	N	N	Unknown		Age of Home / Statistical Model	U	UNL	UNL	NL	N	N/R	N				
3003 SURREY LN	N/A	N	N	Unknown	1994	Age of Home / Statistical Model	U	UNL	UNL	NL	N	N/R	N				
17511 STONEBRIDGE DR	N/A	N I	N	Unknown	1971	Age of Home / Statistical Model	U	UNL	UNL	NL	N	N/R	N				
17617 STONEBRIDGE DR	N/A	N I	N 	Unknown		Age of Home / Statistical Model	U 	UNL	UNL	NL 	N	N/R	N				
17616 STONEBRIDGE DR 17706 STONEBRIDGE DR	N/A N/A	N I	N N	Unknown		Age of Home / Statistical Model Age of Home / Statistical Model	U	UNL	UNL	NL	N	N/R N/R	N				
17704 STONEBRIDGE DR	N/A	N I	N .	Unknown		Age of Home / Statistical Model	U	UNI	UNL	NI.	N	N/R	N				
17710 RIDGEWOOD DR	N/A	N I	N	Unknown		Age of Home / Statistical Model	U	UNL	UNL	NL	N	N/R	N				
17618 STONEBRIDGE DR	N/A	N I	N	Unknown	1971	Age of Home / Statistical Model	U	UNL	UNL	NL	N	N/R	N				
17510 STONEBRIDGE DR	N/A	N I	N	Unknown	1971	Age of Home / Statistical Model	U	UNL	UNL	NL	N	N/R	N				
17635 STONEBRIDGE DR	N/A	N I	N	Unknown		Age of Home / Statistical Model	U	UNL	UNL	NL	N	N/R	N				
17610 STONEBRIDGE DR 17623 STONEBRIDGE DR	N/A N/A	N I	N N	Unknown		Age of Home / Statistical Model Age of Home / Statistical Model	U	UNL	UNL	NL NI	N	N/R N/R	N				
17629 STONEBRIDGE DR	N/A	N I	N	Unknown		Age of Home / Statistical Model	U	UNL	UNL	NL	N	N/R	N				
17717 STONEBRIDGE DR	N/A	N I	N	Unknown		Age of Home / Statistical Model	U	UNL	UNL	NL	N	N/R	N				
17637 STONEBRIDGE DR	N/A	N 1	N	Unknown	1971	Age of Home / Statistical Model	U	UNL	UNL	NL	N	N/R	N				
17708 STONEBRIDGE DR	N/A	N I	N	Unknown		Age of Home / Statistical Model	U	UNL	UNL	NL	N	N/R	N				
18417 CARRINGTON CT	N/A	N I	N	Unknown		Age of Home	U	UNL	UNL	NL	N	N/R	N				
3713 RIVER RD 3608 BRIAR LN	N/A N/A	N I	N N	Unknown Unknown		Age of Home / Statistical Model Age of Home / Statistical Model	U	UNL	UNL	NL NI	N	N/R N/R	N				
18604 MICHAEL DR	N/A	N I	N	Unknown		Age of Home / Statistical Model	U	UNL	UNL	NL	N	N/R	N				
3612 BRIAR LN	N/A	N I	N	Unknown	1979	Age of Home / Statistical Model	U	UNL	UNL	NL	N	N/R	N				
14 CARRINGTON CT	N/A	N I	N	Unknown	2001	Age of Home / Statistical Model	U	UNL	UNL	NL	N	N/R	N				
18602 MICHAEL DR	N/A	N 1	N	Unknown		Age of Home / Statistical Model	U	UNL	UNL	NL	N	N/R	N				
17601 SURREY LN	N/A	N 1	N	Unknown		Age of Home / Statistical Model	U	UNL	UNL	NL	N 	N/R	N				
3300 CHARLEMAGNE AVE 17613 ARLINGTON LN	N/A N/A	N I	N .	Unknown		Age of Home / Statistical Model Age of Home / Statistical Model	II.	UNL	UNL	NI NI	N N	N/R N/R	N N				
18457 STONECREEK DR	N/A	N I	N	Unknown		Age of Home	U	UNL	UNL	NL	N	N/R	N				
18411 STONECREEK DR	N/A	N I	N	Unknown		Age of Home	U	UNL	UNL	NL	N	N/R	N				
3610 BRIAR LN	N/A	N I	N	Unknown		Age of Home / Statistical Model	U	UNL	UNL	NL	N	N/R	N				
3611 BRIAR LN	N/A	N I	N	Unknown		Age of Home / Statistical Model	U	UNL	UNL	NL	N	N/R	N				
3714 RIVER RD 3702 BRIAR LN	N/A N/A	N I	N N	Unknown		Age of Home / Statistical Model Age of Home / Statistical Model	U	UNL	UNL	NL NI	N	N/R N/R	N				
3710 BRIAR LN	N/A	N I	N N	Unknown		Age of Home / Statistical Model	IJ	UNL	UNL	NI.	N	N/R	N				
3613 BRIAR LN	N/A	N I	N	Unknown		Age of Home / Statistical Model	U	UNL	UNL	NL	N	N/R	N				
3705 BRIAR LN	N/A	N I	N	Unknown		Age of Home / Statistical Model	U	UNL	UNL	NL	N	N/R	N				
18606 MICHAEL DR	N/A	N I	N	Unknown		Age of Home / Statistical Model	U	UNL	UNL	NL	N	N/R	N				
3700 BRIAR LN	N/A	N I	N	Unknown		Age of Home / Statistical Model	U	UNL	UNL	NL	N	N/R	N				
12 CARRINGTON CT 18600 MICHAEL DR	N/A N/A	N ,	N	Unknown Unknown		Age of Home / Statistical Model Age of Home / Statistical Model	II	UNL	UNL	NI	N	N/R N/R	N				
30 CARRINGTON CT	N/A	N I	N	Unknown		Age of Home / Statistical Model	U	UNL	UNL	NL	N	N/R	N				
18501 INDIE CT	N/A	N I	N	Unknown		Age of Home / Statistical Model	U	UNL	UNL	NL	N	N/R	N				
18612 MICHAEL DR	N/A	N I	N	Unknown	1995	Age of Home / Statistical Model	U	UNL	UNL	NL	N	N/R	N				
18620 AUGUSTA LN	N/A	N I	N	Unknown		Age of Home / Statistical Model	U	UNL	UNL	NL	N	N/R	N				
24 CARRINGTON CT	N/A	N I	N	Unknown		Age of Home / Statistical Model	U	UNL	UNL	NL	N	N/R	N				
3900 EDGEWATER DR 8 CARRINGTON CT	N/A N/A	N I	N .	Unknown Unknown		Age of Home / Statistical Model Age of Home / Statistical Model	II .	UNL	UNL	NI	N N	N/R N/R	N N				
O CARRINGTON CT	IV/ A	I.A.	IV.	OTIKITOWIT	2001	nge of notife / statistical Model	U	OINL	UNL	INL	IV	IV/ IV	IV				

Service Address	Lead and Copper Sample site number.	Is this a high-risk Facility or Area?	Service Line Newly Ye Identified Since Last S Submitted Inventory			Source of Information Used for Service Line Identification	Gooseneck/ Pigtail	PWS-Owned Service Line Material	Customer Side Service Line Material	Classification for Entire Serivice Line	Was Galvanized Service Line Material ever downstream of Lead?		Was a Lead Service Line Previously Replaced at this Location?	Date Lead Service Line Replaced	Material of Service Line Replacement	Has the customer refused access to the property?	Date of customer waiver or IDPH notification, if customer refused access to property
3615 BRIAR LN	N/A	N	N Ur	nknown	1978	Age of Home / Statistical Model	U	UNL	UNL	NL	N	N/R	N				
17009 PINE CT	N/A	N	N Ur	nknown	1965	Age of Home / Statistical Model	U	UNL	UNL	NL	N	N/R	N				
3507 CHESTNUT DR	N/A	N	N Ur	nknown	1970	Age of Home / Statistical Model	U	UNL	UNL	NL	N	N/R	N				
3811 CARRINGTON DR	N/A	N	N Ur	nknown	2000	Age of Home / Statistical Model	U	UNL	UNL	NL	N	N/R	N				
3311 BIRCHWOOD DR	N/A	N		nknown		Age of Home / Statistical Model	U	UNL	UNL	NL	N	N/R	N				
3416 BIRCHWOOD DR	N/A	N		nknown		Age of Home / Statistical Model	U	UNL	UNL	NL	N	N/R	N				
3415 MAPLE LN	N/A	N		nknown		Age of Home / Statistical Model	U 	UNL	UNL	NL	N 	N/R	N				
17011 LOCUST DR 3709 RIVER RD	N/A N/A	N		nknown		Age of Home / Statistical Model	U 	UNL	UNL	NL	N 	N/R N/R	N N				
18431 STONECREEK DR	N/A	N		nknown		Age of Home / Statistical Model Age of Home	11	LINI	UNL	NI	N	N/R	N N				
3410 LAUREL LN	N/A	N		nknown		Age of Home / Statistical Model	U	UNL	UNL	NL	N	N/R	N .				
3317 CHESTNUT CT	N/A	N		nknown		Age of Home / Statistical Model	U	UNL	UNL	NL	N	N/R	N				
3813 CARRINGTON DR	N/A	N		nknown	1998	Age of Home / Statistical Model	U	UNL	UNL	NL	N	N/R	N				
3417 BIRCHWOOD DR	N/A	N	N Ur	nknown	1971	Age of Home / Statistical Model	U	UNL	UNL	NL	N	N/R	N				
18409 STONECREEK DR	N/A	N	N Ur	nknown	1998	Age of Home	U	UNL	UNL	NL	N	N/R	N				
17615 GRANDVIEW DR	N/A	N	N Ur	nknown	1961	Age of Home / Statistical Model	U	UNL	UNL	NL	N	N/R	N				
18102 CHARLEMAGNE AVE	N/A	N	N Ur	nknown		Age of Home / Statistical Model	U	UNL	UNL	NL	N	N/R	N				
18429 STONECREEK DR	N/A	N		nknown		Age of Home	U	UNL	UNL	NL	N	N/R	N				
2809 KNOLLWOOD PL	N/A	N		nknown		Age of Home / Statistical Model	U	U	UNL	U	N	N/R	N				
2705 TURTLE CREEK DR	N/A	N		nknown		Age of Home / Statistical Model	U 	U	UNL	U	N 	N/R	N N				
2718 KNOLLWOOD PL 17618 GRANDVIEW DR	N/A N/A	N		nknown		Age of Home / Statistical Model Age of Home / Statistical Model	U	UNL	UNL	NL	N	N/R N/R	N N				
3402 CANNES CT	N/A	N		nknown		Age of Home / Statistical Model	11	LINI	UNL	NI	N	N/R	N N				
3308 CHARLEMAGNE AVE	N/A	N		nknown		Age of Home / Statistical Model	U	LINI	UNL	NI	N	N/R	N				
2700 TURTLE CREEK DR	N/A	N		nknown		Age of Home / Statistical Model	U	U	UNL	U	N	N/R	N .				
18117 CHARLEMAGNE AVE	N/A	N	N Ur	nknown	1974	Age of Home / Statistical Model	U	UNL	UNL	NL	N	N/R	N				
3711 BRIAR LN	N/A	N	N Ur	nknown	1980	Age of Home / Statistical Model	U	UNL	UNL	NL	N	N/R	N				
2705 KNOLLWOOD PL	N/A	N	N Ur	nknown	1960	Age of Home / Statistical Model	U	U	UNL	U	N	N/R	N				
2703 TURTLE CREEK DR	N/A	N	N Ur	nknown	1960	Age of Home / Statistical Model	U	U	UNL	U	N	N/R	N				
3501 FOUNTAINEBLEAU DR	N/A	N	N Ur	nknown	1974	Age of Home / Statistical Model	U	UNL	UNL	NL	N	N/R	N				
17607 STONEBRIDGE DR	N/A	N	N Ur	nknown		Age of Home / Statistical Model	U	UNL	UNL	NL	N	N/R	N				
18007 CHANTILLY LN	N/A	N		nknown		Age of Home / Statistical Model	U	UNL	UNL	NL	N	N/R	N				
17819 STONEBRIDGE DR	N/A	N		nknown		Age of Home / Statistical Model	U 	UNL	UNL	NL	N 	N/R	N				
3509 FOUNTAINEBLEAU DR 17620 GRANDVIEW DR	N/A N/A	N		nknown		Age of Home / Statistical Model	U 	UNL	UNL	NL	N 	N/R N/R	N N				
17620 GRANDVIEW DR 17614 OAKWOOD DR	N/A	N		nknown		Age of Home / Statistical Model Age of Home / Statistical Model	11	UNL	UNL	NL	N	N/R	N N				
17602 OAKWOOD DR	N/A	N		nknown		Age of Home / Statistical Model	IJ	UNL	UNL	NL	N	N/R	N N				
2710 LARKSPUR LN	N/A	N		nknown		Age of Home / Statistical Model	U	U	UNL	U	N	N/R	N				
3212 CHARLEMAGNE AVE	N/A	N	N Ur	nknown		Age of Home / Statistical Model	U	UNL	UNL	NL	N	N/R	N				
17717 DOGWOOD LN	N/A	N	N Ur	nknown	1964	Age of Home / Statistical Model	U	UNL	UNL	NL	N	N/R	N				
3709 BRIAR LN	N/A	N	N Ur	nknown	1979	Age of Home / Statistical Model	U	UNL	UNL	NL	N	N/R	N				
17823 STONEBRIDGE DR	N/A	N	N Ur	nknown	1971	Age of Home / Statistical Model	U	UNL	UNL	NL	N	N/R	N				
17800 RIDGEWOOD DR	N/A	N	N Ur	nknown		Age of Home / Statistical Model	U	UNL	UNL	NL	N	N/R	N				
2707 LARKSPUR LN	N/A	N		nknown		Age of Home / Statistical Model	U	U	UNL	U	N	N/R	N				
17811 GRANDVIEW DR	N/A	N		nknown		Age of Home / Statistical Model	U	UNL	UNL	NL	N	N/R	N				
3324 MONTMARTE AVE	N/A	N		nknown		Age of Home / Statistical Model	U	UNL	UNL	NL	N	N/R	N				
17701 DOGWOOD LN	N/A	N		nknown		Age of Home / Statistical Model	U	UNL	UNL	INL	N N	N/R	N N				
18006 CHANTILLY LN 17620 OAKWOOD DR	N/A N/A	N		nknown		Age of Home / Statistical Model Age of Home / Statistical Model	U II	LINI	UNL	NI	N	N/R N/R	N N				
3310 CHARLEMAGNE AVE	N/A N/A	N		nknown		Age of Home / Statistical Model Age of Home / Statistical Model	II .	UNL	UNL	NI	N	N/R	N				
17813 STONEBRIDGE DR	N/A	N		nknown		Age of Home / Statistical Model	U	UNL	UNL	NL	N	N/R	N				
18110 CHARLEMAGNE AVE	N/A	N		nknown		Age of Home / Statistical Model	U	UNL	UNL	NL	N	N/R	N				
2718 LARKSPUR LN	N/A	N		nknown		Age of Home / Statistical Model	U	U	UNL	U	N	N/R	N				
17723 STONEBRIDGE DR	N/A	N	N Ur	nknown	1971	Age of Home / Statistical Model	U	UNL	UNL	NL	N	N/R	N				
17611 STONEBRIDGE DR	N/A	N	N Ur	nknown	1971	Age of Home / Statistical Model	U	UNL	UNL	NL	N	N/R	N				
3807 CARRINGTON DR	N/A	N	N Ur	nknown	1999	Age of Home / Statistical Model	U	UNL	UNL	NL	N	N/R	N				
17817 STONEBRIDGE DR	N/A	N	N Ur	nknown		Age of Home / Statistical Model	U	UNL	UNL	NL	N	N/R	N				
18103 ORLEANS DR	N/A	N		nknown		Age of Home / Statistical Model	U	UNL	UNL	NL	N	N/R	N				
2807 CHERRYWOOD LN	N/A	N		nknown		Age of Home / Statistical Model	U	UNL	UNL	NL	N	N/R	N				
16909 HOLMES AVE	N/A	N		nknown		Existing Records	U	C	С	NL	N 	N/R	N				
16901 HOLMES AVE	N/A	N		nknown		Existing Records	U	С	C	NL	N N	N/R	N N				
16913 HOLMES AVE	N/A	N		nknown		Existing Records	U	LIMI	C	NL	N	N/R	N				
3504 WOODWORTH PL	N/A	IN	JIN Ur	nknown	1962	Age of Home / Notified by Customer	Įυ	UNL	L	INL	IN	N/R	IN				

Service Address	Lead and Copper Sample site	Is this a high-risk	Service Line Newly Identified Since Last			Source of Information Used for Service Line	Gooseneck/	PWS-Owned Service	Customer Side Service Line	Classification for Entire Serivice	Was Galvanized Service Line Material		Was a Lead Service Line Previously Replaced at	Date Lead Service Line	Material of Service Line	Has the customer refused access to the	Date of customer waiver or IDPH notification, if
Service Address	number.	Facility or Area?	Submitted Inventory	Installed	was Installed	Identification	Pigtail	Line Material	Material	Line	ever downstream of Lead?	Service Line	this Location?	Replaced	Replacement	property?	customer refused access to property
3518 CHESTNUT DR 3318 HAZEL LN	N/A N/A	N		Unknown Unknown		Age of Home / Notified by Customer Age of Home / Notified by Customer	U	UNL	С	NL	N N	N/R N/R	N N				
3415 HAZEL LIN	N/A	N		Unknown		Age of Home / Notified by Customer	U	UNL	С	NI.	N	N/R	N N				
3411 CHESTNUT DR	N/A	N		Unknown		Age of Home / Notified by Customer	U	UNL	С	NL	N	N/R	N				
16929 HOLMES AVE	N/A	N	N L	Unknown	1977	Existing Records	U	С	С	NL	N	N/R	N				
16921 HOLMES AVE	N/A	N	N (Unknown	1968	Existing Records	U	С	С	NL	N	N/R	N				
17001 KEDZIE AVE	N/A	N		Unknown		Existing Records	U	L	L	L	N	4/30/2024	N				
3141 W 170TH ST	N/A	N		Unknown		Existing Records	U 	L	L		N 	4/30/2024	N				
3135 W 170TH ST 17008 ELM DR	N/A N/A	N		Unknown Unknown		Existing Records Age of Home / Statistical Model	11	LINI	L	L	N N	4/30/2024 4/30/2024	N N				
17500 KEDZIE AVE	N/A	N		Unknown		Age of Home / Statistical Model	U	UNL	L	L	N	4/30/2024	N				
3301 TULIP DR	N/A	N		Unknown		Age of Home / Statistical Model	U	UNL	L	L	N	4/30/2024	N				
3412 W 183RD ST	N/A	N	N L	Unknown	1989	Age of Home / Statistical Model	U	UNL	L	L	N	4/30/2024	N				
3301 BIRCHWOOD DR	N/A	N	N (Unknown	1965	Age of Home / Statistical Model	U	UNL	L	L	N	4/30/2024	N				
3441 GOLFVIEW DR	N/A	N		Unknown		Age of Home / Statistical Model	U	UNL	L	L	N	4/30/2024	N				
17400 KEDZIE AVE	N/A	N		Unknown	Unknown	<null> / Statistical Model</null>	U	U	L	L	N	4/30/2024	N				
17003 ALBANY AVE	N/A N/A	N				<null> / Statistical Model <null> / Statistical Model</null></null>	U	U	L	L	N	4/30/2024 4/30/2024	N N				
17005 ALBANY AVE 3225 W 167TH ST	N/A N/A	N		Unknown Unknown	Unknown 1998	<null> / Statistical Model Age of Home / Statistical Model</null>	U .	UNL	L	L	N	4/30/2024	N				
17001 ALBANY AVE	N/A	N			Unknown	<null> / Statistical Model</null>	U	U	L	L	N	4/30/2024	N N				
3111 W 167TH ST	N/A	N		Unknown		Age of Home / Statistical Model	U	UNL	L	L	N	4/30/2024	N				
17310 KEDZIE AVE	N/A	N	N L	Unknown	1974	Age of Home / Statistical Model	U	UNL	L	L	N	4/30/2024	N				
3300 W 177TH ST	N/A	N	N L	Unknown	Unknown	<null> / Statistical Model</null>	U	U	L	L	N	4/30/2024	N				
3417 GOLFVIEW DR	N/A	N	N L	Unknown	1976	Age of Home / Statistical Model	U	UNL	L	L	N	4/30/2024	N				
3431 GOLFVIEW DR	N/A	N		Unknown		Age of Home / Statistical Model	U	UNL	L	L	N	4/30/2024	N				
3405 GOLFVIEW DR	N/A	N		Unknown		Age of Home / Statistical Model	U 	UNL	L	<u>L</u>	N	4/30/2024	N				
17121 LINDEN DR 16920 KEDZIE AVE	N/A N/A	N		Unknown Unknown		Age of Home / Statistical Model Age of Home / Statistical Model	U	U	L	L	N	4/30/2024 4/30/2024	N N				
3420 LAUREL LN	N/A	v				<null> / Statistical Model</null>	П	II .	ı	L	N	4/30/2024	N N				
17559 KEDZIE AVE	N/A	N		Unknown		Age of Home / Statistical Model	U	UNL	L	L	N	4/30/2024	N .				
18031 VERSAILLES LN	N/A	N	N U	Unknown		Age of Home / Statistical Model	U	UNL	L	L	N	4/30/2024	N				
17533 KEDZIE AVE	N/A	N	N L	Unknown	1975	Age of Home / Statistical Model	U	UNL	L	L	N	4/30/2024	N				
3010 W 171ST ST	N/A	N	N L	Unknown	Unknown	<null> / Statistical Model</null>	U	U	L	L	N	4/30/2024	N				
3008 W 171ST ST	N/A	N				<null> / Statistical Model</null>	U	U	L	L	N	4/30/2024	N				
3012 W 171ST ST	N/A	N		Unknown	Unknown	<null> / Statistical Model</null>	U	U	L	L	N	4/30/2024	N				
17100 DIXIE HWY	N/A N/A	N	1	Unknown Unknown		Age of Home / Statistical Model	U	UNL	L	L	N	4/30/2024 4/30/2024	N N				
17302 KEDZIE AVE 17308 KEDZIE AVE	N/A	N		Unknown		Age of Home / Statistical Model Age of Home / Statistical Model	IJ	LINI	ı	L	N	4/30/2024	N N				
16701 KEDZIE AVE	N/A	N		Unknown		Age of Home / Statistical Model	U	UNL	L	L	N	4/30/2024	N				
3001 W 167TH ST	N/A	N		Unknown		Age of Home / Statistical Model	U	UNL	L	L	N	4/30/2024	N				
3021 W 167TH ST	N/A	N		Unknown		Age of Home / Statistical Model	U	UNL	L	L	N	4/30/2024	N				
3115 W 167TH ST	N/A	N	N L	Unknown	1973	Age of Home / Statistical Model	U	UNL	L	L	N	4/30/2024	N				
17508 CARRIAGEWAY DR	N/A	N	N L	Unknown		Age of Home / Statistical Model	U	UNL	L	L	N	4/30/2024	N				
17304 KEDZIE AVE	N/A	N		Unknown		Age of Home / Statistical Model	U	UNL	L	L	N	4/30/2024	N				
17312 KEDZIE AVE	N/A	N		Unknown		Age of Home / Statistical Model	U	UNL	L	L	N	4/30/2024	N				
17070 CALIFORNIA AVE 17065 CALIFORNIA AVE	N/A N/A	N		Unknown Unknown	Unknown Unknown	<null> / Statistical Model <null> / Statistical Model</null></null>	II .	U U	L	L	N	4/30/2024 4/30/2024	N N				
17306 KEDZIE AVE	N/A N/A	N		Unknown		Age of Home / Statistical Model	U	UNL	L	L	N	4/30/2024	N				
17059 CALIFORNIA AVE	N/A	N			Unknown	<null> / Statistical Model</null>	U	U	L	L	N	4/30/2024	N				
17201 SPRINGTIDE LN	N/A	N		Unknown		Age of Home / Statistical Model	U	UNL	L	L	N	4/30/2024	N				
3606 GLYNWOOD LN	N/A	N	N L	Unknown	1971	Age of Home / Statistical Model	U	UNL	L	L	N	4/30/2024	N				
3412 WOODWORTH PL	N/A	N	N L	Unknown	1962	Age of Home / Statistical Model	U	UNL	L	L	N	4/30/2024	N				
16702 KEDZIE AVE	N/A	N		Unknown		Age of Home / Statistical Model	U	UNL	L	L	N	4/30/2024	N				
3600 PEACH GROVE LN	N/A	Y		Unknown		Age of Home / Statistical Model	U	UNL	L	L	N	4/30/2024	N N				
3305 WOODWORTH PL	N/A N/A	N		Unknown		Age of Home / Statistical Model	U II	LINI	L	L	N	4/30/2024 4/30/2024	N N				
3515 WOODWORTH PL 3319 TULIP DR	N/A N/A	N		Unknown Unknown		Age of Home / Statistical Model <null> / Statistical Model</null>	U .	U	L	L	N	4/30/2024	N				
3323 W 173RD ST	N/A	N		Unknown		Age of Home / Statistical Model	U	U	L	L	N	4/30/2024	N N				
3529 MARSEILLE LN	N/A	N		Unknown		Age of Home / Statistical Model	U	UNL	L	L	N	4/30/2024	N				
17011 ALBANY AVE	N/A	N		Unknown	Unknown	<null> / Statistical Model</null>	U	U	L	L	N	4/30/2024	N				
18201 FOUNTAINEBLEAU DR	N/A	N	N L	Unknown	1976	Age of Home / Statistical Model	U	UNL	L	L	N	4/30/2024	N				
3528 MARSEILLE LN	N/A	N		Unknown		Age of Home / Statistical Model	U	UNL	L	L	N	4/30/2024	N				
3402 HICKORY LN	N/A	N	N L	Unknown	1960	Age of Home / Statistical Model	U	U	L	L	N	4/30/2024	N				

											Was Galvanized						
Service Address	Lead and Copper Sample site number.	Is this a high-risk Facility or Area?		Year PWS-Owned Service Line was Installed	Year Customer Side Service Line was Installed	Source of Information Used for Service Line Identification	Gooseneck/ Pigtail	PWS-Owned Service Line Material	Customer Side Service Line Material	Classification for Entire Serivice Line	Service Line Material ever downstream of Lead?		Was a Lead Service Line Previously Replaced at this Location?	Date Lead Service Line Replaced	Material of Service Line Replacement	Has the customer refused access to the property?	Date of customer waiver or IDPH notification, if customer refused access to property
											Leau:						
17009 ALBANY AVE	N/A	N	N	Unknown	Unknown	<null> / Statistical Model</null>	U 	U	<u>L</u>	L	N 	4/30/2024	N				
17213 SPRINGTIDE LN	N/A	N	N N	Unknown		Age of Home / Statistical Model	U 	UNL	L	L	N	4/30/2024	N				
3425 WOODWORTH PL 3313 W 173RD ST	N/A N/A	N	N N	Unknown Unknown		Age of Home / Statistical Model Age of Home / Statistical Model	П	UNL	L	L	N	4/30/2024 4/30/2024	N				
3014 W 171ST ST	N/A	N	N	Unknown	Unknown	<null> / Statistical Model</null>	U	U	L	L	N	4/30/2024	N				
17540 KEDZIE AVE	N/A	N	N	Unknown		Age of Home / Statistical Model	U	UNL	L	L	N	4/30/2024	N				
18203 FOUNTAINEBLEAU DR	N/A	N	N	Unknown	1976	Age of Home / Statistical Model	U	UNL	L	L	N	4/30/2024	N				
3531 MARSEILLE LN	N/A	N	N	Unknown	1978	Age of Home / Statistical Model	U	UNL	L	L	N	4/30/2024	N				
3505 WOODWORTH PL	N/A	N	N	Unknown	1964	Age of Home / Statistical Model	U	UNL	L	L	N	4/30/2024	N				
17207 SPRINGTIDE LN	N/A	N	N	Unknown	1971	Age of Home / Statistical Model	U	UNL	L	L	N	4/30/2024	N				
3507 WOODWORTH PL	N/A	N	N	Unknown		Age of Home / Statistical Model	U	UNL	L	L	N	4/30/2024	N				
3426 HICKORY LN	N/A	N	N	Unknown		Age of Home / Statistical Model	U	UNL	L	L	N	4/30/2024	N				
17314 KEDZIE AVE	N/A	N	N 	Unknown		Age of Home / Statistical Model	U 	UNL	L	L	N	4/30/2024	N 				
17460 KEDZIE AVE	N/A N/A	N	N	Unknown		Age of Home / Statistical Model <null> / Statistical Model</null>	U	UNL	L	L	N	4/30/2024 4/30/2024	N				
3000 W 170TH PL 2701 W 170TH ST	N/A	N	N N	Unknown Unknown	Unknown	<null> / Statistical Model <null> / Statistical Model</null></null>	U	Ш	L	ı	N	4/30/2024	N				
3706 VILLAGE DR	N/A	N	N	Unknown	-	Age of Home / Statistical Model	U .	UNI	L	ı	N	4/30/2024	N				
18208 FOUNTAINEBLEAU DR	N/A	N	N	Unknown		Age of Home / Statistical Model	U	UNL	L	L	N	4/30/2024	N				
5 CARRINGTON CT	N/A	N	N	Unknown		Age of Home / Statistical Model	U	UNL	L	L	N	4/30/2024	N				
3 CARRINGTON CT	N/A	N	N	Unknown	2003	Age of Home / Statistical Model	U	UNL	L	L	N	4/30/2024	N				
3608 ROBERT CT	N/A	N	N	Unknown	Unknown	<null> / Statistical Model</null>	U	U	L	L	N	4/30/2024	N				
3809 STREAMWOOD DR	N/A	N	N	Unknown	1996	Age of Home / Statistical Model	U	UNL	L	L	N	4/30/2024	N				
18632 EMILY CT	N/A	N	N	Unknown	Unknown	<null> / Statistical Model</null>	U	U	L	L	N	4/30/2024	N				
3708 EDGEWATER DR	N/A	N	N	Unknown	2000	Age of Home / Statistical Model	U	UNL	L	L	N	4/30/2024	N				
3713 VILLAGE DR	N/A	N	N	Unknown		Age of Home / Statistical Model	U	UNL	L	L	N	4/30/2024	N				
3705 EDGEWATER DR	N/A	N	N	Unknown		Age of Home / Statistical Model	U	UNL	L	L	N	4/30/2024	N				
3704 VILLAGE DR	N/A	N	N 	Unknown		Age of Home / Statistical Model	U 	UNL	L	L .	N 	4/30/2024	N 				
3706 EDGEWATER DR 3804 VILLAGE DR	N/A N/A	N	N N	Unknown Unknown		Age of Home / Statistical Model Age of Home / Statistical Model	U	UNL	L	L	N N	4/30/2024 4/30/2024	N				
3808 EDGEWATER DR	N/A	N	N	Unknown		Age of Home / Statistical Model	U	UNL		L	N	4/30/2024	N				
3804 EDGEWATER DR	N/A	N	N	Unknown		Age of Home / Statistical Model	U	UNL	L	L	N	4/30/2024	N				
3710 VILLAGE DR	N/A	N	N	Unknown	1994	Age of Home / Statistical Model	υ	UNL	L	L	N	4/30/2024	N				
3806 VILLAGE DR	N/A	N	N	Unknown	1995	Age of Home / Statistical Model	U	UNL	L	L	N	4/30/2024	N				
3800 STREAMWOOD DR	N/A	N	N	Unknown	1994	Age of Home / Statistical Model	U	UNL	L	L	N	4/30/2024	N				
3715 VILLAGE DR	N/A	N	N	Unknown	1993	Age of Home / Statistical Model	U	UNL	L	L	N	4/30/2024	N				
17008 NOVAK DR	N/A	N	N	Unknown	Unknown	<null> / Statistical Model</null>	U	U	L	L	N	4/30/2024	N				
2029 W 171ST ST	N/A	N	N	Unknown		Age of Home / Statistical Model	U	UNL	L	L	N	4/30/2024	N				
2153 W 171ST ST	N/A	N	N 	Unknown		Age of Home / Statistical Model	U 	UNL	<u>L</u>	L .	N	4/30/2024	N				
2019 W 171ST ST	N/A	N	N	Unknown		Age of Home / Statistical Model	U	UNL	L	L	N	4/30/2024 4/30/2024	N				
2021 W 171ST ST 17200 PALMER BLVD	N/A N/A	N	N N	Unknown Unknown		Age of Home / Statistical Model Age of Home / Statistical Model	11	UNL	L	ı	N	4/30/2024	N				
17250 PALMER BLVD	N/A	N	N	Unknown		Age of Home / Statistical Model	U	UNL			N	4/30/2024	N				
2119 W 171ST ST	N/A	N	N	Unknown		Age of Home / Statistical Model	U	UNL	L	L	N	4/30/2024	N				
2027 W 1715T ST	N/A	N	N	Unknown		Age of Home / Statistical Model	U	UNL	L	L	N	4/30/2024	N				
2023 W 171ST ST	N/A	N	N	Unknown		Age of Home / Statistical Model	U	UNL	L	L	N	4/30/2024	N				
3700 W 183RD ST	N/A	N	N	Unknown	1994	Age of Home / Statistical Model	U	UNL	L	L	N	4/30/2024	N				
3617 ROBERT CT	N/A	N	N	Unknown	Unknown	<null> / Statistical Model</null>	U	U	L	L	N	4/30/2024	N				
3650 W 183RD ST	N/A	N	N			<null> / Statistical Model</null>	U	U	L	L	N	4/30/2024	N				
3840 W 183RD ST	N/A	N	N	Unknown		Age of Home / Statistical Model	U	UNL	L	L	N	4/30/2024	N				
18254 SPRINGFIELD AVE	N/A	N	N	Unknown		Age of Home / Statistical Model	U	U	L	L .	N	4/30/2024	N				
3813 EDGEWATER DR	N/A	N	N	Unknown		Age of Home / Statistical Model	U	UNL	L	L	N	4/30/2024	N				
3711 VILLAGE DR 17715 STONEBRIDGE DR	N/A N/A	N	N	Unknown Unknown		Age of Home / Statistical Model Age of Home / Statistical Model	U II	UNL	L		N	4/30/2024 4/30/2024	N N				
3701 W 183RD ST	N/A N/A	N	N	Unknown		Age of Home / Statistical Model Age of Home / Statistical Model	U	UNL	L	L	N	4/30/2024	N				
3709 VILLAGE DR	N/A	N	N	Unknown		Age of Home / Statistical Model	U	UNL	L	L	N	4/30/2024	N				
3805 STREAMWOOD DR	N/A	N	N	Unknown		Age of Home / Statistical Model	U	UNL	L	L	N	4/30/2024	N				
3801 STREAMWOOD DR	N/A	N	N	Unknown		Age of Home / Statistical Model	U	UNL	L	L	N	4/30/2024	N				
3479 W 183RD ST	N/A	N	N	Unknown	Unknown	<null> / Statistical Model</null>	U	U	L	L	N	4/30/2024	N				
18225 FOUNTAINEBLEAU DR	N/A	N	N	Unknown	1980	Age of Home / Statistical Model	U	UNL	L	L	N	4/30/2024	N				
3500 W 183RD ST	N/A	N	N	Unknown	1991	Age of Home / Statistical Model	U	UNL	L	L	N	4/30/2024	N				
18211 FOUNTAINEBLEAU DR	N/A	N	N	Unknown		Age of Home / Statistical Model	U	UNL	L	L	N	4/30/2024	N				
3802 STREAMWOOD DR	N/A	N	N	Unknown		Age of Home / Statistical Model	U	UNL	L	L	N	4/30/2024	N				
18224 KEDZIE AVE, HAZEL CREST, 60429	N/A	N	N	Unknown	Unknown	<null> / Statistical Model</null>	U	U	L	L	N	4/30/2024	N				

	Lead and Copper	Is this a high-risk	Service Line Newly			Source of Information Used for Service Line	Gooseneck/	PWS-Owned Service	Customer Side	Classification for	Was Galvanized Service Line Material		Was a Lead Service Line	Date Lead Service Line	Material of Service Line	Has the customer	Date of customer waiver or IDPH notification, if
Service Address	Sample site number.	Facility or Area?	Identified Since Last	Service Line was Installed	Side Service Line was Installed	Identification	Pigtail	Line Material	Service Line Material	Entire Serivice Line	ever downstream of Lead?	Notified of Lead Service Line	Previously Replaced at this Location?	Replaced	Replacement	refused access to the property?	customer refused access to property
18230 KEDZIE AVE, HAZEL CREST, 60429	N/A	N	N L	Jnknown	Unknown	<null> / Statistical Model</null>	U	U	L	L	N	4/30/2024	N				
17709 STONEBRIDGE DR, HAZEL CREST, 60429	N/A	N	N L	Jnknown	Unknown	<null> / Statistical Model</null>	U	U	L	L	N	4/30/2024	N				
3915 CARRINGTON CT, HAZEL CREST, 60429	N/A	N	N L	Jnknown	1996	Age of Home / Statistical Model	U	UNL	L	L	N	4/30/2024	N				
2212 W 170TH ST, HAZEL CREST, 60429	N/A	N	N L	Jnknown	Unknown	<null> / Statistical Model</null>	υ	U	L	L	N	4/30/2024	N				
3807 VILLAGE DR	N/A	N		Jnknown		Age of Home / Statistical Model	U	UNL	L	L	N	4/30/2024	N				
17050 CALIFORNIA AVE	N/A	N			Unknown	<null> / Statistical Model</null>	U	U	L	L	N	4/30/2024	N				
17600 BALMORAL LN	N/A	N		Jnknown		Age of Home / Statistical Model	U	UNL	L	<u>L</u>	N	4/30/2024	N				
3004 HAWTHORNE LN	N/A N/A	Y		Jnknown		Age of Home / Statistical Model		LINI		L	N	4/30/2024 4/30/2024	N				
17600 KEDZIE AVE 17600 SURREY LN	N/A	N		Jnknown Jnknown		Age of Home / Statistical Model Age of Home / Statistical Model	11	LINI	L	L	N N	4/30/2024	N N				
17530 KEDZIE AVE	N/A	N		Jnknown		Age of Home / Statistical Model	U	UNL	L		N	4/30/2024	N				
17601 ARLINGTON LN	N/A	N		Jnknown		Age of Home / Statistical Model	U	UNL	L	L	N	4/30/2024	N				
3314 MONTMARTE AVE	N/A	N		Jnknown	1975	Age of Home / Statistical Model	U	UNL	L	L	N	4/30/2024	N				
17616 BALMORAL LN	N/A	N	N L	Jnknown	1995	Age of Home / Statistical Model	U	UNL	L	L	N	4/30/2024	N				
3115 SURREY LN	N/A	N	N L	Jnknown	1996	Age of Home / Statistical Model	U	UNL	L	L	N	4/30/2024	N				
17601 BALMORAL LN	N/A	N	N U	Jnknown	1992	Age of Home / Statistical Model	U	UNL	L	L	N	4/30/2024	N				
17607 SURREY LN	N/A	N	N L	Jnknown	1993	Age of Home / Statistical Model	U	UNL	L	L	N	4/30/2024	N				
17712 RIDGEWOOD DR	N/A	N		Jnknown		Age of Home / Statistical Model	U	UNL	L	L	N	4/30/2024	N				
3307 TULIP DR	N/A	N		Jnknown		Age of Home / Statistical Model	U	UNL	L	L	N	4/30/2024	N				
17915 NORMANDY LN	N/A N/A	N		Jnknown		Age of Home / Statistical Model	U	UNL	L	L	N	4/30/2024	N				
3401 MONTMARTE AVE 3312 MONTMARTE AVE	N/A N/A	N		Jnknown Jnknown		Age of Home / Statistical Model Age of Home / Statistical Model	U	UNL	L	L	N	4/30/2024 4/30/2024	N				
17924 NORMANDY LN	N/A	N		Jnknown		Age of Home / Statistical Model	11	LINI	ı	L	N N	4/30/2024	N N				
3504 FOUNTAINEBLEAU DR	N/A	N		Jnknown		Age of Home / Statistical Model	U	LINI	ı	I	N	4/30/2024	N				
17622 KEDZIE AVE	N/A	N		Jnknown		Age of Home / Statistical Model	U	UNL	L	L	N	4/30/2024	N				
17660 KEDZIE AVE	N/A	N	N L	Jnknown	1997	Age of Home / Statistical Model	U	UNL	L	L	N	4/30/2024	N				
3505 BORDEAUX CT	N/A	N	N L	Jnknown	1976	Age of Home / Statistical Model	U	UNL	L	L	N	4/30/2024	N				
18111 FOUNTAINEBLEAU DR	N/A	N	N L	Jnknown	1979	Age of Home / Statistical Model	U	UNL	L	L	N	4/30/2024	N				
3111 SURREY LN	N/A	N	N L	Jnknown	1996	Age of Home / Statistical Model	U	UNL	L	L	N	4/30/2024	N				
18008 CHANTILLY LN	N/A	N	N L	Jnknown	1974	Age of Home / Statistical Model	U	UNL	L	L	N	4/30/2024	N				
3417 FOUNTAINEBLEAU DR	N/A	N	N L	Jnknown		Age of Home / Statistical Model	U	UNL	L	L	N	4/30/2024	N				
18004 CHANTILLY LN	N/A	N		Jnknown		Age of Home / Statistical Model	U	UNL	L	L	N	4/30/2024	N				
2751 W 170TH ST	N/A	N		Jnknown 	Unknown	<null> / Statistical Model</null>	U 	U 	L	<u>L</u>	N 	4/30/2024	N				
18122 KEDZIE AVE 18120 KEDZIE AVE	N/A N/A	N		Jnknown Jnknown		Age of Home / Statistical Model Age of Home / Statistical Model	U	UNL		L	N	4/30/2024 4/30/2024	N				
18101 FOUNTAINEBLEAU DR	N/A	N		Jnknown		Age of Home / Statistical Model	11	UNL	ı	L L	N	4/30/2024	N				
17820 TANGLEWOOD CT	N/A	N		Jnknown		Age of Home / Statistical Model	U	UNL	L	L	N	4/30/2024	N				
18110 ORLEANS DR	N/A	N	1	Jnknown		Age of Home / Statistical Model	U	UNL	L	L	N	4/30/2024	N				
17914 NORMANDY LN	N/A	N	N L	Jnknown	1974	Age of Home / Statistical Model	U	UNL	L	L	N	4/30/2024	N				
3205 FOUNTAINEBLEAU DR	N/A	N	N L	Jnknown	1971	Age of Home / Statistical Model	U	UNL	L	L	N	4/30/2024	N				
3507 FOUNTAINEBLEAU DR	N/A	N	N L	Jnknown	1976	Age of Home / Statistical Model	U	UNL	L	L	N	4/30/2024	N				
3520 MARSEILLE LN	N/A	N	N L	Jnknown		Age of Home / Statistical Model	U	UNL	L	L	N	4/30/2024	N				
17918 NORMANDY LN	N/A	N		Jnknown		Age of Home / Statistical Model	U	UNL	L	L	N	4/30/2024	N				
18016 CHANTILLY LN	N/A	N		Jnknown		Age of Home / Statistical Model	U	UNL	L	L	N	4/30/2024	N				
3413 MONTMARTE AVE	N/A	N		Jnknown		Age of Home / Statistical Model	U	UNL	L	L	N	4/30/2024	N				
17614 STONEBRIDGE DR	N/A N/A	IN .		Jnknown		Age of Home / Statistical Model	U	UNL	UNL	NI	N N	N/R	N N				
17513 STONEBRIDGE DR 17603 STONEBRIDGE DR	N/A N/A	N		Jnknown Jnknown		Age of Home / Statistical Model Age of Home / Statistical Model	II	UNL	UNL	NI	N	N/R N/R	N				
3001 SURREY LN	N/A N/A	N		Jnknown		Age of Home / Statistical Model Age of Home / Statistical Model	IJ	UNL	UNL	NL	N	N/R	N				
17612 STONEBRIDGE DR	N/A	N		Jnknown		Age of Home / Statistical Model	U	UNL	UNL	NL	N	N/R	N				
17604 STONEBRIDGE DR	N/A	N		Jnknown		Age of Home / Statistical Model	U	UNL	UNL	NL	N	N/R	N				
17711 STONEBRIDGE DR	N/A	N		Jnknown		Age of Home / Statistical Model	U	UNL	UNL	NL	N	N/R	N				
17630 STONEBRIDGE DR	N/A	N	N U	Jnknown		Age of Home / Statistical Model	U	UNL	UNL	NL	N	N/R	N				
17707 STONEBRIDGE DR	N/A	N	N L	Jnknown	1971	Age of Home / Statistical Model	U	UNL	UNL	NL	N	N/R	N				
17602 STONEBRIDGE DR	N/A	N	N L	Jnknown	1971	Age of Home / Statistical Model	U	UNL	UNL	NL	N	N/R	N				
17713 STONEBRIDGE DR	N/A	N	N (Jnknown		Age of Home / Statistical Model	U	UNL	UNL	NL	N	N/R	N				
17627 STONEBRIDGE DR	N/A	N		Jnknown		Age of Home / Statistical Model	U	UNL	UNL	NL	N	N/R	N				
3512 FOUNTAINEBLEAU DR	N/A	N		Jnknown		Age of Home / Statistical Model	U	UNL	UNL	NL	N	N/R	N				
3210 FOUNTAINEBLEAU DR	N/A	N		Jnknown		Age of Home / Statistical Model	U	UNL	UNL	NL	N	N/R	N				
3312 CHARLEMAGNE AVE	N/A N/A	IN .		Jnknown		Age of Home / Statistical Model	U	UNL	UNL	NI	N N	N/R	N N				
18111 CHARLEMAGNE AVE 3314 CHARLEMAGNE AVE	N/A N/A	N		Jnknown Jnknown		Age of Home / Statistical Model Age of Home / Statistical Model	II	UNL	UNL	NI	N	N/R N/R	N				
18010 CHANTILLY LN	N/A	N		Jnknown		Age of Home / Statistical Model	U	UNL	UNL	NI.	N	N/R	N				
20020 CHARTICET EN	1.47	1	ļ.,	S.I.VIIOMII	15/4	ripe of Fronte / Statistical Would	ı×	J. 12	SITE		ļ.•	/11					

Service Address	Lead and Copper Sample site number.	Is this a high-risk Facility or Area?	Identified Since Last S			Source of Information Used for Service Line Identification	Gooseneck/ Pigtail	PWS-Owned Service Line Material	Customer Side Service Line Material	Classification for Entire Serivice Line	Was Galvanized Service Line Material ever downstream of Lead?		Was a Lead Service Line Previously Replaced at this Location?	Date Lead Service Line Replaced	Material of Service Line Replacement	Has the customer refused access to the property?	Date of customer waiver or IDPH notification, if customer refused access to property
18014 CHANTILLY LN	N/A	N	N U	Inknown	1974	Age of Home / Statistical Model	U	UNI	UNL	NL	N	N/R	N				
3510 FOUNTAINEBLEAU DR	N/A	N		Inknown		Age of Home / Statistical Model	U	UNL	UNL	NL	N	N/R	N				
18107 CHARLEMAGNE AVE	N/A	N	N U	Inknown	1977	Age of Home / Statistical Model	U	UNL	UNL	NL	N	N/R	N				
3415 MONTMARTE AVE	N/A	N	N Ui	Inknown	1974	Age of Home / Statistical Model	U	UNL	UNL	NL	N	N/R	N				
3303 CHARLEMAGNE AVE	N/A	N		Inknown		Age of Home / Statistical Model	U	UNL	UNL	NL	N	N/R	N				
17600 STONEBRIDGE DR	N/A N/A	N		Inknown		Age of Home / Statistical Model Age of Home / Statistical Model	U	UNL	UNL	NL	N	N/R N/R	N N				
17920 NORMANDY LN 3423 FOUNTAINEBLEAU DR	N/A	N		Inknown Inknown		Age of Home / Statistical Model Age of Home / Statistical Model	U II	UNL	UNL	NI.	N N	N/R	N N				
3515 BORDEAUX CT	N/A	N		Inknown		Age of Home / Statistical Model	U	UNL	UNL	NL	N	N/R	N				
3311 CHARLEMAGNE AVE	N/A	N	N Ui	Inknown	1971	Age of Home / Statistical Model	U	UNL	UNL	NL	N	N/R	N				
3305 FOUNTAINEBLEAU DR	N/A	N	N U	Inknown	1971	Age of Home / Statistical Model	U	UNL	UNL	NL	N	N/R	N				
3208 CHARLEMAGNE AVE	N/A	N	N U	Inknown	1971	Age of Home / Statistical Model	U	UNL	UNL	NL	N	N/R	N				
3315 MONTMARTE AVE	N/A	N		Inknown		Age of Home / Statistical Model	U	UNL	UNL	NL	N	N/R	N 				
3411 MONTMARTE AVE 3305 CHARLEMAGNE AVE	N/A N/A	N		Inknown		Age of Home / Statistical Model Age of Home / Statistical Model	U	UNL	UNL	NL	N	N/R N/R	N N				
17906 CHARTRES CT	N/A	N		Inknown Inknown		Age of Home / Statistical Model	U	LINI	UNL	NI	N	N/R	N				
3206 CHARLEMAGNE AVE	N/A	N		Inknown		Age of Home / Statistical Model	U	UNL	UNL	NL	N	N/R	N				
3419 FOUNTAINEBLEAU DR	N/A	N	N Uı	Inknown		Age of Home / Statistical Model	U	UNL	UNL	NL	N	N/R	N				
3320 MONTMARTE AVE	N/A	N	N U	Inknown	1975	Age of Home / Statistical Model	U	UNL	UNL	NL	N	N/R	N				
3421 FOUNTAINEBLEAU DR	N/A	N	N Ui	Inknown	1974	Age of Home / Statistical Model	U	UNL	UNL	NL	N	N/R	N				
3407 SEINE CT	N/A	N	N U	Inknown		Age of Home / Statistical Model	U	UNL	UNL	NL	N	N/R	N				
3408 FOUNTAINEBLEAU DR	N/A	N		Inknown		Age of Home / Statistical Model	U	UNL	UNL	NL	N	N/R	N				
3401 CHAMBORD LN	N/A N/A	N		Inknown		Age of Home / Statistical Model	U 	UNL	UNL	NL	N 	N/R	N N				
3313 CHAMBORD LN 3406 FOUNTAINEBLEAU DR	N/A N/A	N		Inknown Inknown		Age of Home / Statistical Model Age of Home / Statistical Model	11	UNL	UNL	NL	N	N/R N/R	N N				
17804 TANGLEWOOD CT	N/A	N		Inknown		Age of Home / Statistical Model	U	UNL	UNL	NL	N	N/R	N .				
3400 SEINE CT	N/A	N		Inknown		Age of Home / Statistical Model	U	UNL	UNL	NL	N	N/R	N				
18105 ORLEANS DR	N/A	N	N Ui	Inknown	1973	Age of Home / Statistical Model	U	UNL	UNL	NL	N	N/R	N				
18115 CHARLEMAGNE AVE	N/A	N	N U	Inknown	1974	Age of Home / Statistical Model	U	UNL	UNL	NL	N	N/R	N				
3313 MONTMARTE AVE	N/A	N	N U	Inknown	1971	Age of Home / Statistical Model	U	UNL	UNL	NL	N	N/R	N				
3208 FOUNTAINEBLEAU DR	N/A	N		Inknown		Age of Home / Statistical Model	U	UNL	UNL	NL	N	N/R	N				
3318 MONTMARTE AVE	N/A	N		Inknown		Age of Home / Statistical Model	U	UNL	UNL	NL	N 	N/R	N N				
3307 FOUNTAINEBLEAU DR 17904 CHARTRES CT	N/A N/A	N		Inknown Inknown		Age of Home / Statistical Model Age of Home / Statistical Model	U	UNL	UNL	NL	N N	N/R N/R	N N				
3403 FOUNTAINEBLEAU DR	N/A	N		Inknown		Age of Home / Statistical Model	IJ	UNI	UNL	NL	N	N/R	N N				
3109 SURREY LN	N/A	N		Inknown		Age of Home / Statistical Model	U	UNL	UNL	NL	N	N/R	N				
18104 CHARLEMAGNE AVE	N/A	N	N Ui	Inknown	1974	Age of Home / Statistical Model	U	UNL	UNL	NL	N	N/R	N				
3421 MONTMARTE AVE	N/A	N	N U	Inknown	1974	Age of Home / Statistical Model	U	UNL	UNL	NL	N	N/R	N				
3519 MARSEILLE LN	N/A	N	N U	Inknown	1976	Age of Home / Statistical Model	U	UNL	UNL	NL	N	N/R	N				
3320 CHARLEMAGNE AVE	N/A	N		Inknown		Age of Home / Statistical Model	U	UNL	UNL	NL	N	N/R	N				
17806 TANGLEWOOD CT	N/A	N		Inknown		Age of Home / Statistical Model	U 	UNL	UNL	NL 	N 	N/R	N				
3505 FOUNTAINEBLEAU DR 17610 SURREY LN	N/A N/A	N		Inknown Inknown		Age of Home / Statistical Model Age of Home / Statistical Model	II	UNL	UNL	NI	N	N/R N/R	N				
18108 CHARLEMAGNE AVE	N/A	N		Inknown		Age of Home / Statistical Model	U	UNL	UNL	NL	N	N/R	N				
17612 BALMORAL LN	N/A	N		Inknown		Age of Home / Statistical Model	U	UNL	UNL	NL	N	N/R	N				
17710 STONEBRIDGE DR	N/A	N	N U	Inknown		Age of Home / Statistical Model	U	UNL	UNL	NL	N	N/R	N				
17907 CHARTRES CT	N/A	N	N Ui	Inknown		Age of Home / Statistical Model	U	UNL	UNL	NL	N	N/R	N				
3502 FOUNTAINEBLEAU DR	N/A	N		Inknown		Age of Home / Statistical Model	U	UNL	UNL	NL	N	N/R	N				
3420 FOUNTAINEBLEAU DR	N/A	N		Inknown		Age of Home / Statistical Model	U	UNL	UNL	NL	N	N/R	N				
3410 MONTMARTE AVE	N/A N/A	N		Inknown		Age of Home / Statistical Model	U	UNL	UNL	NL	N	N/R	N				
18011 CHANTILLY LN 18100 CHARLEMAGNE AVE	N/A N/A	N		Inknown Inknown		Age of Home / Statistical Model Age of Home / Statistical Model	U	UNL	UNL	NL	N	N/R N/R	N N				
17614 BALMORAL LN	N/A	N		Inknown		Age of Home / Statistical Model	U	UNL	UNL	NL	N	N/R	N				
3105 SURREY LN	N/A	N		Inknown		Age of Home / Statistical Model	U	UNL	UNL	NL		N/R	N				
3422 FOUNTAINEBLEAU DR	N/A	N		Inknown		Age of Home / Statistical Model	U	UNL	UNL	NL	N	N/R	N				
3406 MONTMARTE AVE	N/A	N	N U	Inknown	1972	Age of Home / Statistical Model	U	UNL	UNL	NL	N	N/R	N				
3412 MONTMARTE AVE	N/A	N	N Ui	Inknown		Age of Home / Statistical Model	U	UNL	UNL	NL	N	N/R	N				
3403 MONTMARTE AVE	N/A	N		Inknown		Age of Home / Statistical Model	U	UNL	UNL	NL	N	N/R	N				
18009 CHANTILLY LN	N/A	N		Inknown		Age of Home / Statistical Model	U	UNL	UNL	NL	N	N/R	N				
3014 HAWTHORNE LN	N/A	N		Inknown		Age of Home / Statistical Model	U	UNL	UNL	NL	N	N/R	N				
3100 HAWTHORNE LN 17607 BALMORAL LN	N/A N/A	N		Inknown Inknown		Age of Home / Statistical Model Age of Home / Statistical Model	II .	UNL	UNL	NI	N N	N/R N/R	N N				
17607 BALMORAL IN 17910 CHARTRES CT	N/A N/A	N		Inknown		Age of Home / Statistical Model Age of Home / Statistical Model	U	UNL	UNL	NI.	N	N/R	N				
17010 CHANTINES CI	[14/7]	hiz.	UI UI	TIKIIOWII	19/3	OBC OF FIGURE / STATISTICAL MODULE	l ^v	OIEL	OITE	1112	11.4	1.4/ IV	14	<u> </u>			<u> </u>

0	Lead and Copper	is this a nigh-risk			Year Customer	Source of Information Used for Service Line	Gooseneck/	PWS-Owned Service	Customer Side	Classification for	Was Galvanized Service Line Material		Was a Lead Service Line	Date Lead Service Line	Material of Service Line	Has the customer	Date of customer waiver or IDPH notification, if
Service Address	Sample site number.	Facility or Area?	Identified Since Last Submitted Inventory	Service Line was S	Side Service Line was Installed	Identification	Pigtail	Line Material	Service Line Material	Entire Serivice Line	ever downstream of	Notified of Lead Service Line	Previously Replaced at this Location?	Replaced	Replacement	refused access to the property?	customer refused access to property
											Lead?						
3315 FOUNTAINEBLEAU DR	N/A	N I	N	Unknown	1973	Age of Home / Statistical Model	U	UNL	UNL	NL	N	N/R	N				
18002 CHANTILLY LN	N/A	N I	N	Unknown		Age of Home / Statistical Model	U	UNL	UNL	NL	N	N/R	N				
3306 CHARLEMAGNE AVE 3304 BIRCHWOOD DR	N/A N/A	N I	N N	Unknown Unknown		Age of Home / Statistical Model Age of Home / Statistical Model	U	UNL	UNL	NL NI	N	N/R N/R	N				
17905 CHARTRES CT	N/A	N I	N N	Unknown		Age of Home / Statistical Model	П	LINI	LINI	NI	N	N/R	N				
3423 BIRCHWOOD DR	N/A	N I	N .	Unknown		Age of Home / Statistical Model	U	UNL	UNL	NL	N	N/R	N				
17602 BALMORAL LN	N/A	N I	N	Unknown	1994	Age of Home / Statistical Model	U	UNL	UNL	NL	N	N/R	N				
17604 BALMORAL LN	N/A	N I	N	Unknown	1992	Age of Home / Statistical Model	U	UNL	UNL	NL	N	N/R	N				1
17913 NORMANDY LN	N/A	N I	N	Unknown		Age of Home / Statistical Model	U	UNL	UNL	NL	N	N/R	N				
3312 FOUNTAINEBLEAU DR	N/A	N I	N	Unknown		Age of Home / Statistical Model	U	UNL	UNL	NL	N	N/R	N				
3304 CHARLEMAGNE AVE 17901 CHARTRES CT	N/A N/A	N I	N N	Unknown Unknown		Age of Home / Statistical Model Age of Home / Statistical Model	U	UNL	UNL	NL NI	N	N/R N/R	N				
3012 HAWTHORNE LN	N/A	N	N .	Unknown		Age of Home / Statistical Model	U	UNL	UNL	NL	N	N/R	N				
3005 SURREY LN	N/A	N I	N	Unknown		Age of Home / Statistical Model	U	UNL	UNL	NL	N	N/R	N				
17621 STONEBRIDGE DR	N/A	N I	N	Unknown	1971	Age of Home / Statistical Model	U	UNL	UNL	NL	N	N/R	N				
3002 HAWTHORNE LN	N/A	N I	N	Unknown	1990	Age of Home / Statistical Model	U	UNL	UNL	NL	N	N/R	N				1
17606 SURREY LN	N/A	N I	N	Unknown		Age of Home / Statistical Model	U	UNL	UNL	NL	N	N/R	N				
17920 KEDZIE AVE	N/A	N I	N	Unknown		Age of Home / Statistical Model	U 	U	UNL	U	N 	N/R	N				
17901 ROYALE LN 3102 OAKWOOD DR	N/A N/A	N I	N N	Unknown		Age of Home / Statistical Model Age of Home / Statistical Model	U	UNL	UNL	NL NI	N N	N/R N/R	N				
3413 FOUNTAINEBLEAU DR	N/A	N	N .	Unknown		Age of Home / Statistical Model	U	UNL	UNL	NL	N	N/R	N				
3415 FOUNTAINEBLEAU DR	N/A	N I	N	Unknown	1974	Age of Home / Statistical Model	U	UNL	UNL	NL	N	N/R	N				
17721 STONEBRIDGE DR	N/A	N I	N	Unknown	1972	Age of Home / Statistical Model	U	UNL	UNL	NL	N	N/R	N				
3216 CHARLEMAGNE AVE	N/A	N I	N	Unknown	1971	Age of Home / Statistical Model	U	UNL	UNL	NL	N	N/R	N				1
17816 TANGLEWOOD CT	N/A	N I	N	Unknown		Age of Home / Statistical Model	U	UNL	UNL	NL	N	N/R	N				
3313 FOUNTAINEBLEAU DR	N/A	N I	N	Unknown		Age of Home / Statistical Model	U	UNL	UNL	NL 	N	N/R N/R	N				
17909 CHARTRES CT 3106 HAWTHORNE LN	N/A N/A	N I	N N	Unknown		Age of Home / Statistical Model Age of Home / Statistical Model	11	LINI	UNL	NI.	N	N/R N/R	N N				
3103 SURREY LN	N/A	N I	N	Unknown		Age of Home / Statistical Model	U	UNL	UNL	NL	N	N/R	N				
3101 SURREY LN	N/A	N I	N	Unknown	1995	Age of Home / Statistical Model	U	UNL	UNL	NL	N	N/R	N				
17301 BURR OAK LN	N/A	N I	N	Unknown	1968	Age of Home / Statistical Model	U	UNL	UNL	NL	N	N/R	N				
17603 BALMORAL LN	N/A	N I	N	Unknown		Age of Home / Statistical Model	U	UNL	UNL	NL	N	N/R	N				
17603 ARLINGTON LN	N/A	N I	N	Unknown		Age of Home / Statistical Model	U	UNL	UNL	NL 	N 	N/R	N				
17602 ARLINGTON LN 17818 TANGLEWOOD CT	N/A N/A	N I	N N	Unknown		Age of Home / Statistical Model Age of Home / Statistical Model	U	UNL	UNL	NL	N	N/R N/R	N				
3421 BIRCHWOOD DR	N/A	N I	N .	Unknown		Age of Home / Statistical Model	U	UNL	UNL	NL	N	N/R	N				
3425 BIRCHWOOD DR	N/A	N I	N	Unknown		Age of Home / Statistical Model	U	UNL	UNL	NL	N	N/R	N				
17600 ARLINGTON LN	N/A	N I	N	Unknown	1992	Age of Home / Statistical Model	U	UNL	UNL	NL	N	N/R	N				
3303 FOUNTAINEBLEAU DR	N/A	N I	N	Unknown		Age of Home / Statistical Model	U	UNL	UNL	NL	N	N/R	N				
3006 HAWTHORNE LN	N/A	N I	N	Unknown		Age of Home / Statistical Model	U	UNL	UNL	NL	N	N/R	N				
3104 HAWTHORNE LN	N/A	N I	N N	Unknown		Age of Home / Statistical Model	U	UNL	UNL	NL 	N	N/R N/R	N				
3511 WOODWORTH PL 16919 ELM DR	N/A N/A	N I	N N	Unknown Unknown		Age of Home / Statistical Model Age of Home / Statistical Model	11	UNL	UNL	NI.	N	N/R N/R	N				
3108 HAWTHORNE LN	N/A	N I	N	Unknown		Age of Home / Statistical Model	U	UNL	UNL	NL	N	N/R	N				
17714 STONEBRIDGE DR	N/A	N I	N	Unknown		Age of Home / Statistical Model	U	UNL	UNL	NL	N	N/R	N				
3100 OAKWOOD DR	N/A	N I	N	Unknown	1971	Age of Home / Statistical Model	U	UNL	UNL	NL	N	N/R	N				
17602 SURREY LN	N/A	N I	N	Unknown		Age of Home / Statistical Model	U	UNL	UNL	NL	N	N/R	N				
3102 HAWTHORNE LN	N/A	N I	N	Unknown		Age of Home / Statistical Model	U	UNL	UNL	NL 	N 	N/R	N				
3707 EDGEWATER DR	N/A	N I	N N	Unknown		Age of Home / Statistical Model	U	UNL	UNL	NL	N	N/R N/R	N				
18500 ALEXIS CT 18304 CARRINGTON DR	N/A N/A	N I	N	Unknown		Age of Home / Statistical Model Age of Home / Statistical Model	U	UNL	UNL	NI.	N	N/R N/R	N				
3800 CARRINGTON DR	N/A	N I	N	Unknown		Age of Home / Statistical Model	U	UNL	UNL	NL	N	N/R	N				
3601 RIVER RD	N/A	N I	N	Unknown	1998	Age of Home / Statistical Model	U	UNL	UNL	NL	N	N/R	N				
4 CARRINGTON CT	N/A	N I	N	Unknown	2002	Age of Home / Statistical Model	U	UNL	UNL	NL	N	N/R	N				
18301 CARRINGTON DR	N/A	N I	N	Unknown		Age of Home / Statistical Model	U	UNL	UNL	NL	N	N/R	N				
3000 HAWTHORNE LN	N/A	N I	N	Unknown		Age of Home / Statistical Model	U	UNL	UNL	NL	N	N/R	N				
17606 STONEBRIDGE DR	N/A N/A	N I	N	Unknown		Age of Home / Statistical Model Age of Home / Statistical Model	U	UNL	UNL	NL	N	N/R N/R	N				
17509 STONEBRIDGE DR 17619 STONEBRIDGE DR	N/A N/A	N I	N	Unknown Unknown		Age of Home / Statistical Model Age of Home / Statistical Model	U	UNL	UNL	NI.	N	N/R N/R	N				
17512 STONEBRIDGE DR	N/A	N	N	Unknown		Age of Home / Statistical Model	U	UNL	UNL	NL	N	N/R	N				
2 CARRINGTON CT	N/A	N I	N	Unknown		Age of Home / Statistical Model	U	UNL	UNL	NL	N	N/R	N				
18300 CARRINGTON DR	N/A	N I	N	Unknown		Age of Home / Statistical Model	U	UNL	UNL	NL	N	N/R	N				
3607 RIVER RD	N/A	N	N	Unknown	1998	Age of Home / Statistical Model	U	UNL	UNL	NL	N	N/R	N				

											Was Galvanized						
Service Address	Lead and Copper Sample site				Year Customer Side Service Line	Source of Information Used for Service Line Identification	Gooseneck/ Pigtail	PWS-Owned Service Line Material	Customer Side Service Line	Classification for Entire Serivice	Service Line Material ever downstream of	Notified of Lead	Was a Lead Service Line Previously Replaced at this Location?	Date Lead Service Line Replaced	Material of Service Line Replacement	Has the customer refused access to the	Date of customer waiver or IDPH notification, if customer refused access
	number.		Submitted inventory	Installed	was Installed				Material	Line	Lead?	Service Line	this Location?			property?	to property
6 CARRINGTON CT	N/A	N n	N	Unknown	2001	Age of Home / Statistical Model	U	UNL	UNL	NL	N	N/R	N				
3603 RIVER RD	N/A	N I	N	Unknown	1998	Age of Home / Statistical Model	U	UNL	UNL	NL	N	N/R	N				1
3414 CHESTNUT DR	N/A	N n	N	Unknown		Age of Home / Statistical Model	U	UNL	UNL	NL	N	N/R	N				
18504 ALEXIS CT	N/A	N N	N N	Unknown		Age of Home / Statistical Model	U	UNL	UNL	NL 	N	N/R	N				
3606 EDGEWATER DR 3801 EDGEWATER DR	N/A N/A	N P	N N	Unknown		Age of Home / Statistical Model Age of Home / Statistical Model	U II	LINI	LINI	NI.	N N	N/R N/R	N				
3814 EDGEWATER DR	N/A	N N	N .	Unknown		Age of Home / Statistical Model	U	UNL	UNL	NL	N	N/R	N				
3604 RIVER RD	N/A	N N	N	Unknown		Age of Home / Statistical Model	U	UNL	UNL	NL	N	N/R	N				
3713 EDGEWATER DR	N/A	N N	N	Unknown	1996	Age of Home / Statistical Model	U	UNL	UNL	NL	N	N/R	N				
3708 RIVER RD	N/A	N I	N	Unknown	1996	Age of Home / Statistical Model	U	UNL	UNL	NL	N	N/R	N				
18502 ALEXIS CT	N/A	N n	N	Unknown		Age of Home / Statistical Model	U	UNL	UNL	NL	N	N/R	N				
3810 EDGEWATER DR 3803 CARRINGTON DR	N/A N/A	N n	N N	Unknown		Age of Home / Statistical Model	U	UNL	UNL	NL NI	N N	N/R N/R	N				
3710 RIVER RD	N/A	N I	N	Unknown		Age of Home / Statistical Model Age of Home / Statistical Model	II	LINI	LINI	NI	N	N/R	N				
3806 CARRINGTON DR	N/A	N I	N .	Unknown		Age of Home / Statistical Model	U	UNL	UNL	NL	N	N/R	N				
3808 CARRINGTON DR	N/A	N N	N	Unknown	1998	Age of Home / Statistical Model	U	UNL	UNL	NL	N	N/R	N				
1 CARRINGTON CT	N/A	N N	N	Unknown	2001	Age of Home / Statistical Model	U	UNL	UNL	NL	N	N/R	N				
18311 CARRINGTON DR	N/A	N I	N	Unknown	1998	Age of Home / Statistical Model	U	UNL	UNL	NL	N	N/R	N				
3422 HICKORY LN	N/A	N N	N	Unknown		Age of Home / Statistical Model	U	UNL	UNL	NL	N	N/R	N				\vdash
17317 BURR OAK LN	N/A	N n	N	Unknown		Age of Home / Statistical Model	U 	UNL	UNL	NL 	N 	N/R	N				
3509 WOODWORTH PL 3513 WOODWORTH PL	N/A N/A	N P	N N	Unknown Unknown		Age of Home / Statistical Model Age of Home / Statistical Model	U	LINI	LINI	NL	N N	N/R N/R	N				
17304 CENTRAL PARK AVE	N/A	N I	N	Unknown		Age of Home / Statistical Model	IJ	UNI	UNL	NL	N	N/R	N				
3311 W 173RD ST	N/A	N N	N	Unknown		Age of Home / Statistical Model	U	UNL	UNL	NL	N	N/R	N				
17503 STONEBRIDGE DR	N/A	N	N	Unknown	1973	Age of Home / Statistical Model	U	UNL	UNL	NL	N	N/R	N				
17507 STONEBRIDGE DR	N/A	N N	N	Unknown	1971	Age of Home / Statistical Model	U	UNL	UNL	NL	N	N/R	N				
17505 STONEBRIDGE DR	N/A	N N	N	Unknown	1971	Age of Home / Statistical Model	U	UNL	UNL	NL	N	N/R	N				
3420 HICKORY LN	N/A	N N	N	Unknown		Age of Home / Statistical Model	U	U	UNL	U	N	N/R	N				
3214 WOODWORTH PL	N/A	N P	N	Unknown		Age of Home / Statistical Model	U	UNL	UNL	NL 	N 	N/R	N				
3201 WOODWORTH PL 17302 CENTRAL PARK AVE	N/A N/A	N n	N N	Unknown		Age of Home / Statistical Model Age of Home / Statistical Model	U	U	LINI	U	N	N/R	N				
17301 CENTRAL PARK AVE	N/A	N I	N N	Unknown		Age of Home / Statistical Model	U	UNI	UNL	NL	N	N/R	N				
3503 HAZEL LN	N/A	N I	N .	Unknown		Age of Home / Statistical Model	U	UNL	UNL	NL	N	N/R	N				
3505 HAZEL LN	N/A	N	N	Unknown	1963	Age of Home / Statistical Model	U	UNL	UNL	NL	N	N/R	N				
17308 CENTRAL PARK AVE	N/A	N N	N	Unknown	1964	Age of Home / Statistical Model	U	UNL	UNL	NL	N	N/R	N				
3319 W 173RD ST	N/A	N N	N	Unknown	1960	Age of Home / Statistical Model	U	U	UNL	U	N	N/R	N				
3302 HAZEL LN	N/A	N n	N	Unknown		Age of Home / Statistical Model	U	UNL	UNL	NL	N	N/R	N				
3414 HICKORY LN	N/A	N N	N	Unknown		Age of Home / Statistical Model	U 	U 	UNL	U 	N 	N/R	N				
3408 SEINE CT 18200 CHARLEMAGNE AVE	N/A N/A	N P	N N	Unknown Unknown		Age of Home / Statistical Model Age of Home / Statistical Model	U	UNL	UNL	NL	N	N/R N/R	N				
17213 CENTRAL PARK AVE	N/A	N I	N	Unknown		Age of Home / Statistical Model	IJ	UNL	UNL	NL	N	N/R	N				
3419 HICKORY LN	N/A	N N	N	Unknown		Age of Home / Statistical Model	U	UNL	UNL	NL	N	N/R	N				
3321 W 173RD ST	N/A	N N	N	Unknown	1960	Age of Home / Statistical Model	U	U	UNL	U	N	N/R	N				
3417 HICKORY LN	N/A	N N	N	Unknown		Age of Home / Statistical Model	U	UNL	UNL	NL	N	N/R	N				
17303 CENTRAL PARK AVE	N/A	N N	N	Unknown		Age of Home / Statistical Model	U	UNL	UNL	NL	N	N/R	N				
17318 CENTRAL PARK AVE	N/A	N I	N .	Unknown		Age of Home / Statistical Model	U	UNL	UNL	NL	N	N/R	N				
3424 HICKORY LN 3503 WOODWORTH PL	N/A N/A	N N	N N	Unknown Unknown		Age of Home / Statistical Model Age of Home / Statistical Model	U	UNL	UNL	NL	N N	N/R N/R	N				
3405 W 173RD ST	N/A N/A	N N	N	Unknown		Age of Home / Statistical Model	U	U	UNL	U	N	N/R	N				
17020 KEDZIE AVE	N/A	N N	N	Unknown		Age of Home / Statistical Model	U	U	UNL	U	N	N/R	N				
3319 CHESTNUT CT	N/A	N	N	Unknown		Age of Home / Statistical Model	U	UNL	UNL	NL	N	N/R	N				
3425 CHESTNUT DR	N/A	N N	N	Unknown	1968	Age of Home / Statistical Model	U	UNL	UNL	NL	N	N/R	N				
3419 HAZEL LN	N/A	N N	N	Unknown		Age of Home / Statistical Model	U	UNL	UNL	NL	N	N/R	N				
17307 CENTRAL PARK AVE	N/A	N N	N	Unknown		Age of Home / Statistical Model	U	UNL	UNL	NL 	N	N/R	N				
3416 HICKORY LN 3428 HICKORY LN	N/A N/A	N N	N N	Unknown Unknown		Age of Home / Statistical Model	U II	LINI	UNL	NI NI	N N	N/R N/R	N N				
3428 HICKORY LN 3502 HAZEL LN	N/A N/A	N N	N	Unknown		Age of Home / Statistical Model Age of Home / Statistical Model	U	UNL	UNL	NL	N	N/R N/R	N				
3317 BIRCHWOOD DR	N/A	N	N	Unknown		Age of Home / Statistical Model	U	UNL	UNL	NL	N	N/R	N				
3513 BIRCHWOOD DR	N/A	N N	N	Unknown		Age of Home / Statistical Model	U	UNL	UNL	NL	N	N/R	N				
17306 BURR OAK LN	N/A	N I	N	Unknown		Age of Home / Statistical Model	U	UNL	UNL	NL	N	N/R	N				
17215 SPRINGTIDE LN	N/A	N N	N	Unknown	1971	Age of Home / Statistical Model	U	UNL	UNL	NL	N	N/R	N				
3315 W 173RD ST	N/A	N	N	Unknown		Age of Home / Statistical Model	U	UNL	UNL	NL	N	N/R	N				
17316 CENTRAL PARK AVE	N/A	N	N	Unknown	1971	Age of Home / Statistical Model	U	UNL	UNL	NL	N	N/R	N		l .		<u>. </u>

Sanuica Address	Lead and Copper	Is this a high-risk			Year Customer	Source of Information Used for Service Line	Gooseneck/	PWS-Owned Service	Customer Side	Classification for	Was Galvanized Service Line Material		Was a Lead Service Line Previously Replaced at	Date Lead Service Line	Material of Service Line	Has the customer	Date of customer waiver or IDPH notification, if
Service Address	Sample site number.	Facility or Area?	Submitted Inventory	Installed	Side Service Line was Installed	Identification	Pigtail	Line Material	Service Line Material	Entire Serivice Line	ever downstream of Lead?	Service Line	this Location?	Replaced	Replacement	refused access to the property?	customer refused access to property
											Leau:						
3509 BIRCHWOOD DR	N/A	N	N	Unknown		Age of Home / Statistical Model	U	UNL	UNL	NL	N	N/R	N				
3511 BIRCHWOOD DR 3302 BIRCHWOOD DR	N/A N/A	N	N	Unknown		Age of Home / Statistical Model Age of Home / Statistical Model	U	UNL	UNL	NL NI	N	N/R N/R	N				
3313 BIRCHWOOD DR	N/A	N	N	Unknown		Age of Home / Statistical Model	U	UNL	UNL	NL	N	N/R	N				
3508 BIRCHWOOD DR	N/A	Υ	N	Unknown		Age of Home / Statistical Model	U	UNL	UNL	NL	N	N/R	N				
3510 BIRCHWOOD DR	N/A	N	N	Unknown	1971	Age of Home / Statistical Model	U	UNL	UNL	NL	N	N/R	N				
3419 BIRCHWOOD DR	N/A	N	N	Unknown		Age of Home / Statistical Model	U	UNL	UNL	NL	N	N/R	N				
3319 BIRCHWOOD DR	N/A	N	N	Unknown		Age of Home / Statistical Model	U	UNL	UNL	NL	N	N/R	N				
3501 CHESTNUT DR	N/A N/A	N	N	Unknown		Age of Home / Statistical Model Age of Home / Statistical Model	U	UNL	UNL	NL	N	N/R N/R	N				
3512 CHESTNUT DR 3514 CHESTNUT DR	N/A	N N	N	Unknown		Age of Home / Statistical Model	U II	LINI	LINI	NI.	N N	N/R	N				
3315 BIRCHWOOD DR	N/A	N	N	Unknown		Age of Home / Statistical Model	U	UNL	UNL	NL	N	N/R	N				
3304 TULIP DR	N/A	Υ	N	Unknown		Age of Home / Statistical Model	U	UNL	UNL	NL	N	N/R	N				
3413 CHESTNUT DR	N/A	N	N	Unknown	1968	Age of Home / Statistical Model	U	UNL	UNL	NL	N	N/R	N				
17005 ELM DR	N/A	N	N	Unknown		Age of Home / Statistical Model	U	UNL	UNL	NL	N	N/R	N				
3423 CHESTNUT DR	N/A	N	N	Unknown		Age of Home / Statistical Model	U	UNL	UNL	NL	N	N/R	N				
3510 CHESTNUT DR	N/A N/A	N	N	Unknown		Age of Home / Statistical Model	U	UNL	UNL	NL	N	N/R N/R	N				
3410 HICKORY LN 3211 OAK CT	N/A	N N	N	Unknown		Age of Home / Statistical Model Age of Home / Statistical Model	U II	u	UNL	II	N N	N/R	N				
3316 HAZEL LN	N/A	N	N	Unknown		Age of Home / Statistical Model	U	UNL	UNL	NL	N	N/R	N				
3426 WOODWORTH PL	N/A	N	N	Unknown	1962	Age of Home / Statistical Model	U	UNL	UNL	NL	N	N/R	N				
3512 HAZEL LN	N/A	N	N	Unknown	1963	Age of Home / Statistical Model	U	UNL	UNL	NL	N	N/R	N				
17209 SPRINGTIDE LN	N/A	N	N	Unknown		Age of Home / Statistical Model	U	UNL	UNL	NL	N	N/R	N				
3201 OAK CT	N/A	N	N	Unknown		Age of Home / Statistical Model	U	U	UNL	U	N	N/R	N				
3401 W 173RD ST 17217 SPRINGTIDE LN	N/A N/A	N	N	Unknown Unknown		Age of Home / Statistical Model Age of Home / Statistical Model	U	UNL	UNL	NL	N	N/R N/R	N				
17310 CENTRAL PARK AVE	N/A	N	N	Unknown		Age of Home / Statistical Model	U	UNI	UNL	NI.	N	N/R	N				
3313 MAPLE LN	N/A	N	N	Unknown		Age of Home / Statistical Model	U	UNL	UNL	NL	N	N/R	N				
3425 MAPLE LN	N/A	N	N	Unknown	1962	Age of Home / Statistical Model	U	UNL	UNL	NL	N	N/R	N				
3301 OAK ST	N/A	N	N	Unknown	1960	Age of Home / Statistical Model	U	U	UNL	U	N	N/R	N				
3510 MAPLE LN	N/A	N	N	Unknown		Age of Home / Statistical Model	U	UNL	UNL	NL	N	N/R	N				
3306 OAK ST	N/A	N	N	Unknown		Age of Home / Statistical Model	U 	U 	UNL	U 	N	N/R	N				
3512 MAPLE LN 3515 MAPLE LN	N/A N/A	N	N	Unknown Unknown		Age of Home / Statistical Model Age of Home / Statistical Model	U	LINI	UNL	NL NI	N	N/R N/R	N				
3526 MARSEILLE LN	N/A	N	N	Unknown		Age of Home / Statistical Model	U	UNL	UNL	NL	N	N/R	N				
3507 LAUREL LN	N/A	N	N	Unknown		Age of Home / Statistical Model	U	UNL	UNL	NL	N	N/R	N				
17010 ELM DR	N/A	N	N	Unknown	1966	Age of Home / Statistical Model	U	UNL	UNL	NL	N	N/R	N				
3205 OAK CT	N/A	N	N	Unknown		Age of Home / Statistical Model	U	UNL	UNL	NL	N	N/R	N				
3511 BORDEAUX CT	N/A	N	N	Unknown		Age of Home / Statistical Model	U	UNL	UNL	NL	N	N/R	N				
3505 LAUREL LN	N/A	N	N	Unknown		Age of Home / Statistical Model	U	UNL	UNL	NL	N 	N/R N/R	N				
17112 ELM DR 3517 MAPLE LN	N/A N/A	N	N N	Unknown		Age of Home / Statistical Model Age of Home / Statistical Model	U	UNL	UNL	NL NI	N	N/R	N				
17314 CENTRAL PARK AVE	N/A	N	N	Unknown		Age of Home / Statistical Model	U	UNL	UNL	NL	N	N/R	N				
3414 HAZEL LN	N/A	N	N	Unknown		Age of Home / Statistical Model	U	UNL	UNL	NL	N	N/R	N				
3307 OAK ST	N/A	N	N	Unknown	1960	Age of Home / Statistical Model	U	U	UNL	U	N	N/R	N				
3403 WOODWORTH PL	N/A	N	N	Unknown		Age of Home / Statistical Model	U	U	UNL	U	N	N/R	N				
3404 WOODWORTH PL	N/A	N	N	Unknown		Age of Home / Statistical Model	U	UNL	UNL	NL	N	N/R	N				
18102 ORLEANS DR 3406 WOODWORTH PL	N/A N/A	N	N	Unknown		Age of Home / Statistical Model Age of Home / Statistical Model	U II	UNL	UNL	NL NI	N	N/R N/R	N				
3209 W 172ND CT	N/A N/A	N	N	Unknown		Age of Home / Statistical Model Age of Home / Statistical Model	U	UNL	UNL	NL	N	N/R	N				
3307 MAPLE LN	N/A	N	N	Unknown		Age of Home / Statistical Model	U	UNL	UNL	NL	N	N/R	N				
3428 WOODWORTH PL	N/A	N	N	Unknown		Age of Home / Statistical Model	U	UNL	UNL	NL	N	N/R	N				
3216 WOODWORTH PL	N/A	N	N	Unknown	1960	Age of Home / Statistical Model	U	U	UNL	U	N	N/R	N				
3305 OAK ST	N/A	N	N	Unknown		Age of Home / Statistical Model	U	UNL	UNL	NL	N	N/R	N				
3309 OAK ST	N/A	N	N	Unknown		Age of Home / Statistical Model	U	U	UNL	U	N	N/R	N				
3417 HAZEL LN 3604 GLYNWOOD LN	N/A N/A	N	N	Unknown Unknown		Age of Home / Statistical Model Age of Home / Statistical Model	U	UNL	UNL	NL NI	N	N/R N/R	N				
3504 GLYNWOOD EN 3527 LAUREL LN	N/A	N	N	Unknown		Age of Home / Statistical Model	U	UNL	UNL	NL	N	N/R	N				
3514 MAPLE LN	N/A	N	N	Unknown		Age of Home / Statistical Model	U	UNL	UNL	NL	N	N/R	N				
3522 LAUREL LN	N/A	N	N	Unknown		Age of Home / Statistical Model	U	UNL	UNL	NL	N	N/R	N				
3314 LAUREL LN	N/A	N	N	Unknown		Age of Home / Statistical Model	U	UNL	UNL	NL	N	N/R	N				
3306 WOODWORTH PL	N/A	N	N	Unknown		Age of Home / Statistical Model	U	U	UNL	U	N	N/R	N				
3516 MAPLE LN	N/A	N	N	Unknown	1963	Age of Home / Statistical Model	U	UNL	UNL	NL	N	N/R	N				

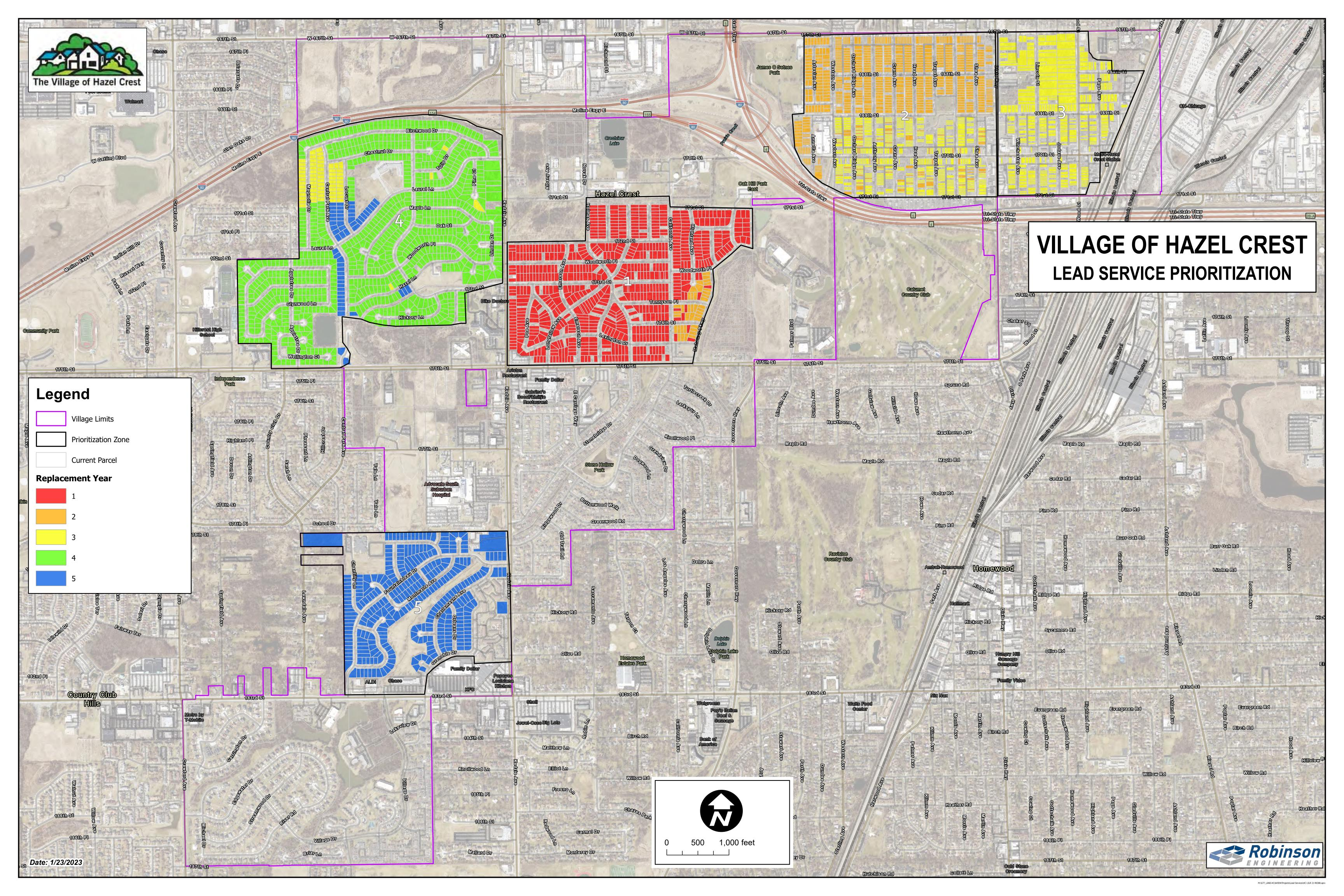
Service Address	Lead and Copper Sample site number.	Is this a high-risk Facility or Area?	Service Line Newly Yi Identified Since Last S Submitted Inventory			Source of Information Used for Service Line Identification	Gooseneck/ Pigtail	PWS-Owned Service Line Material	Customer Side Service Line Material	Classification for Entire Serivice Line	Was Galvanized Service Line Material ever downstream of Lead?		Was a Lead Service Line Previously Replaced at this Location?	Date Lead Service Line Replaced	Material of Service Line Replacement	Has the customer refused access to the property?	Date of customer waiver or IDPH notification, if customer refused access to property
3200 BIRCHWOOD DR	N/A	N	N U	Jnknown	1971	Age of Home / Statistical Model	U	UNL	UNL	NL	N	N/R	N				
3409 WOODWORTH PL	N/A	N	N U	Jnknown		Age of Home / Statistical Model	U	U	UNL	U	N	N/R	N				
17015 ELM DR	N/A	N		Jnknown		Age of Home / Statistical Model	U	UNL	UNL	NL 		N/R	N				
3511 MAPLE LN 3522 MAPLE LN	N/A N/A	N		Jnknown Jnknown		Age of Home / Statistical Model Age of Home / Statistical Model	U	UNL	UNL	NL	N N	N/R N/R	N N				
3218 MAPLE LN	N/A	N		Jnknown		Age of Home / Statistical Model	IJ	LINI	UNL	NI	N	N/R	N				
17005 LOCUST DR	N/A	N		Jnknown		Age of Home / Statistical Model	U	UNL	UNL	NL	N	N/R	N				
3506 MAPLE LN	N/A	N		Jnknown		Age of Home / Statistical Model	U	UNL	UNL	NL	N	N/R	N				
3509 MAPLE LN	N/A	N	N U	Jnknown	1961	Age of Home / Statistical Model	U	UNL	UNL	NL	N	N/R	N				
3303 OAK ST	N/A	N	N U	Jnknown	1960	Age of Home / Statistical Model	U	U	UNL	U	N	N/R	N				
3416 MAPLE LN	N/A	N	N U	Jnknown	1964	Age of Home / Statistical Model	U	UNL	UNL	NL	N	N/R	N				
17205 CENTRAL PARK AVE	N/A	N		Jnknown		Age of Home / Statistical Model	U	UNL	UNL	NL	N	N/R	N				
3311 OAK ST	N/A	N 		Jnknown		Age of Home / Statistical Model	U 	UNL	UNL	NL 	N 	N/R	N				
3525 LAUREL LN 3409 HAZEL LN	N/A N/A	N		Jnknown Jnknown		Age of Home / Statistical Model Age of Home / Statistical Model	U	UNL	UNL	NL	N	N/R N/R	N N				
3311 MAPLE LN	N/A	N		Jnknown		Age of Home / Statistical Model	U	UNI	UNL	NL	N	N/R	N N				
3502 MAPLE LN	N/A	N		Jnknown		Age of Home / Statistical Model	U	UNL	UNL	NL	N	N/R	N				
17008 KEDZIE AVE	N/A	N		Jnknown		Age of Home / Statistical Model	U	UNL	UNL	NL	N	N/R	N				
3307 LAUREL LN	N/A	N	N U	Jnknown	1968	Age of Home / Statistical Model	U	UNL	UNL	NL	N	N/R	N				
17118 ELM DR	N/A	N	N U	Jnknown	1962	Age of Home / Statistical Model	U	UNL	UNL	NL	N	N/R	N				
3315 MAPLE LN	N/A	N	N U	Jnknown	1961	Age of Home / Statistical Model	U	UNL	UNL	NL	N	N/R	N				
17114 ELM DR	N/A	N		Jnknown		Age of Home / Statistical Model	U	UNL	UNL	NL	N	N/R	N				
3207 OAK CT	N/A	N 		Jnknown		Age of Home / Statistical Model	U 	U 	UNL	U 	N 	N/R	N				
3501 WOODWORTH PL 3412 HAZEL LN	N/A N/A	N		Jnknown Jnknown		Age of Home / Statistical Model Age of Home / Statistical Model	U	UNL	UNL	NL	N	N/R N/R	N N				
17305 CENTRAL PARK AVE	N/A	N		Jnknown		Age of Home / Statistical Model	11	LINI	UNL	NI	N	N/R	N N				
3210 W 172ND CT	N/A	N		Jnknown		Age of Home / Statistical Model	U	UNL	UNL	NL	N	N/R	N .				
3302 WOODWORTH PL	N/A	N		Jnknown		Age of Home / Statistical Model	U	U	UNL	U	N	N/R	N				
3506 LAUREL LN	N/A	N	N U	Jnknown	1966	Age of Home / Statistical Model	U	UNL	UNL	NL	N	N/R	N				
17119 ELM DR	N/A	N	N U	Jnknown	1963	Age of Home / Statistical Model	U	UNL	UNL	NL	N	N/R	N				
3309 MAPLE LN	N/A	N	N U	Jnknown		Age of Home / Statistical Model	U	UNL	UNL	NL	N	N/R	N				
3207 MAPLE LN	N/A	N		Jnknown		Age of Home / Statistical Model	U	UNL	UNL	NL	N	N/R	N				
17537 STONEBRIDGE DR	N/A	N 		Jnknown 		Age of Home / Statistical Model	U 	UNL	UNL	NL 	N 	N/R	N				
3202 BIRCHWOOD DR 17000 KEDZIE AVE	N/A N/A	N		Jnknown Jnknown		Age of Home / Statistical Model Age of Home / Statistical Model	U	UNL	UNL	NL	N	N/R N/R	N N				
3206 MAPLE LN	N/A	N		Jnknown		Age of Home / Statistical Model	П	LINI	UNL	NI	N	N/R	N				
3210 MAPLE LN	N/A	N		Jnknown		Age of Home / Statistical Model	U	UNL	UNL	NL	N	N/R	N				
3208 MAPLE LN	N/A	N	N U	Jnknown	1974	Age of Home / Statistical Model	U	UNL	UNL	NL	N	N/R	N				
3212 MAPLE LN	N/A	N	N U	Jnknown	1962	Age of Home / Statistical Model	U	UNL	UNL	NL	N	N/R	N				
3204 BIRCHWOOD DR	N/A	N	N U	Jnknown	1971	Age of Home / Statistical Model	U	UNL	UNL	NL	N	N/R	N				
17601 STONEBRIDGE DR	N/A	N	N U	Jnknown		Age of Home / Statistical Model	U	UNL	UNL	NL	N	N/R	N				
3306 BIRCHWOOD DR	N/A	N		Jnknown		Age of Home / Statistical Model	U	UNL	UNL	NL 	N	N/R	N				
3423 HICKORY LN	N/A N/A	N		Jnknown		Age of Home / Statistical Model	U	UNL	UNL	NL	N	N/R N/R	N N				
17309 BURR OAK LN 3309 HICKORY LN	N/A N/A	N		Jnknown Jnknown		Age of Home / Statistical Model Age of Home / Statistical Model	IJ	U	UNL	U	N	N/R	N				
17315 BURR OAK LN	N/A	N		Jnknown		Age of Home / Statistical Model	U	UNL	UNL	NL	N	N/R	N				
17311 BURR OAK LN	N/A	N		Jnknown		Age of Home / Statistical Model	U	UNL	UNL	NL	N	N/R	N				
3507 BIRCHWOOD DR	N/A	N		Jnknown		Age of Home / Statistical Model	U	UNL	UNL	NL	N	N/R	N				
17308 BURR OAK LN	N/A	N	N U	Jnknown	1962	Age of Home / Statistical Model	U	UNL	UNL	NL	N	N/R	N				
3207 WOODWORTH PL	N/A	N	N U	Jnknown		Age of Home / Statistical Model	U	UNL	UNL	NL	N	N/R	N				
3211 WOODWORTH PL	N/A	N		Jnknown		Age of Home / Statistical Model	U	U	UNL	U	N	N/R	N				
3431 MAPLE LN	N/A	N		Jnknown		Age of Home / Statistical Model	U	UNL	UNL	NL 	N	N/R	N				
3303 TULIP DR 3302 TULIP DR	N/A N/A	N		Jnknown Jnknown		Age of Home / Statistical Model Age of Home / Statistical Model	II .	UNL	UNL	NI		N/R N/R	N N				
17211 ELM DR	N/A N/A	N		Jnknown		Age of Home / Statistical Model Age of Home / Statistical Model	U	UNL	UNL	NL	N	N/R	N .				
3503 BIRCHWOOD DR	N/A	N		Jnknown		Age of Home / Statistical Model	U	UNL	UNL	NL	N	N/R	N				
3505 BIRCHWOOD DR	N/A	Υ		Jnknown		Age of Home / Statistical Model	U	UNL	UNL	NL		N/R	N				
3316 CHESTNUT CT	N/A	N	N U	Jnknown		Age of Home / Statistical Model	U	UNL	UNL	NL	N	N/R	N				
3504 BIRCHWOOD DR	N/A	N	N U	Jnknown	1970	Age of Home / Statistical Model	U	UNL	UNL	NL	N	N/R	N				
3516 BIRCHWOOD DR	N/A	N	N U	Jnknown		Age of Home / Statistical Model	U	UNL	UNL	NL	N	N/R	N				
1 GRAYCOR DR	N/A	N		Jnknown		Age of Home	U	UNL	UNL	NL	N	N/R	N				
3502 BIRCHWOOD DR	N/A	N		Jnknown		Age of Home / Statistical Model	U	UNL	UNL	NL		N/R	N				
17007 PINE CT	N/A	N	N U	Jnknown	1966	Age of Home / Statistical Model	U	UNL	UNL	NL	N	N/R	N				

March Marc																	
Column			Is this a high-risk				Source of Information Used for Service Line	Gooseneck/	PWS-Owned Service			Was Galvanized Service Line Material			Date Lead Service Line	Material of Service Line	
March Marc	Service Address	Sample site number.	Facility or Area?	Identified Since Last Submitted Inventory	Service Line was Sid			-				ever downstream of					customer refused access
March Marc												Lead?					, .,,
March Marc	3501 BIRCHWOOD DR	N/A	N	N	Unknown	1971	Age of Home / Statistical Model	U	UNL	UNL	NL	N	N/R	N			
Process W. W. W. W. W. W. W.	3315 LAUREL LN	N/A	N	N	Unknown	1965	Age of Home / Statistical Model	U	UNL	UNL	NL	N	N/R	N			
March Marc			N	N				U 	UNL	OHE	NL	N 	,	N 			
March Marc			N	N			-	U	UNL	UNL	NL	N	,	N N			
March Marc		14.1	N	N N				IJ	UNL	UNL	NI.	N N	. 4, 1.	N N			
Second S		N/A	N	N			,	U	UNL	UNL	NL	N	N/R	N			
Description Process	3318 MAPLE LN	N/A	N	N	Unknown	1961	Age of Home / Statistical Model	U	UNL	UNL	NL	N	N/R	N			
Section Sect	3501 LAUREL LN	N/A	N	N	Unknown	1969	Age of Home / Statistical Model	U	UNL	UNL	NL	N	N/R	N			
March Marc			N	N				U	UNL	UNL	NL	N		N			
Marie Mari		.,,	N	N				U	UNL	UNL	NL	N 	,	N			
No. 19 1		.,	N N	N N			-	U	LINI	UNL	NL NI	N	,	N N			
STATEMENT Part Pa		14.1	N	N				U	UNL	UNL	NL	N	. 4, 1.	N			
March Marc		N/A	N	N			,	U	UNL	UNL	NL	N	N/R	N			
March Marc	3318 OAK ST	N/A	N	N	Unknown	1961	Age of Home / Statistical Model	U	UNL	UNL	NL	N	N/R	N			
Manual Content Manu	17000 PINE CT	N/A	N	N	Unknown	1968	Age of Home / Statistical Model	U	UNL	UNL	NL	N	N/R	N			
Second Configuration			N	N			,	U	UNL	UNL	NL	N		N			
Properties 19		.,,	N N	N .			•	U	UNL	UNL	NL	N	,	N N			
March Marc		•	N N	N N			· ·	U II	LINI	LINI	NI.	N	,	N N			
March Marc		14.1	N	N			6	U	UNL	UNL	NL	N	,	N			
Manual State Sta		N/A	N	N			,	U	UNL	UNL	NL	N	N/R	N			
March Marc	3316 OAK ST	N/A	N	N	Unknown	1961	Age of Home / Statistical Model	U	UNL	UNL	NL	N	N/R	N			
March Marc	3317 TULIP DR	N/A	N	N	Unknown	1966	Age of Home / Statistical Model	U	UNL	UNL	NL	N	N/R	N			
March Marc		,	N	N			,	U	UNL	UNL	NL	N	•	N			
		14.1	N N	N				U	UNL	UNL	NL	N	. 4, 1.	N N			
Description Process			N N	N N			•	U U	LINI	OTTE	NI NI	N N	,	N N			
Production Pro		-	N	N				U	UNL		NL	N	,	N			
100 100	3424 MAPLE LN	N/A	N	N	Unknown	1962	Age of Home / Statistical Model	U	UNL	UNL	NL	N	N/R	N			
Marie Mari	3220 LAUREL LN	N/A	N	N	Unknown	1964	Age of Home / Statistical Model	U	UNL	UNL	NL	N	N/R	N			
March Marc		N/A	N	N	Unknown		•	U	UNL	UNL	NL	N	N/R	N			
March Marc			N	N			,	U	UNL	UNL	NL	N		N			
March Marc		14.1	N	N				U	UNL	UNL	NL	N	. 4, 1.	N N			
10 10 10 10 10 10 10 10			N	N			,	IJ	UNL	OTTE	NI.	N N	,	N N			
128 128		N/A	N	N			-	U	UNL	UNL	NL	N	N/R	N			
1000 10000 10000 10000 10000 10000 10000 1	3314 OAK ST	N/A	N	N	Unknown	1961	Age of Home / Statistical Model	U	UNL	UNL	NL	N	N/R	N			
13.13 LULIP B	3218 LAUREL LN	N/A	N	N	Unknown	1964	Age of Home / Statistical Model	U	UNL	UNL	NL	N	N/R	N			
1956 1967 1976		N/A	N	N			•	U	UNL	UNL	NL	N	N/R	N			
1920 1920		,	N	N				U	UNL	UNL	NL	N	•	N			
1000 EMD R		14.1	N	N				U II	UNL	UNL	NI.	N	•	N N			
220 MAPLE IN N/A N N Unknown 1962 Age of Home / Statistical Model U UNL UNL NL N N/R N N N Unknown 1964 Age of Home / Statistical Model U UNL UNL UNL NL N N/R N N N N N N N N N			N	N				U	0.12		NL	N	,	N			
300 MAPLE IN N/A N N Unknown 1962 Age of Home / Statistical Model U UNL UNL UNL N N/R N N N/R N N N N/R N N N N/R N N N N/R N		-	N	N			_	U	UNL		NL	N	,	N			
333 OAK ST N/A N N Unknown 1961. Age of Home / Statistical Model U UNL UNL NL N N/R N N N/R N N N Unknown 1962. Age of Home / Statistical Model U UNL UNL NL N N N/R N N N N N Unknown 1962. Age of Home / Statistical Model U UNL UNL NL N N N/R N N N N N Unknown 1961. Age of Home / Statistical Model U UNL UNL NL N N N/R N N N N N Unknown 1961. Age of Home / Statistical Model U UNL UNL NL N N N/R N N N N Unknown 1961. Age of Home / Statistical Model U UNL UNL NL N N N/R N N N N N N Unknown 1961. Age of Home / Statistical Model U UNL UNL NL N N N/R N N N N N N Unknown 1961. Age of Home / Statistical Model U UNL UNL NL N N N/R N N N N N N N Unknown 1961. Age of Home / Statistical Model U UNL UNL NL N N N/R N N N N N N N N N N N N N N N N	3318 LAUREL LN	N/A	N	N	Unknown	1964	Age of Home / Statistical Model	U	UNL	UNL	NL	N	N/R	N			
331 CAX.5T N/A N N N Unknown 1962 Age of Home / Statistical Model U UNL UNL NL N N N/R N N N N Unknown 1964 Age of Home / Statistical Model U UNL UNL NL N N N/R N N N N N N N Unknown 1961 Age of Home / Statistical Model U UNL UNL NL N N N N/R N N N N N N N N N N N N N N N		N/A	N	N	Unknown			U	UNL	UNL	NL	N	N/R	N			
331 LAURELLN N/A N N N N N N N N N N N N N N N N N		1.7, 1	N	N				U	UNL	UNL	NL	N	,	N			
17113 ELM DR N,/A N N N Unknown 1961 Age of Home / Statistical Model U UNL UNL NL N N/R N N N N N N N N N N N N N N N N N		.,,	N	N N				U	0.12		NL	N	,	N N			
315 OAK ST N/A N N N Unknown 1961 Age of Home / Statistical Model U UNL UNL NL NL N N/R N N N/R N N N Unknown 1967 Age of Home / Statistical Model U UNL UNL NL NL N N/R N N N N N N Unknown 1967 Age of Home / Statistical Model U UNL UNL NL NL N N/R N N N N N N Unknown 1966 Age of Home / Statistical Model U UNL UNL NL NL N N/R N N N N N N Unknown 1966 Age of Home / Statistical Model U UNL UNL NL N N N/R N N N N N N N N N N N N N N N N		1.7, 1	N	N				U II	ONL	OTTE	NI.	N	•	N N			
17211 CENTRAL PARK AVE N/A N N N Unknown 1967 Age of Home / Statistical Model U UNL NL NL NL N N/R N N N/R N N N N N Unknown 1967 Age of Home / Statistical Model U UNL NL NL NL N N/R N N N/R N N N N/R N N N N N N N Unknown 1966 Age of Home / Statistical Model U UNL UNL NL NL N N/R N N N/R N N N N N N Unknown 1966 Age of Home / Statistical Model U UNL UNL NL NL N N/R N N N/R N N N N N N Unknown 1966 Age of Home / Statistical Model U UNL UNL NL NL N N/R N N N/R N N N N N N Unknown 1966 Age of Home / Statistical Model U UNL UNL NL NL N N/R N N N/R N N N/R N N N N N N N Unknown 1967 Age of Home / Statistical Model U UNL NL NL NL N N/R N N N N		.,,	N	N				U	ONE	OTTE	NL	N	,	N			
17016 PINE CT N/A N N N Unknown 1967 Age of Home / Statistical Model U UNL UNL NL N N/R N N/R N N N Unknown 1966 Age of Home / Statistical Model U UNL UNL NL N N N/R N N N N Unknown 1966 Age of Home / Statistical Model U UNL NL NL N N N/R N N N N N Unknown 1966 Age of Home / Statistical Model U UNL NL NL N N N/R N N N N N N N N N N N N N N N N			N	N			-	U	0.12		NL	N	,	N			
17207 CENTRAL PARK AVE N/A N N N Unknown 1966 Age of Home / Statistical Model U UNL UNL NL NL N N/R N N/R N N N N N/R N N N N/R N N N/R N N N N		N/A	N	N				U	UNL	UNL	NL	N	N/R	N			
3513 LAUREL LN N/A N N Unknown 1967 Age of Home / Statistical Model U UNL UNL N N/R N N N N Unknown 1961 Age of Home / Statistical Model U UNL UNL N N/R N	3521 LAUREL LN	N/A	N	N	Unknown			U	UNL	UNL	NL	N	N/R	N			
319 OAK ST N/A N N Unknown 1961 Age of Home / Statistical Model U UNL UNL NL N N/R N N N/R		•	N	N				U	UNL	UNL	NL	N	•	N			
3207 W 172ND CT N/A N N Unknown 1970 Age of Home / Statistical Model U UNL UNL N N/R N N N Unknown 1969 Age of Home / Statistical Model U UNL UNL N N/R N N N Unknown 1960 Age of Home / Statistical Model U U UNL UNL N N/R N <td></td> <td></td> <td>N</td> <td>N</td> <td></td> <td></td> <td></td> <td>U</td> <td>ONE</td> <td>OTTE</td> <td>NL</td> <td>N</td> <td></td> <td>N</td> <td></td> <td></td> <td></td>			N	N				U	ONE	OTTE	NL	N		N			
3208 W 172ND CT N/A N N Unknown 1969 Age of Home / Statistical Model U UNL NL N N/R N N N Unknown 1960 Age of Home / Statistical Model U U UNL UNL N N/R N N		14,11	N	N				U	UNL	UNL	NL	N	,	N			
3205 MAPLE LN N/A N N Unknown 1960 Age of Home / Statistical Model U U U UNL U N N/R N		,	N	N				U II	LINI	LINI	NI NI	N N	,	N N			
		,	N	N				U	U	UNL	U	N	,	N			
	3418 MAPLE LN	N/A	N	N				U	UNL	UNL	NL	N		N			

Service Address	Lead and Copper Sample site number.	Is this a high-risk Facility or Area?	Service Line Newly Identified Since Last Submitted Inventory	Year PWS-Owned Service Line was Installed	Year Customer Side Service Line was Installed	Source of Information Used for Service Line Identification	Gooseneck/ Pigtail	PWS-Owned Service Line Material	Customer Side Service Line Material	Classification for Entire Serivice Line	Was Galvanized Service Line Material ever downstream of Lead?	Date Customer Notified of Lead Service Line	Was a Lead Service Line Previously Replaced at this Location?	Date Lead Service Line Replaced	Material of Service Line Replacement	Has the customer refused access to the property?	Date of customer waiver or IDPH notification, if customer refused access to property
3430 WOODWORTH PL	N/A	N	N	Unknown	1964	Age of Home / Statistical Model	U	UNL	UNL	NL	N	N/R	N				
3304 OAK ST	N/A	N	N	Unknown	1962	Age of Home / Statistical Model	U	UNL	UNL	NL	N	N/R	N				
17004 KEDZIE AVE	N/A	N	N	Unknown	1888	Age of Home / Statistical Model	U	U	UNL	U	N	N/R	N				
3300 OAK ST	N/A	N	N	Unknown	1960	Age of Home / Statistical Model	U	U	UNL	U	N	N/R	N				
17109 LOCUST DR	N/A	N	N	Unknown	1967	Age of Home / Statistical Model	U	UNL	UNL	NL	N	N/R	N				
3302 OAK ST	N/A	N	N	Unknown	1961	Age of Home / Statistical Model	U	UNL	UNL	NL	N	N/R	N				
17109 LINDEN DR	N/A	N	N	Unknown	1975	Age of Home / Statistical Model	U	UNL	UNL	NL	N	N/R	N				
3304 LAUREL LN	N/A	N	N	Unknown	1965	Age of Home / Statistical Model	U	UNL	UNL	NL	N	N/R	N				
17111 ELM DR	N/A	N	N	Unknown	1961	Age of Home / Statistical Model	U	UNL	UNL	NL	N	N/R	N				

Appendix 3 Building Age Map





Appendix 4 Water Rates



Sec. 29-39. - Generally.

- (a) Reasonable charges, as hereinafter provided for, shall be made as follows:
 - (1) Use and service charge. A charge shall be made for the use and service of the combined waterworks and sewerage system of the village which, taken together with all other such use and service charges, shall be sufficient to pay the costs, maintenance, operation, depreciation and principal and interest on any revenue bond that may be issued by the village for the construction, installation, repair and improvement of the combined system.
 - (2) Connection charge. A charge shall be made at the time of the initial connection of the building to the combined system, or at the time of any connection thereafter which places a larger demand upon the system.
 - (3) Construction water use charge. A charge shall be made for the use of water during the construction of any building or other improvement.
 - (4) Storm sewer connection charge. A charge shall be made for the connection of any building to a storm drain or storm sewer.
 - (5) Refuse charge. A charge shall be made for garbage and collection services provided to single-family residences by the village's waste hauler contractor.
- (b) All charges provided for herein shall be cumulative.

(Code 1956, § 13.01; Ord. No. 13-1961, 12-26-61; Ord. No. 30-1976, § 1, 9-14-76; Ord. No. 02-2006, § 1, 1-17-06)

Sec. 29-40. - Use and service charges established.

The following rates and charges are hereby established for the use of and for the service supplied by the combined waterworks and sewerage system of the village, effective the first billing period for each user which starts on or after November 13, 2007, thereafter based on the amount of water consumed as shown by water meters:

INSIDE CORPORATE LIMITS

Combined water and sewer service:

Per 1,000 gallons\$ 7.126

Minimum charge per billing cycle (3,000 gallons or less during billing cycle)25.00

Water service only:

Per 1,000 gallons7.126

Minimum charge per billing cycle (3,000 gallons or less during billing cycle)25.00

Sewerage service only:

The rate for sewerage service only shall be ten dollars and fifty cents (\$10.50) per quarter for each connection to the sewer system. In cases where the character of sewage from an individual plant, building or premises is such as to impose a burden upon the system in addition to the burden imposed by the average flow of sewage, the president and board of trustees shall enter into separate contracts with such industrial plants for special rates and charges where the particular circumstances render the regular sewerage rates inadequate or unjust.

Multiple dwelling units:

Apartment houses or multiple units may be served through one (1) meter. In such cases, the rates and charges above shall be multiplied by the number of individual dwelling units therein. For the purposes of this section, an "apartment" is defined as a portion of a building consisting of two (2) or more rooms equipped for living purposes.

OUTSIDE CORPORATE LIMITS

Users of the combined waterworks and sewerage system, of either the water or the sewer facilities of the village, which are located outside the corporate limits of the village shall have fifty (50) per cent added to their bill for the type of service as set out above.

(Code 1956, § 13.09; Ord. No. 13-1961, 12-26-61; Ord. No. 3-1970, § 1, 3-24-70; Ord. No. 9-1973, § 1; Ord. No. 2-1974, § 1, 1-8-74; Ord. No. 21-1974, § A, 7-9-74; Ord. No. 12-1975, § 1, 4-13-75; Ord. No. 39-1975, § 1, 10-28-75; Ord. No. 30-1976, § 2, 9-14-76; Ord. No. 39-1979, § 1, 9-25-79; Ord. No. 1-1981, § 1, 1-13-81; Ord. No. 8-1984, § 1, 4-10-84; Ord. No. 11-1985, § 1, 4-23-85; Ord. No. 13-1988, § 1, 4-12-88; Ord. No. 16-1989, § 1, 5-9-89; Ord. No. 15-991, § 1, 8-13-91; Ord. No. 2-1992, § 1, 5-12-92; Ord. No. 1-1997, § 1, 1-14-97; Ord. No. 6-2003, § 1, 4-22-03; Ord. No. 23-2007, § 1, 11-13-07; Ord. No. 03-2010, § 1, 4-13-10)

Sec. 29-40.1. - Garbage collection and disposal.

The following rates and charges are hereby established for garbage collection and disposal services provided to single-family residential customers by the village's contracted waste hauler shall be fifty-one dollars and seventy-five cents (\$51.75) per quarter (forty-three dollars and fifty cents (\$43.50) for residents sixty-five (65) years or older). For the period of October 1, 2006, to September 30, 2010, annual increases will be three (3) percent per year.

(Ord. No. 02-2006, § 2, 1-17-06)

Sec. 29-41. - Deposit to secure payment of bills.

The following sums shall be deposited with the village as security for payment for the water and/or single-family refuse service: *Water User Deposits*

- (1) Owner of single-family non-owner-occupied residential units\$300.00
- (2) Owners of multifamily residential units for each separate meter300.00*
 - * If one meter serves a multifamily residential property, the deposit is only \$300.00.
- (3) Commercial (lease, rent, own):
 - (a) Projected use 5,000 gpm to 19,000 gpm100.00
 - (b) Projected use 20,000 gpm to 70,000 gpm200.00
 - (c) Projected use 70,000 gpm and over300.00
- (4) Industrial (lease, rent, own):
 - (a) Projected use 5,000 gpm to 19,000 gpm100.00
 - (b) Projected use 20,000 gpm to 70,000 gpm200.00
 - (c) Projected use 70,000 gpm and over (minimum, depending on use of business)300.00

The deposit must be maintained at all times. In the event that a deduction is made by the village to pay for any unpaid service charge, the depositor shall remit to the village the amount so deducted from the initial deposit. The deposit, or so much thereof as remains after deducting any unpaid service charge, will be refunded to the depositor when the village has received notice to discontinue water service and has conducted final reading procedures.

(Code 1956, § 13.09; Ord. No. 1-1958, § 1, 1-28-58; Ord. No. 13-1961, 12-26-61; Ord. No. 12-1983 § 1, 7-12-83; Ord. No. 7-1985, § 1, 3-12-85; Ord. No. 40-1988, § 1, 10-11-88; Ord. No. 9-1994, § 1, 1-25-94; Ord. No. 35-1995, § 1, 12-12-95; Ord. No. 02-2006, § 3, 4, 1-17-06)

Sec. 29-42. - Connection charges; construction water use charge; storm sewer connection fee; performance bond.

- (a) Connection charge: At the time a water and sewer permit is applied for the applicant shall pay to the village a connection charge, consisting of a system-development charge, and where applicable, additional connection charges as follows:
 - (1) System-development charge: A system-development charge for each water service connection and for each sanitary sewer service connection shall be made, based upon the following:

For the purposes of determining the cost of connection to the water system, the size of the connection shall be determined by the diameter of the service line at the connection to the village watermain. If any building or other structure should have more than one (1) service line entering the building or structure, a separate system-development charge shall be made for each line.

Diameter of Water	Water System-
Pipe (in Inches)	Development Charge
3/4	\$ 321.00
1	409.00
1¼	467.00
1½	526.00
2	847.00
2½	2,015.00
3	3,212.00
3½	3,592.00
4	4,088.00

5	5,052.00
6	6,132.00
8	8,486.00
10	11,972.00
12	17,812.00

For the purposes of determining the cost of the water meter charge, the size of the connection shall be determined by the nominal diameter of the water meter installed in the building. If any building or other structure should have more than one (1) service line entering the building or structure, a separate water meter charge shall be made for each meter installed.

Pipe Diameter of Water Meter (in Inches)	Water Meter Charge
5/8 × ¾	\$ 115.00
3/4	146.00
1	178.00
1½	368.00
2	1,222.00
3	1,592.00
4	2,552.00
6	4,438.00
8	4,568.00
10	6,373.00

12	7,469.00

For the purposes of determining the cost of the connection to the sewer system, the size of the connection shall be determined by the nominal diameter of the water meter installed in the building. If any building or other structure should have more than one (1) service line entering the building or structure, a separate water meter charge shall be made for each meter installed.

Pipe Diameter of Water Meter (in Inches)	Sewer System- Development Charge
5/8 × ¾	\$ 165.00
3/4	182.00
1	231.00
1½	297.00
2	479.00
3	1,815.00
4	2,310.00
6	2,855.00
8	3,465.00
10	4,785.00
12	6,765.00

(2) Additional connection charge: The following additional connection charges shall be made for each respective service:

Apartment building—For each separate apartment or dwelling unit contained therein in excess of one (1):

Water\$285.00

Sanitary sewer90.00

Hotel and motel building—For each lodging room or unit contained therein in excess of four (4):

Water\$140.00

Sanitary sewer45.00

Dormitory building—For each separate room or unit for occupancy by not more than two (2) persons contained therein in excess of eight (8):

Water\$55.00

Sanitary sewer18.00

Combined commercial and residential building—For each separate apartment or dwelling unit contained therein:

Water\$285.00

Sanitary sewer90.00

- (b) Construction water use chart:
 - (1) New construction, single-family: At the time an application for a building permit is submitted, the applicant shall pay to the village a construction water use charge in the amount of eighty dollars (\$80.00).
 - (2) *Multifamily:* At the time an application for a building permit is submitted, the applicant shall pay to the village a construction water use charge as set below:

No. of Units Construction Water

2\$ 80.00

3100.00

4120.00

5140.00

6160.00

7180.00

8200.00

9220.00

10240.00

For each unit in excess of ten (10), twenty dollars (\$20.00) per unit.

- (3) Remodeling: At the time an application for a building permit is submitted and prior to the installation of a water meter, the applicant shall pay a construction water use charge in the amount of eighty dollars (\$80.00).
- (4) Commercial: At the time an application for a building permit is submitted, the applicant shall pay a construction water use charge as determined by the director of public works.
- (c) Storm sewer connection fee:

- (1) New construction: At the time an application for a building permit is submitted, the applicant shall pay to the village a storm sewer connection fee of seventy-five dollars (\$75.00).
- (d) Alternate connection charge for water service only:
 - (1) New connections: In the event that no sanitary sewer service is available to the building for which a building permit is applied, but water service is available, the applicant shall pay to the village at the time the permit is applied for, the appropriate water service connection fee(s) set forth in subparagraph (a)(1) above. At the time sanitary sewer service is made available to such building, the owners thereof shall make application to the village for connection to such service, with such application as set forth in subparagraph (a)(1) above.
- (e) Alternate connection charge for sewer service only:
 - (1) New connections: In the event that no water service is available to the building for which a building permit is applied, but sanitary sewer service is available, the applicant shall pay to the village at the time the permit is applied for, the appropriate sanitary sewer service connection fee(s) set forth in subparagraph (a)(1) above. At the time water service is made available to such building, the owners thereof shall make application to the village for connection to such service, with such application as set forth in subparagraph (a)(1) above.

(f) Performance bond:

- (1) Surety bond: At the time a building permit is applied for, the applicant will deliver to the village a performance bond as hereinafter prescribed, when, in the opinion of the director of public works, the connection to the water service, sanitary sewer or storm sewer will require disturbing the condition of any village property. The bond shall be in the penal sum of not less than ten thousand dollars (\$10,000.00). The principal on such bond shall be the applicant for the building permit. The surety shall be a company authorized to do such business in the State of Illinois, and the obligee shall be the Village of Hazel Crest. The condition of such bond shall be that the obligor shall (or in default thereof, the surety shall) upon completion of the connection, restore the public property to the condition it was in prior to the installation of the connections. Other conditions and the form of such bond shall be as the director of public works may reasonably require.
- (2) Alternative cash bond: In the alternative, the applicant may post a cash bond with the village in the amount of not less than five hundred dollars (\$500.00) which will be returned to the applicant upon completion of the connection and restoration of the public property as herein required. In the event of the default of the applicant so to restore the public property, the village may, without [any] further notice to the applicant than this section of the Village Code, use any or all of such cash deposit to reimburse itself for restoring the property, or to pay others to do so. Any amount of such cash bond in excess of the cost to the village of such restoration shall be returned to the applicant upon completion of the restoration.

(Ord. No. 6-1973, § 4, 3-13-73; Ord. No. 6-1974, 1-22-74; Ord. No. 30-1976, § 3, 9-14-76; Ord. No. 5-1981, § 1, 1-27-81; Ord. No. 20-1987, § 1, 10-13-87; Ord. No. 34-1995, § 1, 11-28-95; Ord. No. 05-2007, § 12, 3-27-07)

Sec. 29-43. - Payment of charges; billing; discontinuance of service; hearing officer.

- (a) Rates and charges for refuse, water and sewer service shall be payable quarterly.
- (b) All bills for service shall be rendered on a quarterly basis and are to be mailed such that they will be reasonably expected to be received by the party or parties responsible for payment of the first day on which mail is delivered in the month following the close of the billing period. Bills are payable not later than the close of business on the fifteenth day of each month, Sundays and holidays excluded. If payment of the full amount of the bill is not made within such period, a penalty of ten (10) per cent of the amount of the bill shall be added thereto.

- (c) In the event the charges for service are not paid within twenty-one (21) days after rendition of the bill therefor, such charges shall be deemed delinquent, and thereafter such delinquencies shall constitute liens upon the real estate for which the service is supplied. The village collector is hereby authorized and directed to file sworn statements showing such delinquencies in the office of the recorder of deeds of Cook County, Illinois.
- (d) If the charges for such services are not paid within twenty-one (21) days after the rendition of the bill therefor, the village manager shall cause written notice of delinquency and termination to be served upon the party or parties responsible for the payment of the same, advising the party that the party's water account is delinquent and that water service will be terminated for nonpayment, unless payment is made, and the date of termination, which date shall be not less than ten (10) days from the date of notice. Such notice shall be served either personally or by mail, postage prepaid. Such notice shall also advise the party that (s)he may request a pretermination hearing to determine whether such charges are correct and whether service should be terminated for failure to pay such charges. If such party requests a hearing one will be conducted by a hearing officer. The village manager shall appoint the hearing officer who may be an employee of the village. The hearing shall be public and informal and the hearing officer shall take evidence only concerning the accuracy of the charges. At the close of the hearing, the hearing officer shall decide whether service should be terminated or not. If the hearing officer determines that service shall be terminated, (s)he shall so notify the party and instruct the director of public works to terminate service not earlier than three (3) days after the date of the hearing. A copy of such instruction to terminate service shall be delivered personally, or sent by first class mail, postage prepaid, upon the party or parties responsible for the payment of the delinquent charges.
- (e) In the event that delinquent charges are for services rendered to a multiunit building served by a common meter, and the occupants of such building are not directly responsible for the payment of such charges to the village, the village manager shall send copies of the notice provided in subparagraph (d) of this section to each of the units of such building. In addition, the village manager shall send written notice by first class mail, postage prepaid, to each of the occupants of such building. Such notice shall include the following:
 - (1) The amount of the delinquent charges.
 - (2) The statement that service may be terminated, following the hearing provided in subparagraph (d) of this section, if the charges are not paid.
 - (3) The statement that the tenant may pay the village the entire amount due and deduct such amount from his rent, or, in the alternative, petition the circuit court of Cook County for the appointment of a receiver for the building.
 - (4) The name and telephone number of any agency located in the village that offers free legal services.

Upon receipt of payment of the entire amount due, the village shall restore water service to the building if it was terminated prior to the receipt of payment.

- (f) The village manager shall appoint a hearing officer to be responsible for settling water billing, delinquent water billing and water usage disputes.
- (g) In the event of rental dwellings, both the landlord and tenant are responsible parties for the payment of all charges. No service shall be provided upon a change of tenancy or change of ownership of a rental dwelling until such time as water bills for the premises are paid in full. Landlord shall have the right to challenge charges in the manner provided by law.

(Code 1956, § 13.10; Ord. No. 13-1961, 12-26-61; Ord. No. 39-1975, § 2, 10-28-75; Ord. No. 5-1982, §§ 1, 2, 3-23-82; Ord. No. 21-1985, § 1, 10-22-85; Ord. No. 13-1991, § 1, 7-23-91; Ord. No. 9-1994, § 2, 1-25-94; Ord. No. 02-2006, § 5, 1-17-06; Ord. No. 19-2008, § 1, 8-12-08)

It is hereby made the duty of the village collector to render bills for refuse, water and sewer service and for all rates and charges in connection therewith and to collect all moneys due thereon.

(Code 1956, § 13.11; Ord. No. 13-1961, 12-26-61; Ord. No. 02-2006, § 6, 1-17-06)

Sec. 29-45. - Payment of receipts.

All revenues and moneys derived from the operation of the combined waterworks and sewerage system of the village shall be held by the village collector separate and apart from any private funds and apart from all other funds of the village, which moneys without any deductions whatever, shall be delivered to the village treasurer not later than ten (10) days after receipt thereof, or at such more frequent intervals as may from time to time be directed by the president and board of trustees of the village.

(Code 1956, § 13.12; Ord. No. 13-1961, 12-26-61)

Sec. 29-46. - Waterworks and sewerage fund.

The village treasurer shall receive all revenues from the combined waterworks and sewerage system and all other funds and moneys incident to the operation of such system as the same may be delivered to him, and deposit them in a separate fund designated as the "Waterworks and Sewerage Fund of the Village of Hazel Crest." The treasurer shall administer and distribute such funds as directed in the Waterworks and Sewerage Revenue Bond Ordinance passed on January 12, 1954, and in every respect in the manner provided by the provisions of article 62 of the "Revised Cities and Villages Act," effective January 1, 1942, and all laws amendatory thereof and supplementary thereto.

(Code 1956, § 13.13; Ord. No. 13-1961, 12-26-61)

Sec. 29-47. - Free service prohibited; meters.

No free service of the combined waterworks and sewerage system of the village shall be furnished to any person, firm, organization or corporation, public or private. Every user of the combined waterworks and sewerage system of the village shall have a metered water connection to such system.

(Code 1956, § 13.14; Ord. No. 13-1961, 12-26-61)

Sec. 29-48. - Books of account.

The village treasurer shall establish a proper system of accounts and shall keep proper books, records and accounts in which complete and correct entries shall be made of all transactions relative to the combined waterworks and sewerage system, and annually at regular intervals he shall cause to be made an audit by an independent auditing concern of the books to show the receipts and disbursements of the combined waterworks and sewerage system of the village.

(Code 1956, § 13.15; Ord. No. 13-1961, 12-26-61)

Sec. 29-49. - Automatic adjustment.

The charges set forth in section 29-40 shall automatically increase in an amount equal to any increase charged to the Village of Hazel Crest by any supplier of water. Said increase shall go into effect at the first billing cycle after the village receives notice of such increase.

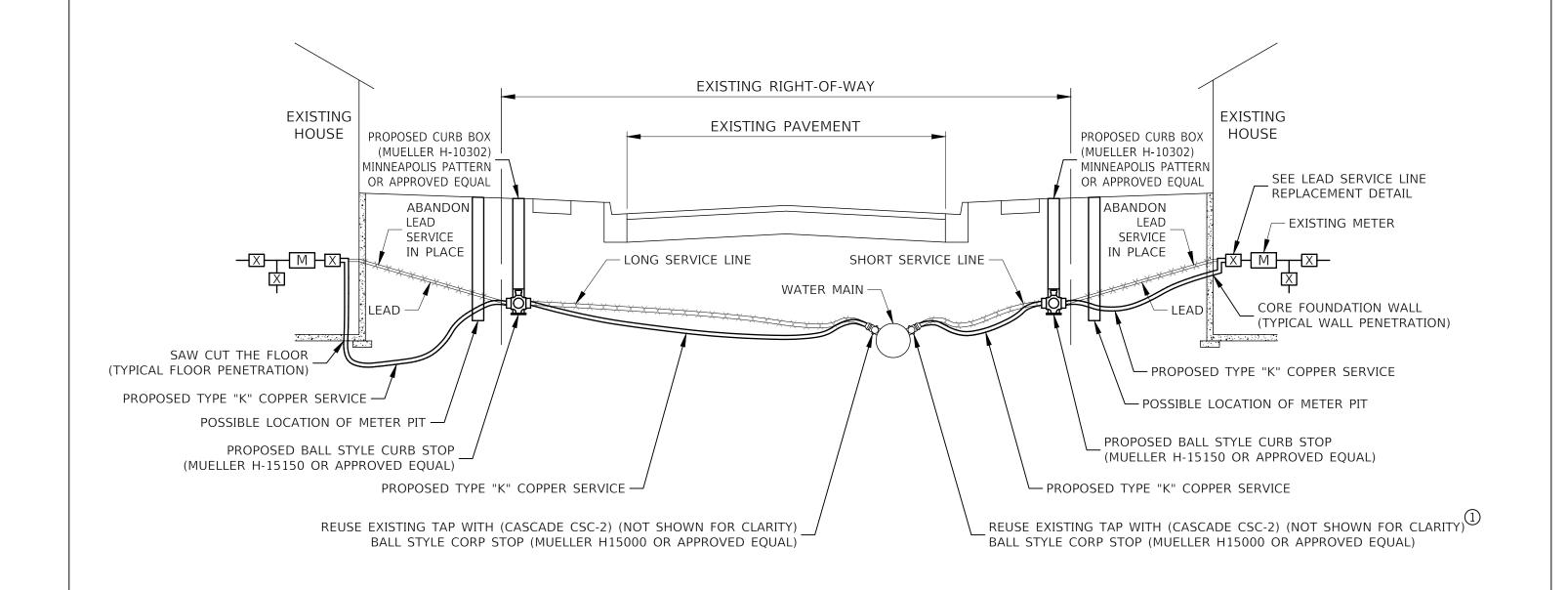
(Ord. No. 03-2006, § 1, 1-31-06)

Editor's note— Section 1 of Ord. No. 03-2006, added provisions designated as § 29-48. Inasmuch as there already exists a section so designated, to avoid duplication of numbers, said provisions have been redesignated as § 29-49.

Secs. 29-50—29-52. - Reserved.

Appendix 5 LSLR Details

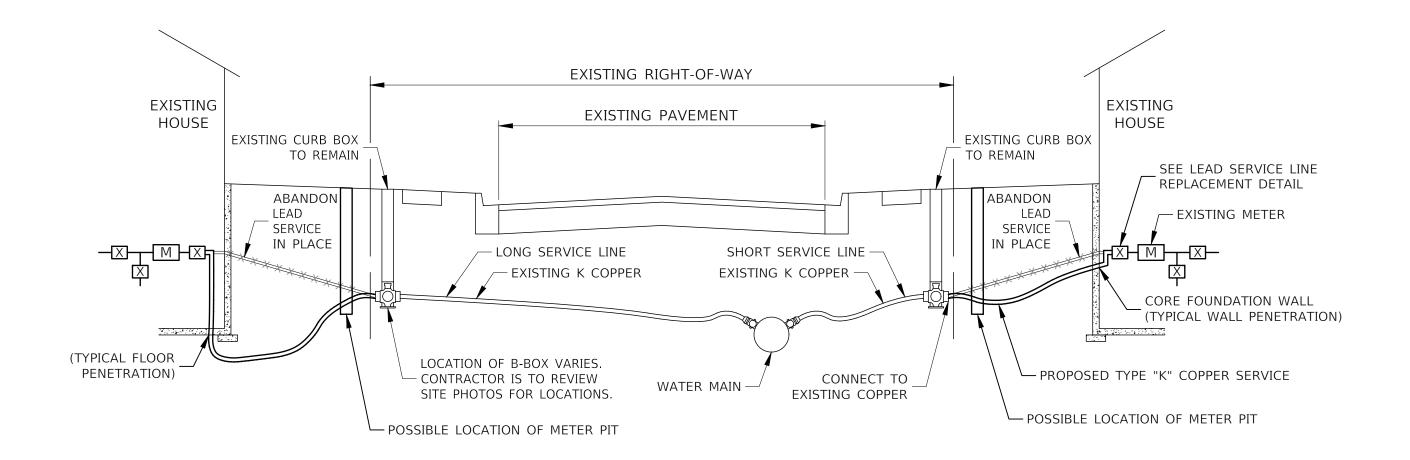




NOTE:
SEE SPECIFICATIONS FOR WATER MAIN TAPPING.

FULL LEAD WATER SERVICE REPLACEMENT (COPPER)



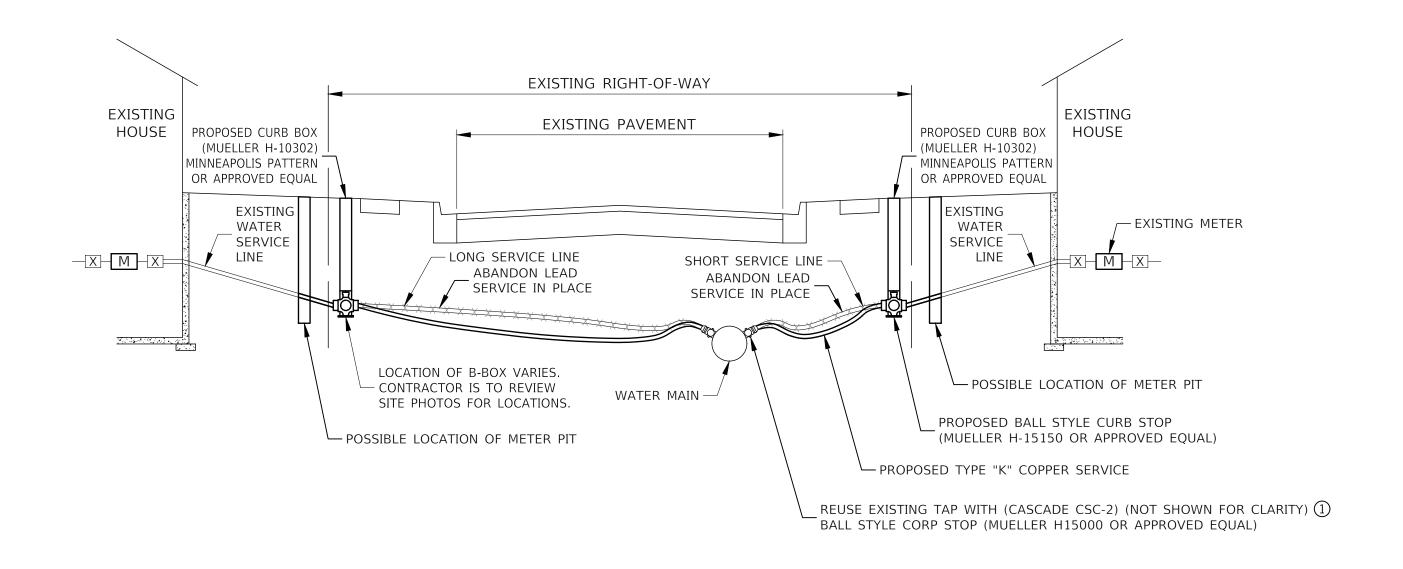


NOTE:

① ONLY CURB BOXES THAT ARE NOT FUNCTIONING ARE TO BE REPLACED PER THE SPECIAL PROVISIONS. ANY CURB BOXES THAT ARE BURIED SHALL BE ADJUSTED PER THE SPECIAL PROVISIONS.

PARTIAL LEAD WATER SERVICE REPLACEMENT PRIVATE SIDE (COPPER)





PARTIAL LEAD WATER SERVICE REPLACEMENT PUBLIC SIDE (COPPER)



Appendix 6 Lead Service Line Replacement Outreach Materials



Bold (and foreign languages) must remain as-is. Normal font can be modified.

This notice contains important information about your water service and may affect your rights. We encourage you to have this notice translated in full into a language you understand and before you make any decisions that may be required under this notice.

Diese Mitteilung beinhaltet wichtige Informationen über Ihre Wasserversorgung und könnte Ihre Rechte beeinflussen. Wir bitten Sie, dass Sie diese Mitteilung vollständig in eine Sprache übersetzen lassen, die Sie verstehen, bevor Sie eventuelle Entscheidungen treffen, welche im Zusammenhang mit dieser Benachrichtigung erforderlich sind.

Ang abisong ito ay naglalaman ng mahalagang impormasyon tungkol sa iyong serbisyo sa tubig at maaaring makaapekto sa iyong mga karapatan. Hinihikayat namin kayo na isalin nang buo ang abisong ito sa wikang naiintindihan ninyo at bago kayo gumawa ng anumang mga desisyon na maaaring kailanganin sa abisong ito.

આ સૂયનામાં તમારી પાણીની સેવા વિશે મહત્વપૂર્ણ માહિતી શામેલ છે અને તમારા અધિકારોને અસર કરી શકે છે. અમે તમને પ્રોત્સાહિત કરીએ છીએ કે તમે આ સૂયના હેઠળ જરૂરી હોય તેવા કોઈપણ નિર્ણયો લો તે પહેલાં તમે આ સૂયનાને તમે સમજો છો તે ભાષામાં સંપૂર્ણ ભાષાંતર કરો.

Niniejsze zawiadomienie zawiera ważne informacje na temat Państwa przyłącza wodociągowego i może mieć wpływ na Państwa prawa. Przed podjęciem jakichkolwiek decyzji, które mogą być wymagane na mocy niniejszego zawiadomienia, zachęcamy Państwa do przetłumaczenia całości niniejszego zawiadomienia na język, który będzie dla Państwa zrozumiały.

لمحتوي هذا الإشعار على معلومات مهمة حول خدمة المياه لديك، وقد يؤثر على حقوقك. قبل اتخاذ أي قرارات قد تكون مطلوبة بموجب هذا الإشعار فإننا نشجعك على ترجمته بالكامل إلى لغة تفهمها.

∣س نوٹس میں آپ کی پانی کی سروسز سے متعلق اہم ترین معلومات موجود ہیں اور یہ آپ کے حقوق کو متاثر کر سکتا ہے۔ ہم آپ کو ترغیب دیں گے کہ آپ اس نوٹس کا مکمل طور پر اس زبان میں ترجمہ کروائیں جو آپ سمجھتے ہو∪ اور ممکن ہے کہ آپ کے کوئی فیصلہ لینے سے قبل اس نوٹس کے تحت یہ درکار بھی ہو۔

Este aviso contiene información importante sobre su servicio de agua y puede afectar sus derechos. Lo animamos a que traduzca este aviso a un idioma que comprenda antes de tomar cualquier decisión que pueda ser necesaria en virtud del mismo.

이 통지서에는 귀하의 권리에 영향을 미칠 수 있는 수도 서비스에 관한 중요한 정보가 제시되어 있습니다. 이 통지서에서 요구하는 결정을 내리기 전에 이 통지서를 귀하가 이해할 수 있는 언어로 번역하시기 바랍니다.

本通知包含有关您的供水服务的重要信息,可能会影响到您的权利。在您做出本通知所要求的任何决定之前,我们鼓励您将本通知完整地翻译成您可理解的语言。

IMPORTANT INFORMATION ABOUT LEAD IN YOUR DRINKING WATER

The Community Water System (CWS) has determined that your property is likely serviced by a lead water pipe. Lead can cause serious health problems, especially for pregnant women and children 6 years and younger. Please read this notice closely to see what you can do to reduce lead in your drinking water.

The CWS provides water that protects our residents from lead leaching into our water system. The CWS has not had a recent violation for lead levels. However, proper maintenance of the system to prevent the leaching of lead costs time, energy, and money. There is also the potential that something might go wrong and people with lead service lines would be exposed to lead in their drinking water.

Health Effects of Lead

It can cause damage to the brain and kidneys, and can interfere with the production of red blood cells that carry oxygen to all parts of your body. The greatest risk of lead exposure is to infants, young children, and pregnant women. Scientists have linked the effects of lead on the brain with lowered IQ in children. Adults with kidney problems and high blood pressure can be affected by low levels of lead more than healthy adults. Lead is stored in the bones and can be released later in life. During pregnancy, the child receives lead from the mother's bones, which may affect brain development.

Sources of Lead

The source of water from Lake Michigan does not contain lead. When water is in contact with service lines or plumbing that contains lead for several hours, the lead may enter drinking water. Homes built before the 1960s in our community are more likely to have lead service lines and lead in solder and plumbing fixtures.

Don't forget, most lead exposure is still from small children ingesting lead paint, dust, and soil. In addition, lead can be found in certain types of pottery, pewter, brass fixtures, food, and cosmetics. Other sources include exposure in the work place and exposure from certain hobbies (lead can be carried on clothing or shoes). Lead is found in some toys, some playground equipment, and some children's metal jewelry. Wash your children's hands and toys often as they can come into contact with dirt and dust containing lead.

Steps That You Can Take to Reduce Your Exposure to Lead in Your Drinking Water

- 1. Run your water to flush out lead.
 - a. If the plumbing in your home is accessible; you may be able to inspect your own plumbing to

- determine whether you have a lead service line. Otherwise, you will most likely have to hire a plumber, or allow the Village to inspect your water line.
- b. If you do not have a lead service line, running the water for 1 2 minutes at the kitchen tap should clear the lead from your household plumbing to the kitchen tap. Once you have done this, fill a container with water and store it in the refrigerator for drinking, cooking, and preparing baby formula throughout the day.
- c. If you do have a lead service line, flushing times can vary based on the length of your lead service line and the plumbing configuration in your home. The length of lead service lines varies considerably.
- d. The following flushing guidelines are recommended by the American Water Works Association after a lead service line is replaced:
 - i. Find all the faucets that will drain, including the basement and all floors in your house.
 - ii. Remove aerators and screens whenever possible, including the shower heads, from all faucets you plan to flush.
 - iii. Include the laundry tubs, hose-bibs, bathtubs, and showers as flushing points.
 - iv. After all the aerators are off, open the faucets in the basement or lowest floor in the house. Leave all faucets running at highest rate possible, using cold water.
 - v. After the faucets are all open in lowest floor, open the faucets on next highest floor of the house. Continue until faucets are open on all floors.
 - vi. After all faucets are opened, leave the water running for at least 30 minutes.
 - vii. After 30 minutes, turn off the first faucet you opened and continue to turn off other faucets in the same order you turned them on.
 - viii. Clean aerators/screens at each faucet. You may need to replace screens/aerators if too old or worn
- 2. Use cold water for drinking, cooking, and preparing baby formula.
 - a. Do not cook with or drink water from the hot water tap; lead dissolves more easily into hot water.
 - b. Do not use water from the hot water tap to make baby formula.
- 3. Look for alternative sources or treatment of water.
 - a. You may want to consider purchasing bottled water; or
 - b. Purchase a water filter that is certified to remove "total lead". The filter should be NSF 53 and NSF
- 4. Clean and remove any debris from faucet aerators on a regular basis.
- 5. Do not boil water to remove lead. Boiling water will not reduce lead.
- 6. Purchase lead free faucets and plumbing components.
- 7. Remove the entire lead service line.
 - a. As part of the separate Lead Service Line Replacement program, should you agree to participate, the Village will replace your lead service line from the water main to the meter inside your home.
- 8. Test your water for lead.
 - a. Call us at: 815-412-2015 to find out how to get your water tested for lead. While we do not do the testing, we can provide a list of laboratories certified to do the testing. Laboratories will send you the bottles for sample collection. Please note that we are not affiliated with the laboratories, and they will charge you a fee.
 - If test results indicate a lead level above 15 ug/L, bottled water should be used by pregnant women, breast-feeding women, young children, and formula-fed infants.
 - b. Approximately one month after service line replacement, testing is recommended. The sample should be a first-draw sample after water has not been used for at least 6 hours. The sample must be collected from a tap used frequently inside the home, preferably from the kitchen.
 - c. As a precaution, until the sample is collected and analyzed, the customer is recommended to do a miniflush of premise plumbing by running tap water each morning or when the water sits in the pipe for at least 6 hours. Flush for 5 minutes to displace water that has been sitting in the pipes inside the house and in the service line. This could include taking a shower, running the dishwasher, flushing a toilet, collecting water for plants/garden, or running the faucet. The customer should do this before using any

water for drinking, cooking, infant formula, and so on. Daily miniflushes should continue for six months or until lead sample results show the lead level is below the regulatory guideline. The customer should clean debris from aerators and screens once a month for six months. After six months, clean debris twice a year.

For More Information

Call us at () or visit our website at (). Fore more information on reducing lead exposure around your home/building and the health effects of lead, visit EPA's website at www.epa.gov/lead or contact your health care provider.

Thank you for reading this notice, and we hope to hear from you soon.

Salutation

Village of Kazel Crest

Dear Resident of Hazel Crest,

After applying for Federal and State government funds, the Village of Hazel Crest has been awarded money to replace the lead water pipes in town.

Please help the Village to remove all of these pipes by filling out the survey that can be accessed below. You have a better chance of getting your lead pipes replaced quickly if you complete the survey.

See the other side of this flyer for detailed instruction or scan the QR code below to begin the survey.

Sincerely,

Vernard L. Alsberry Jr., Mayor



SURVEY PROCESS





WWW.HAZELCRESTSURVEY.COM

Step 1



www.hazelcrestsurvey.com

or



Access the Survey Visit the Website

Scan the **OR Code**





Step 4 1 Step 5

Fill Out Survey

Scratch Your Pipe to **Reveal Bare Metal**

Take at Least 3 **Photos**

Upload Photos and Submit

Need help?



Do you need help with the survey? Give us a call! 815-464-2248

Village of Hazel Crest